NRA South West 179

# **Environmental Protection Report**

## LOCATIONS OF LICENSED ABSTRACTIONS AND HYDROMETRIC STATIONS

January 1992 FWP/92/002 Author: B Steele Technical Assistant, Freshwater



C V M Davies Environmental Protection Manager

#### LOCATIONS OF LICENSED ABSTRACTIONS AND HYDROMETRIC STATIONS

#### TECHNICAL REPORT FWP/92/002

The maps and index in this report bring together summary information from the Hydrometric and Water Resources Sections. They provide a visual presentation of the spatial distribution of the larger currently licensed water abstractions within defined catchments. Also shown are NRA monitoring sites for Flood Warning, Rainfall, Climate, Groundwater Status and Flow Gauging Sites. Information is current for the date displayed.

The inclusion of reference numbers enables data to be accessed easily for further details as required, either internally or externally.

When used in conjunction with the Water Quality Maps and Index, (report FWP/92/001) they provide a compatible display of 'activities' (within catchments). It has been necessary to display the information in two separate reports for clarity.

Most abstractors of natural (non-mains) water supplies are required to hold a Licence under the Water Resources Act 1991. There are however some significant exceptions to this principle, the main ones are listed below:-

- \* Abstractions from groundwater for own private domestic use where guantity is less than 20 cubic metres per day.
- \* Abstractions from inland waters (surface water) on abstractors own property for either agricultural and/or own private domestic use, provided that the <u>aggregate</u> quantity for those uses is less than twenty cubic metres per day.
- \* Abstractions from groundwater in certain areas of the Region (ie parts of North and Mid Devon and South Hams) irrespective of volume or use, as allowed for in the Devon Rivers Authority (Exceptions from Control) Order 1970, see attached map.

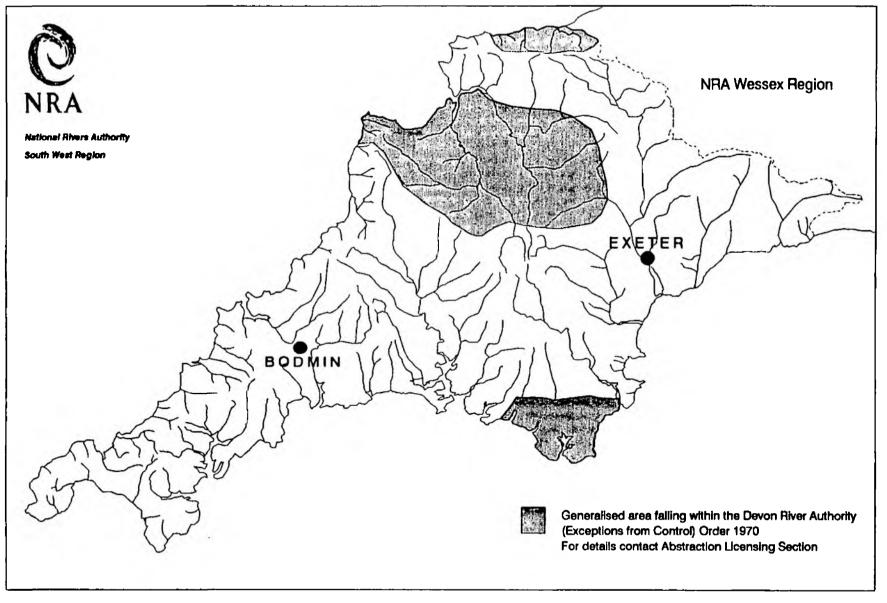
There are numerous legal unlicensed abstractions throughout the region. The locations of many of these are not known to the NRA and there has been no obligation on these abstractors to notify the NRA. If these abstractions are used for drinking water, then the locations will be registered by the Environmental Health Officers of Local Authorities, as part of their responsibilities under EC Directive on the quality of water intended for human consumption (80/778/EEC). This information will be available to NRA.

For the sake of consistency and clarity, only licensed abstractions where the aggregate total of all uses is greater than twenty cubic metres per day have been plotted on the maps and quoted in the lists. There are many licences below this value, but displaying them on this scale of map proved impossible for several catchments. In the abstraction lists, the locations of the water sources are shown by National Grid References. Two entries joined by a '-' means abstraction between the two points. Location text describes approximate site of water use and the Additional Details provide an indication of broad categories of licensed abstraction uses.

It should be noted that the 'maps' in these reports are not designed to be accurate Ordnance Survey Maps. They are diagrammatic representations of catchments designed to fit A4 format with grid numbers and an approximate scale provided as an aid to location. There may be apparent discrepancies between the two forms of presentation. Accurate grid references are provided by the lists.



### National Rivers Authority South West Region



LOCATIONS OF LICENSED ABSTRACTIONS AND HYDROMETRIC STATIONS 1991

TECHNICAL REPORT NO. FWP/92/002

.

LIST OF CATCHMENTS

CATCHMENT NUMBER	CATCHMENT (SUB-CATCHMENT)
1A	Lim
2в	Axe (Coly & Umborne)
2C	Axe (upper Axe)
2D	Axe (Yarty)
ЗА	Sid
4B	Otter (river catchment)
5a	Exe (estuary, Kenn, Alphin)
5B	Exe (Clyst)
5C	Exe (Culm)
5D	Exe (Exe & Dart)
5E & 5F	Exe (Batherm & Lowman)
5G & 5H	Exe (upper Exe and Barle)
5J & 5K	Exe (Creedy)
6A & 6B	Teign (Lemon)
6Ç	Teign
6D	Teign (Bovey)
6A	Torbay Streams
7A	Dart (Harbourne)
7в	Dart (lower Dart)
7в	Dart (upper Dart)
8A	Gara (incl. Kingsbridge estuary streams)
8a & 8b	Avon
9a & 9b	Erme
10A & 10B	Yealm
11A & 11B	Plym (including Meavy)
12B	Tamar (upper estuary)
12C & 12D	Tavy
12F & 12G	Tamar (Lyd, Thrushel & Wolf)
12н	Carey
12J, 12K & 12L	Tamar (upper Tamar, Claw & Deer)

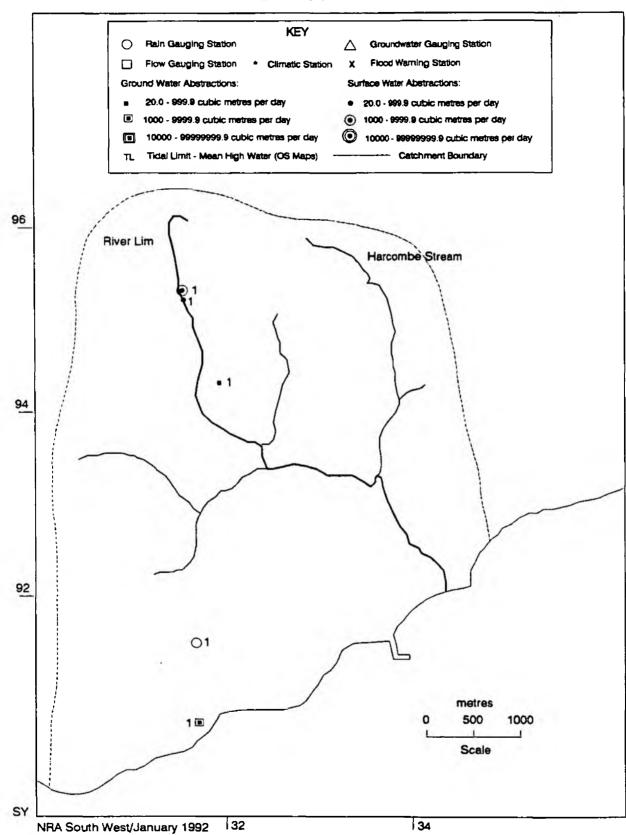
CATCHMENT CATCHMENT (SUB-CATCHMENT) NUMBER 12M & 12N Tamar (Ottery and Kensey) 12E & 12P Tamar (Inny) 12A, 12Q & 12R Lynher 13A Seaton 14A, 14B & 14C Looe 15A Fowey (estuary) 15B Fowey 16A, 17A & 18A Par, Crinnis & St Austell 18A South Cornwall (Caerhayes) 19A & 19B Fal (estuary) 19C Fal 19D Tresillian Kenwyn & Allen 19D 19E Carnon and Kennal 19A Helford & Fal Estuary 19A Lizard 20A Cober Land's End (1) 21A & 22A Land's End (2) 22A & 22B Hayle 23A Red & Portreath 23A Perranporth 24A Gannel 25A Menalhyl 25A Camel (estuary) 25B & 25C Camel (including De Lank) 25D Camel (Allen) 26A North Cornwall Streams 26A Valency Crackington Streams 26A Strat & Neet 27A 28A Hartland 29A Torridge (estuary and Yeo) Torridge (Mere and Mid-Torridge) 29B 29C Torridge (Waldon and upper Torridge) 29C Torridge (Lew)

CATCHMENT	CATCHMENT (SUB-CATCHMENT)				
NUMBER					
29D	Torridge (Okement)	÷.		• •	
30A	Taw (estuary)				
30B	Taw (mid-Taw)		-	1.4	-
30C & 30D	Taw (including Yeo [Lapford])				
30E	Taw (Little Dart)				
30F & 30G	Taw (Mole)				
30н	Taw (Yeo [Barnstaple])				
31A	North Devon Streams				
32A	Lyn				
(†)					

÷

. ×

1

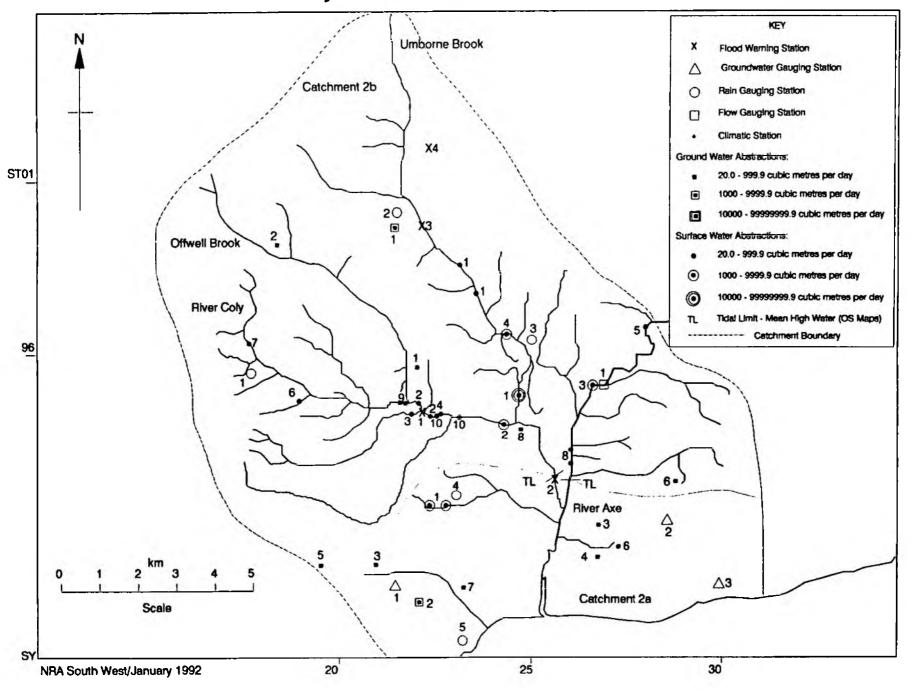


## Lim Catchment 1A

LIM	CATCHMENT 1	A			
NO	REFERENCE	NGR	LOCATION	ADDITIONAL	DETAILS
RAIN 1	N GAUGING ST. RF351986	ATIONS SY31509130	Pinhay		
(20.	.0 - 999.9 c	BSTRACTION SI ubic metres p SY31409480		Piscicultur	e (Fish Rearing)
CIIDE		BSTRACTION SI	Uplyme		
		9 cubic metre	es per day) Amhurst Farm,	Piscicultur	e (Fish Ponds)
		STRACTION SID ubic metres p	res		
1			Yawl House Uplyme Lyme Regis	Private: Wa	ter Bottling
	0.0 - 9999.	STRACTION SIT 9 cubic metre SY31209040		South West	Water PLC
-					

.

### Coly & Umborne Catchment 2A & 2B

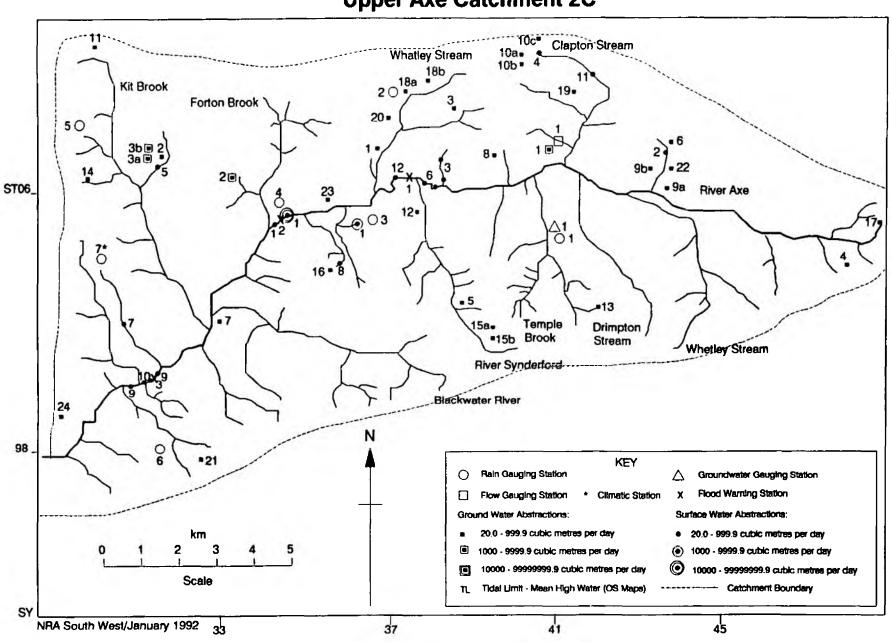


	COLY	& UMBORNE	CATCHMENT 2A	& 2B	
_	NO	REFERENCE	NGR	LOCATION	ADDITIONAL DETAILS
	RAIN	N GAUGING ST.	ATIONS		
	1	RF353195	SY17609590	Farway, Tedbridge	
	2	RF353419	ST21400040	Wilmington, Pumpin	ng Station
	3	RF353471	SY24809660	Seaton Junction	5
	4	RF353510	SY23609220	Holyford	
	5	RF353608	SY23108940	Windybridge, Beer	
	-				
	FLOW	I GAUGING ST	ATIONS (SURF	ACE)	
	1	SY29F052	•	•	e Flood Warning Station
	*	01251052	5120203330	whitefold, kivel Ax	e ribbu warning beacton
	GROI	INDWATER CALL	GING STATIONS		
	1	SY29G016	SY21159043		
	2	SY29G050		Rousdon No 1B	
	3		SY30509142	Whitlands	
	3	SY39G052	5130309142	Whitlands	
	<b>ET 00</b>				
	-	D WARNING S		Dependence	
	1	174	SY21709480	Bonehayne	
	2	175	SY25309260	Colyford	
	3	176	SY21700010	Wilmington	
	4	167	ST23400230	Goren	Rain Gauge
	_		_		
			BSTRACTION SI		
_			ubic metres p		
_	1	00/0592		Platts Farm	Spray Irrigation (Summer)
			SY23309790	Shute, Axminster	
	2	00/0631	SY21609490-	Bonehayne Farm,	Spray Irrigation (Summer)
			SY22309450		
	3	00/0632	SY21509470	Bonehayne Farm,	Spray Irrigation (Summer)
				Colyton	
	4	00/0633	SY22609430	Bonehayne Farm,	Spray Irrigation (Summer)
				Colyton	
	5	00/0654	SY27809730	J R <sup>T</sup> Pratt & Son,	Industrial Processing:Quarrying
				Kilmington	
_	6	00/0722	SY18609500	Goldacre, Farway	Spray Irrigation (Winter)
_	-			Colyton	
	7	00/0762	SY17609650	Netherton Estate,	Private: Amenity
	•			Farway	Ornamental Leat
	8	00/0822	SY25909320-	Bindon Manor	Spray Irrigation (Summer)
	~	VV/ VULL	SY26109340	Estate, Axmouth	opeal resolution (bummer)
	9	00/0601			Spray Irrigation (Summer)
		00/0001	SY21409520-	Colyton	optay itigacion (bummer)
_	10	00/0611			Enrow Trrigotion (Common)
	TO	00/0011	SY23109440	Cadhayne Farm, Colyton	Spray Irrigation (Summer)
			9149109440	COTACOU	
	CTID -		BSTRACTION SI	THE C	
			9 cubic metre		Couth Mach Maker 510
	1	00/0678		Holyford Intake	South West Water PLC
		~~ ~~ ~	SY23409220	Ponds	
	2	00/0684	SY24009430	Hamlyns Mill,	Industrial Processing:
				Colyton	Water Power
	3	00/0835		Whitford Bridge	South West Water PLC
_	4	00/0846	SY24609640	Lexhayne Mill	Pisciculture
				Shute	

NRA South West/January 1992

COL	¥ & UMBORNE	CATCHMENT 2A	& 2B (cont)	12						
NO	REFERENCE	NGR	LOCATION	ADDITIONAL DETAILS						
	SURFACE WATER ABSTRACTION SITES (10000.0 - 99999999.9 cubic metres per day)									
1	00/0847	SY24909320		Private: Power Generation						
		BSTRACTION SI								
(20		cubic metres p								
1	00/0060	SY22109490	Lawdeshayne, Colyton	Agriculture						
2	00/0218	SY18009940		Private: Recreation/Hotels/						
			Honiton Golf Club	Domestic/Schools/Sports						
				Agriculture						
-				Spray Irrigation (Summer)						
3	00/0227	SY21909160	Ashdown Caravan	Agriculture						
				Private: Holiday Camp/						
_			Colyton	Domestic						
4	00/0437		Bindon Manor	Agriculture						
_			Estate, Axmouth							
5	00/0482	SY18209000	Edge Farm	Agriculture						
			Branscombe	Private: Domestic						
				Agriculture Water Power						
6	00/0509	SY28909240	Lower Farm and 6							
				Private: Domestic						
			Axminster							
7	00/0677	SY23009080	Couchill Springs,	South West Water PLC						
			Beer							
8	00/0748	SY24309390	Factory,	Industrial Cooling (Engineering						
			Sidmouth Road,	Industrial Processing						
			Colyton	(Works & Welfare)						
			-	1.14						
	GROUND WATER ABSTRACTION SITES									
		.9 cubic metro								
1	00/0660	cm21200020	Wilmington Coring	South Most Water DIC						

1	00/0669	ST21300030 ST21200030	Wilmington	SpringsSouth	West	Water	PLC
2	00/0679	SY22108980	Bovey Lane Boreholes	South	West	Water	PLC



## **Upper Axe Catchment 2C**

•

### UPPER AXE CATCHMENT 2C

\_\_\_\_\_

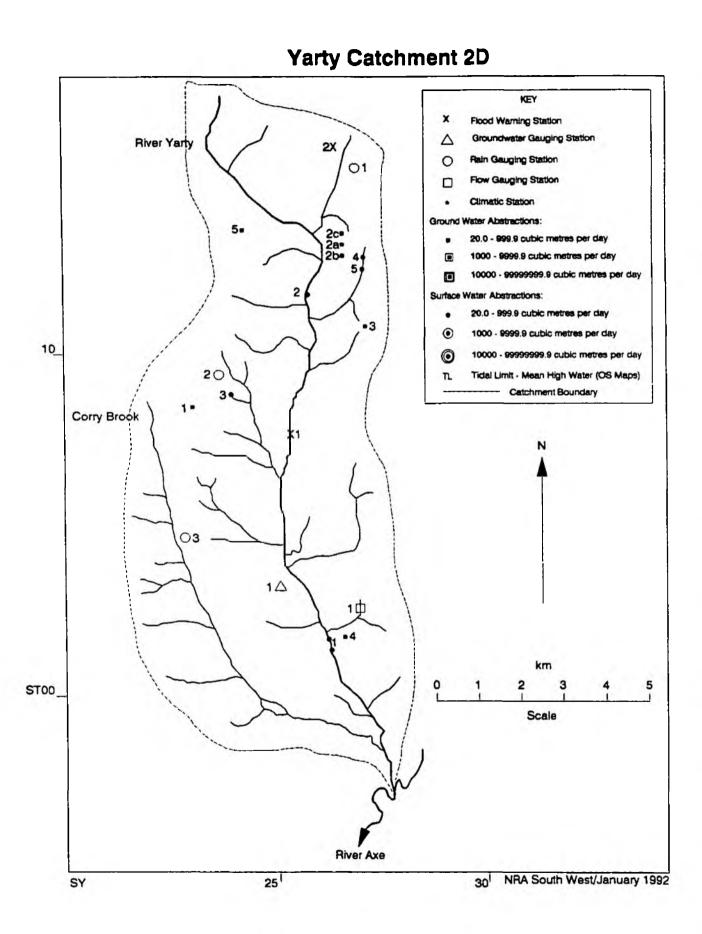
	UPPE	ER AXE CATCHN	MENT 2C		
	NO	REFERENCE	NGR	LOCATION	ADDITIONAL DETAILS
	1 2 3 4 5 6	RF352343 RF352519	ST41500480 ST37100840 ST35900510 ST33900460 ST29100730	Chard Junction Wambrook Lyme Rd, Axminster	
	FLOW 1	GAUGING STA	ATIONS (SURFA ST40900720		
	GROU 1	INDWATER GAUC St40G002	GING STATIONS ST41450493		
	1 2 3	D WARNING ST 170 171 172 TACE WATER AB	SX37500600	Chard Junction Weycroft Bridge	
			bic metres p		Industrial Processing:Quarrying
	2	00/0599	ST43800680	Furland Cottages, Crewkerne	Spray Irrigation (Summer)
	3	00/0670	ST38500620- ST38500590	Winsham, Chard	Spray Irrigation (Summer)
	4	00/0646	ST40900960	Combe Farm, West Crewkerne	Spray Irrigation (Summer)
	5	00/0651	ST30900550	Hook Mill, Chadstock	Industrial Processing & Cooling Food & Drink
-	6	00/0671		Broadenham Farm Winsham, Chard	Spray Irrigation (Summer)
	7	00/0717	ST29800180	Churchill, Chadstock	Private: Amenity Ornamental Ponds
	8 9	00/0757 00/0817	ST35600360 ST30900020- SY30409990	Forde Abbey,Chard Weycroft Mill, Chard Road, Axminster	Spray Irrigation (Winter) Spray Irrigation (Summer)
	10	00/0818	ST30800000- SY30609980	Weycroft Mill, Chard Road, Axminster	Spray Irrigation (Summer)
9	11	00/0820	ST42100910	Highlands Dairy Farm, Hewish Crewkerne	Spray Irrigation (Summer)
	12	00/0624	ST36600570	Forde Abbey, Chard	Spray Irrigation (Summer & Winter)
			STRACTION SI cubic metre ST35900490		Spray Irrigation (Summer & Winter)

NRA South West/January 1992

UPPER AXE CATCHMENT 2C (cont)							
NO F	REFERENCE	NGR	LOCATION	ADDITIONAL DETAILS			
(1000		ST34200470	metres per day) St Ivel Ltd, Chard Junction	Industrial Processing: Food & Drink/Miscellaneous Industrial Cooling: Food & Drink			
		STRACTION SI					
		ubic metres					
1 (	00/0052	ST36300660	Leigh House Farm, Winsham	Agriculture			
2 (	00/0270	ST31000550	Chilcotts Newhous Ivygreen and Stockstyle Farms,	e Agriculture Private: Domestic			
3 (	00/0318	ST38700790	Chardstock Midnell, Hill Barn, and	Agriculture			
			Greencombe Farms, West Crewkerne				
4 (	00/0402	ST48200390	Chapel Marsh Farm, Beaminster	Agriculture			
5 (	00/0537	ST38600230		Agriculture			
			Thorncombe and	Private: Domestic			
<i>e</i> (	00 /0600	GT 4 3 0 0 0 7 3 0	Hawkchurch	1 i i +			
6 (	00/0600	ST43900720	Henley Manor Farm and Cottages	Agriculture Private: Domestic			
7 (	00/0605	ST32400160	Woodbrook Farm	Agriculture			
			and Cottages, Hawkchurch	Private: Domestic			
8:	00/0617	ST39900690	Wayford Manor and				
•		ST39900700	19 properties	Private: Domestic			
	00/0639	ST44100550	Manor Farm,	Agriculture			
	00/0639	ST43100630	Seaborough Combo Farm	Agriculture			
	00/0647 00/0647	ST40500970 ST40400960	Combe Farm, West Crewkerne	Industrial Processing:			
	••,••			Food & Drink			
10c (	00/0647	ST40900940					
11 (	00/0672	ST29200900	Weston Farm,	Agriculture			
	~~ ~~ ~		Combe St Nicholas				
12	00/0674	ST37200510	Forde Abbey Farm,				
			1 Forde Abbey Cot	, Private: Domestic			
13	00/0688	ST42400220	Burstock Grange				
			Courtwood Farm	Private: Domestic			
14	00/0708	ST29200530	Woonton Farm, Chardstock	Agriculture			
	00/0737	ST39700140		mAgriculture			
	00/0737	ST39800160					
16	00/0747	ST35300340	Forde Abbey House Forde Abbey, Chard	,Spray Irrigation (Summer)			
17	00/0750	ST49300500	Broadleaze Farm, Chedington	Agriculture			

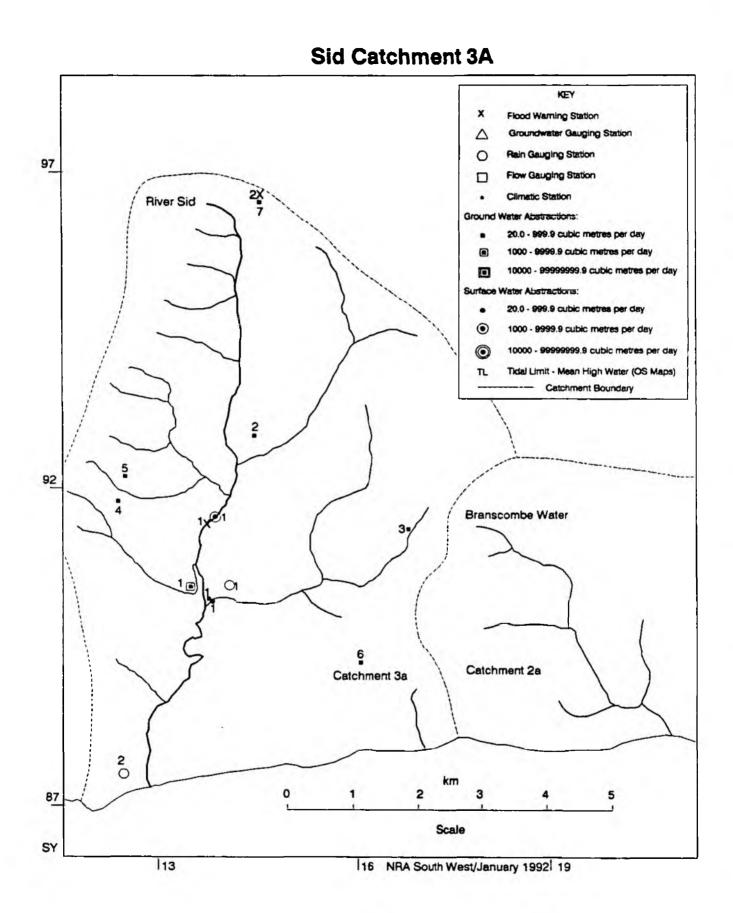
### UPPER AXE CATCHMENT 2C (cont)

-	NO	REFERENCE	NGR	LOCATION	ADDITIONAL DETAILS
	GROI	IND WATER ABS	TRACTION SI	res	
			bic metres		
		00/0815		Cricket St Thomas	Agriculture
		00/0815	ST37600900	23 Dwellings, Garage and Inn	Industrial Processing:Garage Private: Domestic/Animals/ Recreation
	19	00/0819	ST41600890	Highlands Dairy Farm, Hewish	Spray Irrigation (Summer)
	20	00/0832	ST36900790	Manor Farm Milk	Industrial Processing:
		,	ST36900780	Bottling Plant,	Milk Bottling Plant
			ST36900770	Cricket St Thomas	2
	21	00/0834	SY32609700	Furzeleigh Down Farm, Axminster	Private: Water Bottling
	22	00/0837	ST43800600	Manor Farm, Seaborough	Agriculture
	23	00/0841	ST35300540	Marshwood Farm, Whitegate, Chard	Agriculture
	24	00/0505	SY28309830	Hunthay Farm and Dwellings	Agriculture Private: Domestic
	CROI			res	
			STRACTION SID cubic metre		
	1	00/0520	ST40900710	Wayford Spring	Wessex Water PLC
	2		ST33200620	Tatworth Supply	Wessex Water PLC
	3a	00/0676	ST30700540	Hook Springs,	South West Water PLC
-	Ja	00/00/0	9190100340	Chadstock	bouch most nutting
	3Ь	00/0676	ST30900560	Cotley Springs, Chadstock	



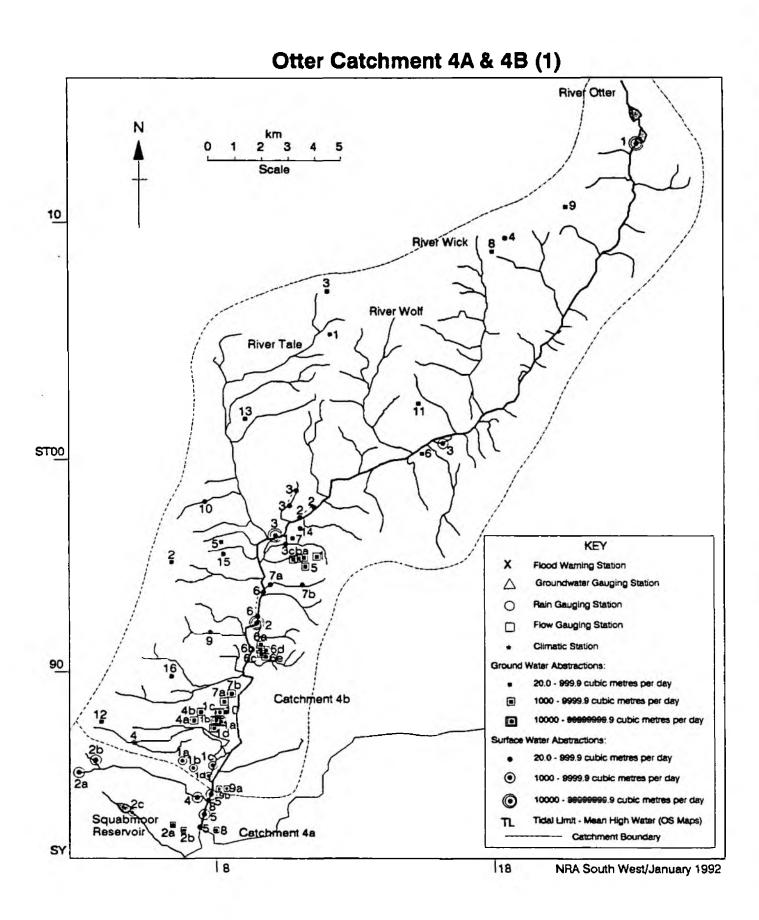


YAR'	TY CATCHMENT	2D		
NO	REFERENCE	NGR	LOCATION	ADDITIONAL DETAILS
	N GAUGING STA		Duckland Ch. Mars	
1	RF352746 RF352856	ST27201330		
2 3	Kr 332030	ST23700378	Welton, Yarcombe	
3	RF353000	3123/003/6	Millhayes	
	W GAUGING STA			
1	ST20F028	ST27500250	Rock	
	UNDWATER GAUG			
1	ST20G004	ST25640270	Lower East Horner	
	OD WARNING ST			
1	177	ST25500690		
2	178	ST26201470	Blindmore	
	FACE WATER AN			
	.0 - 999.9 cu			
1	00/0596		Yarty Farm,	Spray Irrigation (Summer)
		ST26400170	Membury,	
2	00/0773	ST25901060	Axminster	Agriculture
4	00/0//3	5125901000	Knapp Copse, Whitestaunton,	Agriculture
			Chard	
3	00/0829	ST24400760		Pisciculture
	,		Farm, Yarcombe	
4	00/0844	ST28401270	Belcombe Farm,	Private:Amenity Pond
1			Coombe St Nicholas	
5	00/0845	ST28301250		Private:Amenity Pond
			Combe St Nicholas,	
			Chard	
	UND WATER ABS			
	.0 - 999.9 ci			
1	00/0145	ST23400730	Broadley Farm,	Agriculture
2-	00/0357	Cm26001200	Yarcombe	Private: Domestic
2a 2b	00/0357 00/0357	ST26801200 ST26801160	Crickleaze Farm, Combe St Nicholas	Agriculture
2Ъ 2с	00/0357	ST26801180	Compe St Nicholas	
3	00/0585	ST28001230	Manor Farm and	Agriculture
J		2120001020	7 properties	Private:Domestic
4	00/0595	ST26900320	Yarty Farm,	Agriculture
	,		Membury,	
			Axminster	
5	00/0843	ST24601280	Higher Whatley	Private: Water Bottling
		ST24601290	Farm, Otterford	



•

SID CATCHMENT 3A NO REFERENCE NGR LOCATION ADDITIONAL DETAILS RAIN GAUGING STATIONS RF353781 SY13709040 Sidford Pumping Station 1 2 RF353863 SY12408730 Sidmouth FLOOD WARNING STATIONS 1 166 SY13909160 Sidbury 2 165 SY14609650 Gittisham Rain Gauge SURFACE WATER ABSTRACTION SITES (20.0 - 999.9 cubic metres per day) Victoria Laundry Ltd Industrial Processing 01/0469 SY13609010 1 Church Street, Laundry Sidford SURFACE WATER ABSTRACTION SITES (1000.0 - 9999.9 cubic metres per day) 01/0429 SY14009170 Sidbury Mills, Private: Amenity Leat 1 Sidbury GROUND WATER ABSTRACTION SITES (20.0 - 999.9 cubic metres per day)01/0183 SY13609000 Victoria Laundry Ltd Industrial Processing 1 Church Street, Laundry Sidford 2 01/0243 SY14709290 Sand Farm House, Agriculture Roncombe 3 01/0305 SY16909110 Chelson Farm, Agriculture Salcombe Regis, Sidmouth 01/0326 SY12309180 Filcombe, Castle Agriculture Hill, Ebdon Farms Private: Domestic and Lavenders, Sidmouth 5 01/0328 SY12509230 Manor Farm and Agriculture Goosemoor Farm **Private:** Domestic 6 01/0517 SY15608970 Knowle Park Agriculture Sidmouth Private: Domestic 7 01/0534 SY14309620 Putts Corner Private: Holiday/Recreation/ Caravan site, (Summer) Gittisham and Sidbury GROUND WATER ABSTRACTION SITES (1000.0 - 9999.9 cubic metres per day) SY13609030 3 Boreholes, 01/0418 South West Water PLC Sidford



OTTER CATCHMENT 4A & 4B (1)

\_\_\_

	NO	REFERENCE	NGR	LOCATION	ADDITIONAL DETAILS
	SURE	ACE WATER	ABSTRACTION S	TTES	
			cubic metres		
	1	01/0335	SY10109610		Spray Irrigation (Summer)
	_	,		Ottery St Mary	Agriculture
	2	01/0391	SY10509740-	Woodford Barton,	Spray Irrigation (Summer)
-			SY10009680		
				Ottery St Mary	
	3	01/0392	SY09809700-	Gosford Pines,	Spray Irrigation (Summer)
			SY10209750	Gosford,	• • •
				Ottery St Mary	
	4	01/0433	SY0520 <b>86</b> 80	Selwoods Leat,	Private: Amenity Fountains
				Bicton	-
	5	01/0487	SY07108300	South Farm,	Spray Irrigation (Summer)
	-			Otterton	
	6	01/0515		Higher Cotley	Spray Irrigation (Summer)
-			SY09109310	Farm, Tipton	
-	<b>N</b> .	A1 (AF 33	av.1 0 0 0 0 4 0 0	Vale, Ottery St Ma	
	7a	01/0522	SY10809420		Spray Irrigation (Summer)
	7Ь	01/0522	SY09609420	Ottery St Mary	Community (Community)
	8	01/0528	SY07608400	Otterton Barton	Spray Irrigation (Summer)
	9	01/0533	SY07309190	Halls Farm,	Spray Irrigation (Summer)
	9	01/0333	310/309190	Ottery St Mary	spray itrigacion (summer)
	10	01/0536	SY07409730	Escot Estate,	Pisciculture
	10	01/0330	010/403/30	Talaton	TIBCICUICUIE
				101010	
-	SURF	ACE WATER	ABSTRACTION SE	ITES	
-	(100	0.0 - 9999	.9 cubic metre	es per day)	
	la	01/0389	SY06908 <b>6</b> 10		al Spray Irrigation (Summer)
	1b	01/0389	SY07108610	College and Colate	on
	lc	01/0389	SY07708550	Raleigh	
	ĺď	01/0389	SY07708540-		
	-		SY07908570		
	2a	01/0422	SY03708570		South West Water PLC
	2Ь	01/0422	SY03908590	Yettington Intake	
	2c	01/0422	SY03908390	Squabmoor Reservo:	
-	3	01/0464	ST15600110	Tracey Mill,	Pisciculture
	4	01/0494	SY07308410	Tracey, Honiton	South West Water PLC
	4	01/0494	510/300410	Budleigh Brook Intake	South west water PLC
	5	01/0516	SV07509430	Pullhayes Farm,	Enrow Trrigotion (Cummor)
	5	01/0510	SY07108300	Budleigh Road	Spray Irrigation (Summer)
			510/100500	budieign koau	
	SURF	ACE WATER	ABSTRACTION SI	TES	
				metres per day)	
	1	01/0002	ST22601300	Otterhead	Wessex Water PLC
		,		(Royston Water)	
	2	01/0440	SY09109260		Industrial Processing: Water
	10. F	,		Sidmouth	Power
	3	01/0484	SY09509610	The Mill Stream,	Private: Amenity Leat
				Ottery St Mary	•

NRA South West/January 1992

OTTER CATCHMENT 4A & 4B (1)(cont) ADDITIONAL DETAILS NO REFERENCE NGR LOCATION GROUND WATER ABSTRACTION SITES (20.0 - 999.9 cubic metres per day)1 01/0041 ST11000550 Agriculture Lane End Farm, Broadhembury, Honiton 2 01/0063 SY06209490 Rockbeare Hill Industrial Processing: Quarrying Quarry, Rockbeare 3 01/0104 ST11200690 Droughtwell Farm, Agriculture Sheldon, Honiton 4 Chapelhayes Farm, Agriculture 01/0229 ST18600950 Upottery, Honiton 5 01/0308 SY07509590 Cadhay House, Agriculture Cadhay Barton and Private: Domestic 1 & 2 Cadhay Bungalows, Ottery St Mary 6 01/0311 ST14800010 Roebuck Farm and Agriculture East Devon Dairies, Industrial Processing: Honiton Food & Drink 7 01/0334 SY10109620 Woodcote Farm, Agriculture Ottery St Mary Spray Irrigation (Summer) 8 01/0344 ST18400920 Riggles Farm and Agriculture Caravan site, Private: Holiday/Recreation Upottery 9 ST20400970 01/367 Moonhayes Farm Agriculture Upottery Agriculture Water Power 10 01/0373 SY08008910 Owls Hatch, Agriculture Warren House Private: Domestic and Ely Bungalow, Spray Irrigation (Summer) Newton Poppleford Agriculture 01/0417 ST15100240 11 St Cyres Spring South West Water PLC 12 01/0435 SY04108760 Bicton House and Agriculture 4 other propertiesPrivate: Domestic/Miscellaneous Spray Irrigation (Summer & Bicton Winter) 13 01/0443 ST09100200 Slade Barton, Agriculture Payhembury 14 01/0471 ST10209650 Otter Nurseries, Spray Irrigation (Summer) Ottery St Mary Taylor Catering 15 01/0530 SY07609510 Spray Irrigation (Summer) Foods, Exeter Road, Ottery St Mary 16 01/0537 SY06508950 Hillside, Newton Spray Irrigation (Summer) Poppleford

OTTER CATCHMENT 4A & 4B (1)(cont)

	OTTE	ER CATCHMENT	4A & 4B ()	1) (cont)		
	NO	REFERENCE	NGR	LOCATION	ADDITIONAL	DETAILS
	GROU	JND WATER ABS	STRACTION SI	TES		
		0.0 - 9999.9				
	1	01/0414	SY11409550		South West	Water PLC
				Borehole		
	2a	01/0425	SY06108320		South West	Water PLC
		01/0425	SY06408300			
	3a	01/0426	SY11009550		South West	Water PLC
	-			Borehole No1		
	3Ъ	01/0426	SY10909550		South West	Water PLC
				Borehole No2		
-	3c	01/0426	SY10809550		South West	Water PLC
	-			Borehole No3		
	4a	01/0478	SY07008770		South West	Water PLC
		,		Borehole No2		
	4Ъ	01/0478	SY07508790		South West	Water PLC
				Borehole No4		
_	5	01/0505	SY11009510	Greatwell	South West	Water PLC
	•		0122009920	Borehole No5		
	6a	01/0518	SY09109100	Harpford	South West	Water PLC
	04	01/0010	0109109100	Borehole No5	000000 0000	
	6Ъ	01/0518	SY09109080	Harpford	South West	Water PLC
		,		Borehole No6		
	6c	01/0518	SY09109060	Harpford	South West	Water PLC
	•••	• = / • • • = •	0.07.07.000	Borehole No7		
_	6d	01/0518	SY09309080	Harpford	South West	Water PLC
	• •	02,0020		Borehole No8		
	6e	01/0518	SY09309040	Harpford	South West	Water PLC
	••	01/0010	010000010	Borehole No9P		
	7a	01/0520	SY08508880	Dotton	South West	Water PLC
		01/0520	01000000	Borehole No4		
-	7Ъ	01/0520	SY08708910	Dotton	South West	Water PLC
_	10	01/0520	5100700510	Borehole No5	bouth west	Mater The
	8	01/0527	SY07808270	South Farm,	Inductrial	Processing: Food &
	U	01/0521	010/0002/0	Otterton	Drink	riocessing. rood a
				orreiton		gation (Summer)
	9a	01/0544	SY08308440	Otterton	South West	-
	<i>J</i> u	01/0344	5100500440	Borehole NolA	South West	Matel Ibc
	9b	01/0544	SY07808460	Otterton	South West	Water DIC
_	50	01/0344	310/000400	Borehole No4	South West	Hater FDC
				BOLEHOIE NO4		
	GROU	IND WATER ABS	TRACTION CT	TEC		
				metres per day)		
		01/0519	SY08308820	Dotton	South West	Water DIC
	la	01/0213	5100300020	Borehole Nol	south west	Walei FLC
	ነኈ	01/0510	SY08208820	Dotton	Couth Mach	Water DIC
_	1b	01/0519	5100200020	Borehole No2	South West	Wales FLC

Borehole No2

Borehole No3

Borehole No7

South West Water PLC

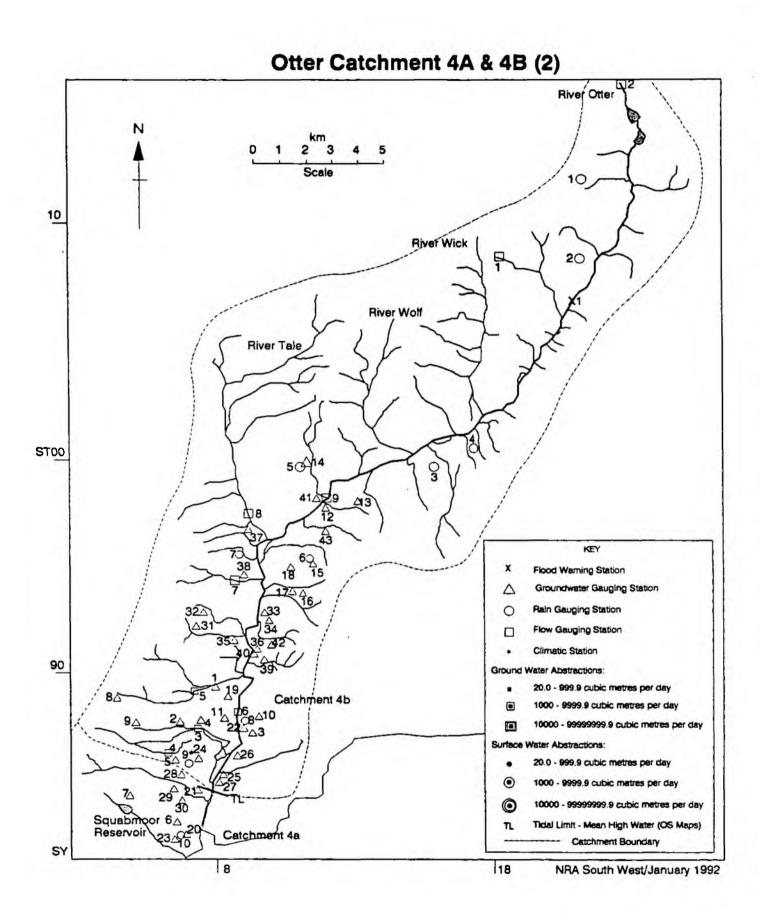
South West Water PLC

SY08408830 Dotton

1d 01/0519 SY07908800 Dotton

1c 01/0519

OTTI	ER CATCHMENT	4A & 4B	(1	) (cont)			
NO	REFERENCE	NGR		LOCATION	ADDITIONAL	DETAILS	
	UND WATER AB						
(10)	00.0 - 9999.9	9 cubic m	etre	s per day)			
1	01/0414	SY114095		Greatwell 4B	South West	Water PLC	
•				Borehole			
2a	01/0425	SY061083		Tidwell &	South West	Water PLC	
2b 3a	01/0425 01/0426	SY064083 SY110095		Kersbrook Springs Greatwell	Couth Mach	Mahar DI C	
24	01/0420	31110093		Borehole Nol	South West	Water PDC	
3Ъ	01/0426	SY109095		Greatwell	South West	Water PLC	
	•			Borehole No2			
3c	01/0426	SY108095		Greatwell	South West	Water PLC	
•				Borehole No3			
4a	01/0478	SY070087		Colaton Raleigh	South West	Water PLC	
4Ъ	01/0478	SY075087		Borehole No2 Colaton Raleigh	South West	Water DIC	
40	01/04/0	310/508/	-	Borehole No4	south west	Water PLC	
5	01/0505	SY110095		Greatwell	South West	Water PLC	
-				Borehole No5			
6 <b>a</b>	01/0518	SY091091		Harpford	South West	Water PLC	
				Borehole No5	_		
6b	01/0518	SY091090		Harpford	South West	Water PLC	
6c	01/0518	SY091090		Borehole No6	South West	Watas DIC	
00	01/0518	51091090		Harpford Borehole No7	south west	water PLC	
6d	01/0518	SY093090		Harpford	South West	Water PLC	
	- ,			Borehole No8			
6e	01/0518	SY093090		Harpford	South West	Water PLC	
_				Borehole No9P	- · · · ·		
7a	01/0520	SY085088		Dotton	South West	Water PLC	
7ь	01/0520	SY087089		Borehole No4 Dotton	South West	Water BIC	
10	01/0520	51007005		Borehole No5	South west	Water PLC	
8	01/0527	SY078082		South Farm,	Industrial	Processing: Food	£
-				Dtterton	Drink		
					Spray Irrig	gation (Summer)	
9a	01/0544	SY083084		Otterton	South West	Water PLC	
<b>0</b> 1	01 /0F / /			Borehole NolA			
9Ъ	01/0544	SY078084		Otterton	South West	Water PLC	
			:	Borehole No4			
GRO	UND WATER AB	STRACTION	SIT	ES			
				metres per day)			
la	01/0519	SY083088		Dotton	South West	Water PLC	
				Borehole Nol			
1Ь	01/0519	SY082088		Dotton	South West	Water PLC	
1 -	01 /0510	E17004000		Borehole No2	<b>A</b>	••••••••••••••	
1c	01/0519	5Y084088		Dotton Borehole No3	South West	water PLC	
1đ	01/0519	SY079088		Dotton	South West	Water PLC	
		22072000		Borehole No7	eouch weat	HULTI INC	



	OTT	ER CATCHMENT	4A & 4B (2	)		
	NO	REFERENCE	NGR	LOCATION	ADDITIONAL DETAILS	
	<b>ю</b> лтв	N GAUGING STA	TONE			
_	1	RF353907	ST21301250	Churchingford		
-	2	RF353965	ST20700890	Yew Tree, Upottery	Ϋ́	
	3	RF354167	ST15800000	Rosemount, Honiton		
	4	RF354170	ST17100040	C. Castle, Honiton	n	
	5	RF354295		Feniton Court		
	6	RF354492	SY11009550			
	7	RF354497		Kings School, Otto		
	8	RF354658	SY08308820	Dotton Pumping Sta		
	9*	RF354697	SY07108670	Bicton Agricultura	al Climate station	
				College, Bicton		
	10	RF354778	SY06408310	Kersbrook		
-						
-	FLOW	V GAUGING STA	ATIONS (SURF)	ACE)		
	1	ST10F041	ST18400940	Riggles Farm		
	2	ST21F003		Yaĺȟam Farm		
	3	SY08F051		Pophams Farm		
	4	SY08F052	SY05888669			
	5	SY08F053	SY06968925			
-	6	SY08F055	SY08708850		Telemetry Flood Warning Station	
_	ž	SY09F051	SY08819454		reremeery rived warming brachen	
	8	SY09F073	SY08809710			
	9	SY19F052	SY11509860	Fenny Bridges	Telemetry Flood Warning Station	
	7	JIJI VJZ	011100000	remit prindes	resempting recover attining station	
	CROT	JNDWATER GAU	TNC STATION	5		
				_		
	1	SY08G016	SY07718973	Burrow	lates Daloich	
	2	SY08G021	SY06528785		laton Raleign	
	3	SY08G026		Passaford Farm		
	4	SY08G030	SY07508794			
	_	SY08G031		Colaton Raleigh 22	A.	
	5	SY08G033	SY05118473			
	6	SY08G034	SY06078332	Tidwell Farm		
	7	SY08G038	SY04148434	Woodbury ED		
	8	SY08G062	SY04638897	Canterbury Green	_	
	9	SY08G065	SY05338782	Woodbury Common No	52	
	10	SY08G077	SY09338846	Northmostown No4		
	11	SY08G081	SY07878910	Warren House		
	12	SY19G049	SY11129744	Alfington No2		
	13	SY19G051	SY12219743	Alfington No4		
	14	SY19G052	SY10909937	Feniton Court		
	15	SY19G059	SY11029514	Greatwell No5A		
_	16	SY19G063	SY10689410	Greatwell No8		
	17	SY19G064	SY10239397	Greatwell No9		
	18	SY19G065	SY10799518	Two Acre		
-	19	SY08G122	SY08638930	Dotton No6		
	20	SY08G138	SY06388309	Kersbrook NolA		
	20					
	<b>~</b> 1	SY08G139	SY06408308	Kersbrook NolB		
	21	SY08G142	SY07358466	East Budleigh Nol		
	22	SY08G144	SY09028803	Houghton Farm No2		
	23	SY08G146	SY06098287	Tidwell Nol		
	24	SY08G149	SY07788605	Bicton Nol		
	25	SY08G150	SY08478598	Otterton No2		
	26	SY08G151	SY09418650	Otterton No3		
	27	SY08G152	SY07808466	Otterton No4		
	28	SY08G157	SY06618544	Bicton No3		
_	29	SY08G154	SY06238445	East Budleigh No4		
				-		
1		• • • • •				

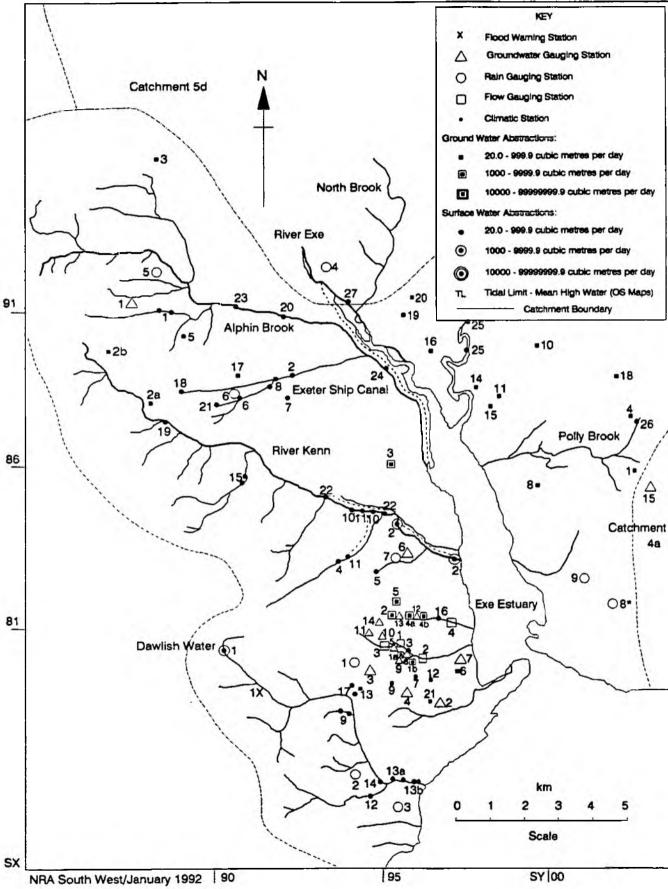
OTTER CATCHMENT 4A & 4B (2) (cont)

<b>NO</b> . 1	REFERENCE	NGR	LOCATION	ADDITIONAL	DETAILS			
GROU	GROUNDWATER GAUGING STATIONS							
30	SY08G155	SY06798379	East Budleigh No5					
31 3	SY09G021	SY06659234	Heathfields					
32	SY09G040	SY07179324	Longmeads					
33	SY09G054	SY09329357	Wiggaton No4					
34	SY09G088	SY09519259	Lancercombe					
35	SY09G095	SY08509146	Woodley Nol					
36 3	SY09G098	SY09129078	Harpford No1					
37	SY09G099	Sy08769659	Higher Pitt Cottag	ie in the second se				
38	SY09G100	SY08909475	Salston Cottages	•				
39	SY09G102	SY09329043	Harpford No9A					
40	SY09G173	SY09089080	Harpford No2					
41	SY19G001	SY11459803	Berry House					
42	SY19G044	SY10109200	Highercoombe					
43	SY19G048	SY11199660	Alfington No1					

FLOOD WARNING STATIONS

•





#### KENN AND ALPHIN CATCHMENT 5A

\_\_\_\_\_

	KENN	AND ALPHIN	CATCHMENT 54	4		
•	NO	REFERENCE	NGR	LOCATION	ADDITIONAL DETAILS	
	RAIN	GAUGING ST	TIONS			
	1	RF360763	SX94408000	Mamhead		
100	2	RF360863	SX94307680	Luscombe Castle		
-	3	RF360892	SX95307510			
		RF360155	SX92809170	County Hall, Exete	er	
	4 5	RF360247	SX89409180			
	5	RF360325	SX90808880		E Contraction of the second	
-	7	RF360523	SX95708360			
		RF360699 RF354864	SY02708190	High Barn, Kenton Capel Lane, Exmou	• h	
•		RF354863	3102700190	caper Dane, Exmou	Climate Station	
			CV01200270			
	3	RF354895	SY01308270	The Marles, Exmout	Ch	
-			ATIONS (SURFA			
140	1	SX98F052	573230909030	Duckaller Weir B		
	2	SX98F053 SX98F054	SX95968023	Duckaller Weir C		
	3	SX98F054	SX94998078			
	4	SX98F055	<b>SX96568139</b>	Staplake		
				_		
			SING STATIONS			
-	1	SX89G020	SX88549092	Brixington		
1.20	2	SX97G023	SX96797900	Shutterton		
	3 4	SX97G026	5X94837987	Hensford Cottage		
	4	SX97G027	SX95547938	Branscombe Lane		
	5	SX98G001	SX96797900 SX94837987 SX95547938 SX95798014 SX95798051 SX95818341 SX95808033	Duckaller Pond		
		SX98G058	SX95798051	Duckaller Observat	tion	
	6	SX98G040	SX95818341	Kenton Vicarage		
	7	SX98G041	SX96808033	Cofton Farm		
	0	37306040	5732/20074	Duckaller No1		
	9	SX98G047	SX95698017	Duckaller No1A		
	10	SX98G049	SX95098084	Duckaller No7		
1.1	11	SX98G050	SX94408095	Brickhouse Farm		
1.0		SX98G051		Duckaller No4		
		SX98G052				
	14	SX98G053	SX95218145	Westlake Farm B23		
	15	SY08G041	SY02878476	Squabmoor House		
	16	SX98G060		Cofton Cross		
	FLOC	D WARNING ST	TATIONS			
1.45	1	145		Ashcombe, Dawlish	Water Rain Gauge	
	-	115	0.010101020		hater hain budge	
	SURF	ACE WATER AF	STRACTION SI	TES		
			ubic metres p			
-	1	02/1657		West Town Farm,	Spray Irrigation (Summe	er)
	-	02/1057	SX89009040	Ide	opidy intigación (ounare	
	2	02/1685	SX92108900	Matford Barton,	Spray Irrigation (Summe	<b>n r</b> )
	2	02/1005	5892100900		spray riligación (summe	= [ ]
	2	02/1602	CV057000E0	Alphington Cofford Farm,	Coray Trrinsting (Com-	
	3	02/1692			Spray Irrigation (Summe	= L )
		00 /1 000	SX95708070	Starcross	0	\
	4	02/1693	SX94308340	Helwell Farm,	Spray Irrigation (Summe	20)
	_			Kenton		
	5	02/1694	SX94808280	Helwell Farm,	Spray Irrigation (Summe	er)
				Kenton		
-	6	02/1702	SX91208820	Peamore Farm,	Spray Irrigation (Summe	er)
				Alphington	-	
	7	02/1703	5X92208820	Peamore Farm,	Spray Irrigation (Summe	er)
1				Alphington		

KENN AND ALPHIN	CATCHMENT 5	A (cont)	
NO REFERENCE	NGR	LOCATION	ADDITIONAL DETAILS
SURFACE WATER A			
(20.0 - 999.9 c	ubic metres j	per day)	
8 02/1704	SX91708890-	Peamore Farm,	Spray Irrigation (Summer)
	SX91608870	Alphington	
9 02/1714	SX94007880-	Houndspool,	Spray Irrigation (Summer &
	SX94107880	Dawlish Water,	Winter)
		Dawlish	
10 02/1726	SX94608460-	Chiverstone Farm,	Spray Irrigation (Summer)
·	<b>SX95008450</b>	Kenton	
11 02/1727	SX94908460-	Chiverstone Farm.	Spray Irrigation (Summer)
•	SX94308340	Kenton	
12 02/1734	SX94607610	Aller Farm,	Spray Irrigation (Summer)
		Dawlish West and	
		Holcombe Farm	
<b>1</b> 3a 02/1788	SX95507670-	Manor Grounds,	Spray Irrigation (Summer)
	SX95607670	Dawlish	
13b 02/1788	SX96007660-		Spray Irrigation (Summer)
	5X96307660		optaj itilgadion (bananci)
14 02/1789	SX96307660	Dawlish Sewers	Industrial Processing
/ _ / _ / _ /	2		Sewer Flushing
15 02/2013	SX91108570-	Splatford Farm,	Spray Irrigation (Summer)
=	SX91108580	Kennford	optag filigation (bannet)
16 02/2029	SX96308130	Staplake, Kenton	Spray Irrigation (Summer)
17 02/2105	SX94407940-		Spray Irrigation (Winter)
2. 02/2200	SX94707940	Dawlish	optug ittigueion (wincer)
18 02/2117	SX89308830	Bowhay Farm,	Spray Irrigation (Winter)
20 02/211/		Shillingford Abbo	
19 02/2118	SX88908740	Yeo's Farm,	Spray Irrigation (Winter)
2) 02/2110	0700000140	Kennford	spray intrigación (winter)
20 02/2187	SX91909030		Industrial Processing
20 02/210/	5731303030	Alphington	Miscellaneous
21 02/2199	SX90408810	Newbarn Farm,	Spray Irrigation (Summer)
21 02/2199	5770400010	Shillingford St G	
22 02/2247	SY93408510_	The Powderham	Spray Irrigation (Summer)
22 02/2241	SX95308450	Estate, Kenton	spray irrigation (summer)
23 02/2252	SX90509070		rSpray Irrigation (Summer)
24 02/2299	SX95108870	Nature Reserve,	Private: Amenity Ponds
	5775100070	Old Sludge Beds,	rivate. Amenity ronds
		Countess Weir	
25 02/1710	SX97409030	Winslade Barton	Spray Irrigation (Summer)
25 02/1/10	SX97009040	Clyst St Mary	spray inigation (summer)
26 02/1716	SY02908900	Lyndhaye Farm	Spray Irrigation (Summer)
20 02/1/10	0102900900	Woodbury	spray intrigación (summer)
27 02/2352	SX93409060	St Loyes College	Spray Irrigation (Summer)
	5733403000	Exeter	Spray IIIIgacion (Summer)
		DVC PCT	
SURFACE WATER A	BOTRACTION C	TTEC	
(1000.0 - 9999)			
1  02/1921	SX90408060		South West Water PLC
I U2/1921	<b>JAJV40000</b> 0	Kenton	South Mest Water PLC
2 02/2248	CYOE2004E0		Corpy Trrinstian (Comman)
L VL/LL40	SX97408320	Kenton	Spray Irrigation (Summer)
	BA7/400320	Reliculi	

\_\_\_\_

	KENN	N AND ALPHIN	CATCHMENT 52	A (cont)	
	NO	REFERENCE	NGR	LOCATION	ADDITIONAL DETAILS
			STRACTION SI		
			ubic metres p		
	1	02/0169	SY02908580	Blackhill Quarry, Woodbury	Industrial Processing:Quarrying
		02/0170	SY02908580		Industrial Processing:Quarrying
	2a	02/0989	SX88008820	Perridge Estate,	Agriculture
	2ь	02/0989	SX87208960	Longdown	Private: Domestic
	3	02/1120	SX88109490	Rowhorne House	Agriculture
	-			Farm, Whitestone	
	4	02/1766	SY02308800	Toby Lane	Agriculture
	•		SY02308790		nPrivate: Domestic
	5	02/1795	SX89209000	Whiddon Farm,	
	5	02/1/35	5709209000	Ide and 13 other	
					Privace: Domestic
	<i>c</i>	00 /0005	<b>avoz100010</b>	properties	
	6	02/2005	SX97108010	Cofton Hill	Spray Irrigation (Summer)
_	_			Nurseries, Dawlish	
	7	02/2032	SX95708010	Duckaller Farm,	Spray Irrigation (Summer)
				Dawlish	
_	8	02/2039	SX99908540	Nutwell Court Home	e Agriculture
_				Farm, Woodbury	Spray Irrigation (Summer)
	9	02/2104	sx95007990	Gulliford Farm,	Spray Irrigation (Summer)
				Dawlish	
	10	02/2102	SX98809070	Denbowe	Spray Irrigation (Summer)
		,		Clyst St Mary	
	11	02/2128	5 <b>X</b> 98208770	Ebford Barton,	Spray Irrigation (Summer)
				Woodbury	opray irrigación (banner,
	12	02/2148	<b>SX96207950</b>	Beechcroft,	Spray Irrigation (Summer)
	**	02/2240	0890207990	Port Road,	opidy illigación (bummer)
				Dawlish	
	13	02/2150	<b>sx94</b> 507950	Sirod Gardens,	Spray Irrigation (Summer &
	12	02/2150	5894507550		
	1.4	02/2100	CV07200040	Mamhead	Winter)
	14	02/2188	SX97308840	Marsh Barton,	Spray Irrigation (Summer)
	1 -	02 (2107	au00300750	Clyst St George	
	15	02/2197	SX98308750		Pisciculture
				Ebford Lane,	
				Ebford	
	16	02/2244	<b>sx</b> 95708960	Seabrook Farm,	Spray Irrigation (Summer)
				Exeter	
	17	02/2256	SX90708910	Pengelly's Farm,	Spray Irrigation (Summer)
				Exminster	
	18	02/2145	SY02208800	Webbers Farm and	Agriculture
		•		Caravan Site	Private: Holiday & Recreation
				Woodbury	
	19	02/2318	sx95008990	Exeter Golf &	Private: Swimming Pool and
_	± /	~~/~	0772000220	Country Club,	Clubhouse
				Topsham Rd,	
					Spray Irrigation (Summer)
	20	AD /0000	CV0E200060	Exeter St. Bridget	Correct Territorian ( Courses )
	20	02/2333	SX95309060	St Bridget	Spray Irrigation (Summer)
				Nurseries, Old	
				Rydon Lane, Exeter	
	21	02/2340	SX96207920	Highwinds,	Agriculture
				Exeter Road,	Spray Irrigation (Summer)
				Dawlish	<del>.</del>

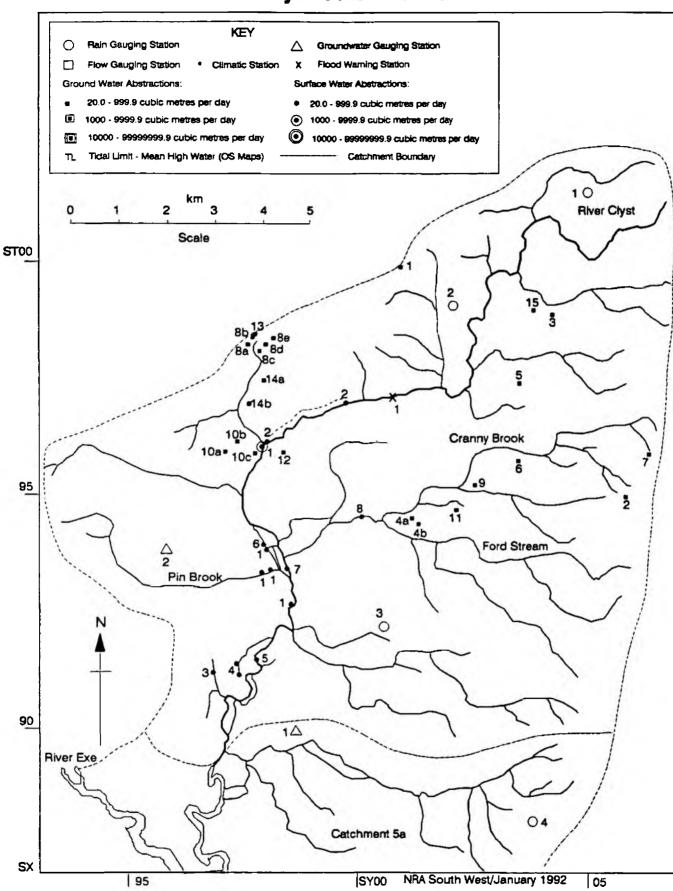
#### KENN AND ALPHIN CATCHMENT 5A (cont)

NO	REFERENCE	NGR	LOCATION	ADDITIONAL DETAILS
GRO	UND WATER AB	STRACTION SI	TES - 21/08/91	
(10	00.0 - 9999.	9 cubic metr	es per day)	
1a	02/2139	SX95608060	Duckaller Borehol	e Private: South West Water PLC
1Ь	02/2139	SX95808020	and Compensation Borehole	South West Water PLC
2	02/2175	SX95608150	Westlake Farm, Kenton	Spray Irrigation (Summer)
3	02/2246	SX95108600	The Powderham Estate, Exminster	Spray Irrigation (Summer)
<b>4</b> a	02/2301	SX95808150	Vennbridge Borehole	South West Water PLC
<b>4</b> b	02/2301	SX96208140	Compensation Borehole	Private: South West Water PLC
5	02/2339	SX95708230		Spray Irrigation (Summer)

NRA South West/January 1992

.....

### **Clyst Catchment 5B**

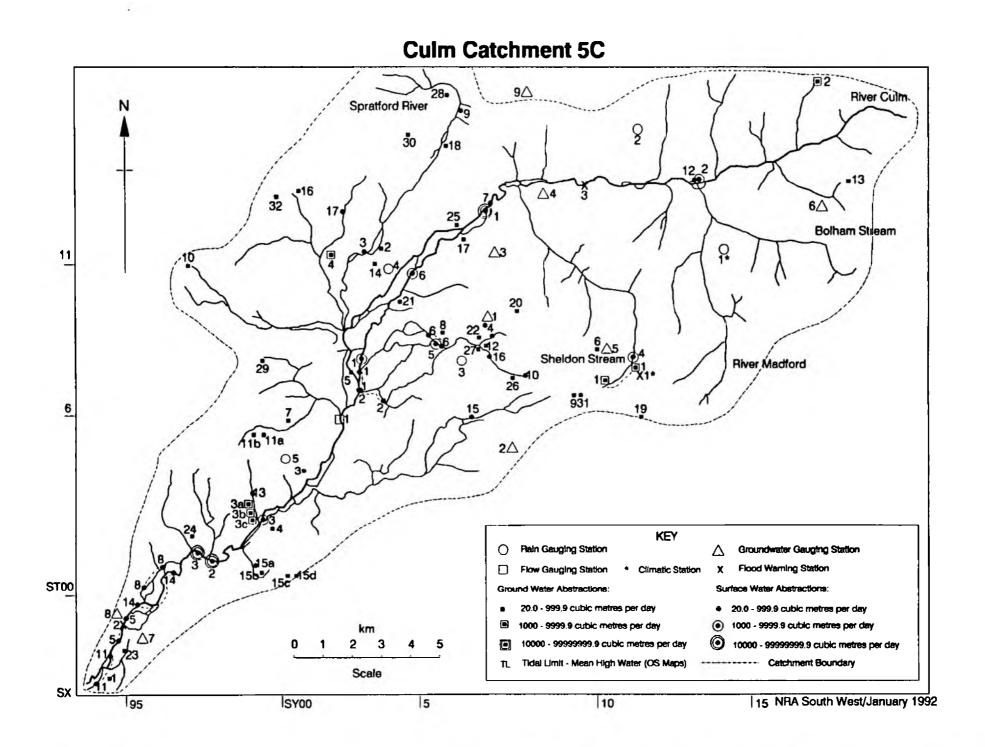


CLYS	ST CATCHMENT	5B				
NO	REFERENCE	NGR	LOCATION	ADDITIONAL DETAILS		
RAIN 1 2 3 4	N GAUGING ST RF355003 RF355052 RF355363 RF355459	ATIONS ST05000310 ST02100050 SY00109330 SY03908920	-			
GROUNDWATER GAUGING STATIONS						
1 2	SX99G036 SS99G034	SX98459088 SX95509530				
FLOC 1	DD WARNING ST 155	TATIONS SY01109830	Ashclyst			
		STRACTION SI				
(20. 1	.0 - 999.9 cι 02/0627	bic metres 5X97909430 5X98309440 5X98109500	per day) Nosshayne Farm Exeter	Spray Irrigation (Summer & Winter)		
2	02/1691	SX98509350 SX99809810- SX98009710	Burrow Farm, Broadclyst	Spray Irrigation (Summer)		
3	02/1772		Sowton Barton,	Spray Irrigation (Summer)		
4	02/1773	SX97609190- SX97509230	Sowton Sowton Barton, Sowton	Spray Irrigation (Summer)		
5	02/1774	SX97709210		Spray Irrigation (Summer)		
6	02/2213	SX98009570	Kerswell House, Broadclyst	Spray Irrigation (Summer)		
7	02/2240	SX98509450	Hayes Farm, Clyst Honiton	Spray Irrigation (Summer)		
8	02/2270	SY00309560	Elbury Farm, Broadclyst	Spray Irrigation (Summer)		
		STRACTION S cubic metre SX98009720		Private: Water Power		
		STRACTION SIT				
(20. 1	.0 - 999.9 cu 02/1991	bic metres p ST00500000		Agriculture; Private: Domestic		
2	02/0168	SY05909450	Budlake, Exeter Quarry, Rockbeare	Holiday/Recreation		
3	02/0317	ST04400020	Hill, Rockbeare Courtneys Farm, Clyst Hydon	Spray Irrigation (Summer)		

NRA South West/January 1992

.....

#### CLYST CATCHMENT 5B (cont) NO REFERENCE NGR LOCATION ADDITIONAL DETAILS **GROUND WATER ABSTRACTION SITES** (20.0 - 999.9 cubic metres per day) Till House Farm, 4a 02/0875 SY00909560 Agriculture SY01109540 4Ъ 02/0875 Broadclyst 5. 02/1199 SY03609860 Agriculture Hitts, Knowle Cross, and Little Barton Farms, Whimple 6 02/1335 SY03509710 Vine Products, Agriculture Whiteways Ltd, Industrial processing: Whimple House Food & Drink Farm, Cricket Private: Domestic/Sports Club Pavilion and Establishments six other properties, Whimple Private: Domestic/Miscellaneous 7 02/1390 SY06509700 Escot Estate, Talaton Pisciculture Agriculture 8a 02/1696 SX97409930 Francis Court, Spray Irrigation (Summer) 02/1696 8b SX97409940 Broadclyst 8c 02/1696 SX97709920 8d 02/1696 SX97809930 8e 02/1696 SX97909940 9 02/2132 SY02809640 Lower Cobden Farm, Spray Irrigation (Summer) Whimple 10a 02/2217 SX97009710 Poltimore Barton, Spray Irrigation (Summer) 10b 02/2217 5X97409730 Poltimore 10c 02/2217 SX97709680 02/2222 SY02509560 11 Rockbeare Nursery, Agriculture Broadclyst 12 02/2266 SX98809710 Winter Gardens, Spray Irrigation (Summer) Broadclyst 13 02/2281 SX97409940 Agriculture Francis Court Broadclyst 14a 02/2294 SX98009880 Newhall Farm, Spray Irrigation (Summer) 14b 02/2294 SX97909830 Broadclyst 15 02/2295 ST04500140 Hethen Hill Farm, Agriculture Clyst Hydon



CULM CATCHMENT 5C

NO REFERENCE NGR LOCATION ADDITIONAL DETAILS RAIN GAUGING STATIONS 1\* **RF358234** ST13801290 Marl Pit, Hemyock Climate Station 2 RF358263 ST12201470 New Barn, Culm Davy 3 **RF358511** ST06500750 Kentisbeare Δ **RF358674** ST03501030 Losinga, Willand 5 RF358857 ST00230441 Bradninch FLOW GAUGING STATIONS (SURFACE) ST02100580 1 ST00F008 Woodmill GROUNDWATER GAUGING STATIONS ST00G015 ST07460915 Little Pirzwell ST07830538 2 ST00G025 Kingdom Cottage ST08911183 3 Ashill ST01G026 4 ST01G027 ST08841340 Southey Barton 5 ST11230777 ST10G045 Hill House 6 ST11G021 ST18891230 Oatens Farm 7 SX99G037 SX95289871 **Bussels No7A** 8 SX99G052 SX94349965 Heathfield Cottage 9 ST01G014 ST08871717 The Haywain FLOOD WARNING STATIONS RF358325 1 \* ST12800760 Dunkeswell Aero Rain Gauge/Climate Station Met Office SX94609920 2 152 Rewe 3 150 ST10001370 Culmstock SURFACE WATER ABSTRACTION SITES (20.0 - 999.9 cubic metres per day) 02/0712 ST02800730- East Culme Farm, Spray Irrigation (Summer) ST02700660 Cullompton 2 02/0713 ST02700660- East Culme Farm, Spray Irrigation (Summer) ST03600650 Cullompton 3 Lloyd Maunders Ltd, Industrial Processing: 02/1644 ST02901130 Tiverton Junction, Food & Drink Willand ST07400900- Higher Pirzwell 02/1698 Spray Irrigation (Summer) Farm, Kentisbeare ST07900850 5 SX94509890- Rewe Barton, 02/1732 Spray Irrigation (Summer) SX94909940 Rewe 6 ST05200870- Woodbarton, 02/1797 Spray Irrigation (Summer) ST05600840 Kentisbeare 7 02/1804 ST07501310 Hillhead Quarry, Industrial Processing:Quarrying Uffculme SS95300010- Heazille Barton, 8 02/1807 Spray Irrigation (Summer) SS96000070 Rewe 9 02/1826 ST06901690 Westleigh Quarry, Industrial Processing:Quarrying Burlescombe 10 02/1852 SY09100690 9 Properties, Agriculture Broadhembury Private: Domestic/Holiday/ Recreation/Hotels/Miscellaneous 11 02/1869 SX94109790- Bridge Farm, Spray Irrigation (Summer) SX93809750 Stoke Canon

NOREFERENCENGRLOCATIONADDITIONAL DETAILSSURFACE WATER ABSTRACTION SITES (20.0 - 999.9 cubic metres per day) 12 02/1948SS13901300Unigate Creamery, Industrial Processing: Hemyock Food & Drink1302/1958SS98500310Devon Valley Mill, Industrial Processing Bradninch1402/2079SS96600060-Columbidh, SS95409930Stoke Canon1502/2106ST07500770Court Barton Farm, Spray Irrigation (Summer) Kentisbeare1602/2235ST07500770Court Barton Farm, Spray Irrigation (Summer) Kentisbeare1702/2348ST02501120HalbertonSURFACE WATER ABSTRACTION SITES (1000.0 - 9999.9 cubic metres per day)Industrial Processing/Cooling: Higher Kings Mill, Miscellaneous Cullompton202/1934ST03000820Paper Mill, Industrial Processing/Cooling: Hemyock Food & Drink302/1957SS99300250Devon Valley Mill, Miscellaneous Cullompton402/2165ST12000770Hollies Trout Farm, Sheldon Farm, Sheldon502/2170ST05300840Higher Kingsford, Spray Irrigation (Winter) Kentisbeare602/2341ST04501040The Old Mill, Frivate: Amenity Leat Broadclyst102/1918ST06801240The Old Mill, Frivate: Amenity Leat Broadclyst202/1924SS9800100Silverton Mill, Broadclyst302/1925SS97800100Silverton Mill, Broadclyst402/2105ST031011505SUPSMONDWATER ABSTRACTION SITES (1000.0 - 99999	CUL	M CATCHMENT	5C (cont)					
<pre>(20.0 - 999.9 cubic metres per day) 12 02/1948 ST13901360 Uniqate Creamery, Industrial Processing: Hemyock Food 4 Drink Broadnich Miscellaneous 14 02/2079 SS9660060- Columbjohn, Spray Irrigation (Summer) SS95409930 Stoke Canon 15 02/2106 ST06700590 Nap Farm Lake, Pisciculture Broadhembury 16 02/2235 ST07500770 Court Barton Farm,Spray Irrigation (Summer) Kentisbeare 17 02/2348 ST02501190 Slough Farm Agriculture ST02401120 Halberton SURFACE WATER ABSTRACTION SITES (1000.0 - 9999.9 cubic metres per day) 1 02/1947 ST13901390 St Ivel, Industrial Processing/Cooling: Hemyock Food 4 Drink 3 02/1957 SS930020 Paper Mill, Miscellaneous Culiompton 1 02/2165 ST12000770 Hollies Trout Pisciculture 5 02/2170 ST05300840 Higher Kings Mill,Miscellaneous 6 02/2165 ST12000770 Hollies Trout Pisciculture 5 02/2170 ST05300840 Higher Kingsford, Spray Irrigation (Winter) Kentisbeare 6 02/2341 ST04501040 Woody Park, Pisciculture 5 02/2147 ST13901390 SITES (10000.0 - 99999999.9 cubic metres per day) 1 02/1918 ST06801240 The Old Mill, Private: Amenity Leat Coldharbour 6 02/2341 ST04501040 Woody Park, Pisciculture 7 arm, Sheldon 7 02/1924 SS98000100 Sites (10000.0 - 99999999.9 cubic metres per day) 1 02/1918 ST06801240 The Old Mill, Private: Amenity Leat Coldharbour 8 Coldharbour 8 Coldharbour 9 02/1925 SS97800100 Siteston Mill, Industrial Processing/Cooling 8 Froadclyst 8 Coluno WATER ABSTRACTION SITES 1000.0 Sty39909700 Pridge Farm, Agriculture 8 Culley Cottage, Private: Domestic 9 Culley Cottage, Private: Domestic 9 Culley Cottage, Private: Domestic 9 Culley Cottage, Private: Domestic 9 Colos Sty39909700 Pridge Farm, Agriculture 8 Colos Sty3909700 Pridge Farm, Agriculture 8 Colos Sty3909700 Pridge Farm, Agriculture 9 Culley Cottage, Private: Domestic 9 Vistella Cottage, Private: Domestic 9 Colos Sty3909700 Pridge Farm, Agriculture 9 Colos Sty3909700 Pridge Farm, Agriculture 9 Colos Sty3900700 Pridge Farm, Agr</pre>	NO	REFERENCE	NGR	LOCATION	ADDITIONAL DETAILS			
1202/1948ST13901380Unigate Creamery, Industrial Processing: Hemyock Food & Drink1302/1958SS98500310Devon Valley Mill, Industrial Processing Bradninch Miscellaneous1402/2079SS96600060- SS95409930Stoke Canon1502/2106ST0670050Nap Farm Lake, BradhemburyFisciculture Broadhembury1602/2235ST07500770Court Barton Farm, Spray Irrigation (Summer) Kentisbeare ST024011201702/2348ST02501190Slough Farm AgricultureSURFACE WATER ABSTRACTION SITES (1000.0 - 9999.9 cubic metres per day)Industrial Processing/Cooling Higher Kings Mill, Miscellaneous Culiompton202/1947ST13901390St Ivel, Hemyock Food & Drink302/1957SS9300250Devon Valley Mill, Industrial Processing/Cooling: Hemyock Food & Drink402/2165ST12000770Hollies Trout Pisciculture Parm, Sheldon Farm, Sheldon502/2170ST05300840Higher Kingsford, Spray Irrigation (Winter) Kentisbeare Willand602/2341ST06801240 Silverton Mill, BradclystPrivate: Amenity Leat Bradclyst702/1924SS98000100Silverton Mill, Bradcly Park, WillandSURFACE WATER ABSTRACTION SITES (10000.0 - 9999999.9 cubic metres per day)102/1918ST06801240 Silverton Mill, Bradclyst302/1924SS98000100SUPFACE WATER ABSTRACTION SITES (10000.0 - 9999999.9 cubic metres per day)102/1924SS98000100								
HemyockFood 4 Drink1302/1958SS98500310Devon Valley Mil, Industrial Processing BradninchMiscellaneous1402/2079SS96500300Stoke Canon1502/2106ST06700590Nap Farm Lake, BroadhemburyJistoke Canon1602/2235ST07500770Court Barton Farm, Spray Irrigation (Summer) Kentisbeare1702/2348ST02501190Slough Farm AgricultureSURFACE WATER ABSTRACTION SITES(1000.09999.9cubic metres per day)102/1934ST03000820202/1947ST13901390302/1957SS9930025002/2165ST12000770402/2165ST12000770502/2170ST05300840402/2165ST0250140502/2170ST05300840602/22341ST04501040SURFACE WATER ABSTRACTION SITES (1000.0- 9999999.9102/19175ST0250140602/21705ST053008408Higher Kingsford, Spray Irrigation (Winter) Kentisbeare602/23415ST06401005Streater per day)102/19185ST05010008Verton Mill, Private: Amenity Leat Broadclyst602/23415ST04501408Stoleane Stoleane702/19258SS978001008Silverton Mill, Pri								
<pre>13 02/1958 SS98500310 Devon Valley Mill, Industrial Processing Bradninch Miscellaneous SS95409930 Stoke Canon SS95409930 Stoke Canon 15 02/2106 ST0670059 Nap Parm Lake, Pisciculture Broadhembury 16 02/2235 ST07500770 Court Barton Parm, Spray Irrigation (Summer) Kentisbeare ST02401120 Halberton SURFACE WATER ABSTRACTION SITES (1000.0 - 9999.9 cubic metres per day) 1 02/1934 ST03000820 Paper Mill, Industrial Processing/Cooling Higher Kings Mill, Miscellaneous Culiompton 2 02/1947 ST13901390 St Ivel, Industrial Processing/Cooling: Hemyock Pod &amp; Drink 3 02/1957 SS99300250 Devon Valley Mill, Industrial Processing 4 02/2165 ST12000770 Hollies Trout Pisciculture 5 02/2170 ST05300840 Higher Kingsford, Spray Irrigation (Winter) Kentisbeare 6 02/2341 ST04501040 The Old Mill, Private: Amenity Leat Coldmarbour 5 02/1918 ST06801240 The Old Mill, Private: Amenity Leat Coldmarbour 6 02/1924 SS98000100 Silverton Mill, Private: Amenity Leat Broadclyst Mill, Industrial Processing/Cooling Hender Kingsford, Spray Irrigation (Winter) Kentisbeare 8 02/1918 ST06801240 The Old Mill, Private: Amenity Leat Coldmarbour 2 02/1924 SS9800100 Silverton Mill, Private: Amenity Leat Broadclyst Miller The Old Mill, Private: Amenity Leat Broadclyst Miscellaneous 3 02/1925 SS97800100 Silverton Mill, Private: Amenity Leat Broadclyst Miscellaneous Calous Stoker ABSTRACTION SITES 3 02/1925 SS97800100 Silverton Mill, Private: Amenity Leat Broadclyst Miscellaneous Calous Cubic metres per day) 1 02/0106 SX93909760 Bridge Farm, Agriculture 2 02/0513 ST03101150 Tiverton Junce, Private: Domestic Vistella Cottage, and Culmley House 2 02/0513 ST03101150 Tiverton Junce, Private: Domestic Vistella Cottage, Agriculture 2 02/0549 ST01000440 Champethaise Farm,Agriculture</pre>	12	02/1948	ST13901380	Unigate Creamery,	Industrial Processing:			
BradninchMiscellaneous1402/2079SS9560060-Golumbjohn, Spray Irrigation (Summer)1502/2106ST06700590Nap Farm Lake, BroadhemburyPisciculture1602/2235ST07500770Court Barton Farm, Spray Irrigation (Summer) Rentisbeare1702/2348ST02501190Slough Farm ST02401120AgricultureSURFACE WATER ABSTRACTION SITES (1000.0 - 9999.9 cubic metres per day)Industrial Processing/Cooling Higher Kings Mill, Miscellaneous Cullompton202/1934ST03000620Faper Mill, Hemyock Food & Drink302/1957SS99300250Devon Valley Mill, Industrial Processing/Cooling: Hemyock Food & Drink402/2165ST12000770Hollies Trout Hentisbeare502/2170ST05300404Higher Kingsford, Kentisbeare602/2341ST04501040Woody Park, Willand502/1924SS98000100Silverton Mill, Broadclyst602/1924SS9800100Silverton Mill, Broadclyst702/1925SS97800100Silverton Mill, Broadclyst802/1925SS97800100Silverton Mill, Broadclyst902/1925SS93909760Bridge Farm, Culharbour202/1925SS9309760Bridge Farm, Culharbour202/1925SS9300100Silverton Mill, Broadclyst302/0106SX93909760Bridge Farm, Culharbour202/0106SX939097608Culley Cottage, Vistella C				Hemyock				
BradninchMiscellaneous1402/2079SS9560060-Golumbjohn, Spray Irrigation (Summer)1502/2106ST06700590Nap Farm Lake, BroadhemburyPisciculture1602/2235ST07500770Court Barton Farm, Spray Irrigation (Summer) Rentisbeare1702/2348ST02501190Slough Farm ST02401120AgricultureSURFACE WATER ABSTRACTION SITES (1000.0 - 9999.9 cubic metres per day)Industrial Processing/Cooling Higher Kings Mill, Miscellaneous Cullompton202/1934ST03000620Faper Mill, Hemyock Food & Drink302/1957SS99300250Devon Valley Mill, Industrial Processing/Cooling: Hemyock Food & Drink402/2165ST12000770Hollies Trout Hentisbeare502/2170ST05300404Higher Kingsford, Kentisbeare602/2341ST04501040Woody Park, Willand502/1924SS98000100Silverton Mill, Broadclyst602/1924SS9800100Silverton Mill, Broadclyst702/1925SS97800100Silverton Mill, Broadclyst802/1925SS97800100Silverton Mill, Broadclyst902/1925SS93909760Bridge Farm, Culharbour202/1925SS9309760Bridge Farm, Culharbour202/1925SS9300100Silverton Mill, Broadclyst302/0106SX93909760Bridge Farm, Culharbour202/0106SX939097608Culley Cottage, Vistella C	13	02/1958	<b>SS98500310</b>	Devon Valley Mill	,Industrial Processing			
SS95409930Stoke Čanoń1502/2106ST06700590Nap Parm Lake, Pisciculture1602/2235ST07500770Court Barton Parm,Spray Irrigation (Summer)1702/2348ST02501190Slough ParmAgriculture1702/2348ST02501190Slough ParmAgriculture1702/2348ST02501190Slough ParmAgriculture1702/2348ST02501190Slough ParmAgriculture1000.0-9999.9cubic metres per day)Industrial Processing/Cooling102/1934ST03000820Paper Mill, Industrial Processing/Cooling: Hemyock Prod & Drink202/1947ST13901390St Ivel, Hemyock Food & Drink302/1957SS99300250Devon Valley Mill,Industrial Processing Miscellaneous402/2165ST12000770Hollies Trout Parm, Sheldon502/2170ST05300840Higher Kingsford, Spray Irrigation (Winter) Kentisbeare602/2341ST04501040Woody Park, Willand502/1918ST06801240The Old Mill, Private: Amenity Leat Coldharbour202/1924SS98000100Silverton Mill, Broadclyst302/1925SS97800100Silverton Mill, Private: Amenity Leat Coldharbour202/1925SS9309760302/0106SX939097604Stotica Private: Domestic Vistella Cottage, Private: Domestic Vistella Cottage, Private: Domestic Vistella Cottage, Private: Domestic Vistella Cottage, <td></td> <td>·</td> <td></td> <td></td> <td></td>		·						
SS95409930Stoke Čanoń1502/2106ST06700590Nap Parm Lake, Pisciculture1602/2235ST07500770Court Barton Parm,Spray Irrigation (Summer)1702/2348ST02501190Slough ParmAgriculture1702/2348ST02501190Slough ParmAgriculture1702/2348ST02501190Slough ParmAgriculture1702/2348ST02501190Slough ParmAgriculture1000.0-9999.9cubic metres per day)Industrial Processing/Cooling102/1934ST03000820Paper Mill, Industrial Processing/Cooling: Hemyock Prod & Drink202/1947ST13901390St Ivel, Hemyock 	14	02/2079	SS96600060-		Spray Irrigation (Summer)			
15       02/2106       ST06700590       Nap Farm Lake, Pisciculture Broadhembury         16       02/2235       ST07500770       Court Barton Farm,Spray Irrigation (Summer) Kentisbeare ST02401120         17       02/2348       ST02501190       Slough Farm ST02401120       Agriculture         SURFACE WATER ABSTRACTION SITES (1000.0 - 9999.9 cubic metres per day)       Industrial Processing/Cooling Higher Kings Mill,Miscellaneous Cullompton         2       02/1947       ST13901390       St Ivel, Industrial Processing/Cooling: Hemyock Food 6 Drink         3       02/1957       SS99300250       Devon Valley Mill,Industrial Processing Bradninch Miscellaneous         4       02/2165       ST12000770       Hollies Trout Pisciculture Farm, Sheldon         5       02/2170       ST05300840       Higher Kingsford, Spray Irrigation (Winter) Kentisbeare         6       02/2341       ST04501040       Woody Park, Pisciculture Willand         SURFACE WATER ABSTRACTION SITES (10000.0 - 99999999.9 cubic metres per day)       Private: Amenity Leat Coldharbour         2       02/1924       S59800100       Silverton Mill, Private: Amenity Leat Broadclyst         3       02/1925       S597800100       Silverton Mill, Industrial Processing/Cooling Broadclyst         3       02/1925       S597800100       Silverton Mill, Industrial Processing/Cooling Broadclyst								
Broadhembury1602/2235ST07500770Court Barton Farm, Spray Irrigation (Summer) Kentisbeare1702/2348ST02501190Slough Farm Slough FarmAgriculture1702/2348ST02401120HalbertonSURFACE WATER ABSTRACTION SITES (1000.0 - 9999.9 cubic metres per day)102/1934ST03000820Paper Mill, Higher Kings Mill,Miscellaneous Cullompton202/1947ST13901390St Ivel, HemyockIndustrial Processing/Cooling: Pood & Drink302/1957SS99300250Devon Valley Mill,Industrial Processing BradninchMiscellaneous402/2165ST12000770Hollies Trout Farm, SheldonPisciculture Farm, Sheldon502/2170ST05300840Higher Kingsford, Spray Irrigation (Winter) Kentisbeare Willand602/2341ST06801240The Old Mill, Private: Amenity Leat Coldharbour102/1918ST06801240The Old Mill, Private: Amenity Leat Broadclyst302/1925SS97800100Silverton Mill, Broadclyst302/1925SS97800100Silverton Mill, Broadclyst302/0106SX9309760Bridge Parm, Agriculture Wistella Cottage, and Culley Cottage, Agriculture202/0106SX9309760Bridge Parm, Agriculture202/0106SX9309760Bridge Parm, Agriculture302/0513ST03101150Tiverton Junction, Industrial Processing Miscellaneous302/0549ST01000440	15	02/2106			Pisciculture			
<pre>16 02/2235 ST07500770 Court Barton Farm,Spray Irrigation (Summer)</pre>		,						
RentisbeareAgriculture1702/2348ST02501190Slough FarmAgricultureSURFACE WATER ABSTRACTION SITES(1000.0 - 99999.9 cubic metres per day)I02/1934ST03000820Paper Mill, Industrial Processing/Cooling Higher Kings Mill, Miscellaneous Cullompton202/1947ST13901390St Ivel, Industrial Processing/Cooling: Hemyock Food & Drink302/1957SS9300250Devon Valley Mill, Industrial Processing Bradninch Miscellaneous402/2165ST12000770Hollies Trout Farm, Sheldon502/2170ST05300840Higher Kingsford, Spray Irrigation (Winter) Kentisbeare602/2341ST04501040Woody Park, WillandSURFACE WATER ABSTRACTION SITES (10000.0 - 9999999.9 cubic metres per day) 102/1918ST06801240302/1924SS98000100Silverton Mill, BroadclystPrivate: Amenity Leat Broadclyst302/1925SS97800100Silverton Mill, MiscellaneousIndustrial Processing/Cooling BroadclystGROUND WATER ABSTRACTION SITES (20.0 - 999.9 cubic metres per day)I02/1925102/0106SX93909760Bridge Parm, Agriculture Culmley Cottage, Afficie Parm, Agriculture202/0106SX93909760202/0513ST03101150Tiverton Junction,Industrial Processing Willand302/0549ST01000440Champerhaies Farm, Agriculture	16	02/2235	ST07500770		Spray Trrigation (Summer)			
<pre>17 02/2348 ST02501190 Slough Farm Agriculture ST02401120 Halberton SURFACE WATER ABSTRACTION SITES (1000.0 - 9999.9 cubic metres per day) 1 02/1934 ST03000820 Paper Mill, Industrial Processing/Cooling Higher Kings Mill,Miscellaneous Cullompton 2 02/1947 ST13901390 St Ivel, Industrial Processing/Cooling: Hemyock Food &amp; Drik 3 02/1957 SS99300250 Devon Valley Mill,Industrial Processing Bradninch Miscellaneous 4 02/2165 ST12000770 Hollies Trout Pisciculture Farm, Sheldon 5 02/2170 ST05300840 Higher Kingsford, Spray Irrigation (Winter) Kentisbeare 6 02/2341 ST04501040 Woody Park, Pisciculture 8 UNFACE WATER ABSTRACTION SITES (10000.0 - 9999999.9 cubic metres per day) 1 02/1918 ST06801240 The Old Mill, Private: Amenity Leat Coldharbour 2 02/1924 SS98000100 Silverton Mill, Industrial Processing/Cooling Broadclyst 3 02/1925 SS97800100 Silverton Mill, Industrial Processing/Cooling Broadclyst Miscellaneous 4 02/21925 SS97800100 Silverton Mill, Industrial Processing/Cooling Broadclyst Miscellaneous 6 02/21925 SS97800100 Silverton Mill, Industrial Processing/Cooling 8 Droadclyst Miscellaneous 7 02/1925 ST01000 Silverton Mill, Industrial Processing/Cooling 8 Droadclyst Miscellaneous 7 02/0106 SX93909760 Bridge Farm, Agriculture Culmley Cottage, Private: Domestic Vistella Cottage, and Culmley House 2 02/0513 ST03101150 Tiverton Junction,Industrial Processing 3 02/0549 ST01000440 Champerhaies Farm,Agriculture</pre>	-•	•=,==••	010,000,70		opraj zrzigaczon (banador)			
ST02401120 Halberton SURFACE WATER ABSTRACTION SITES (1000.0 - 9999.9 cubic metres per day) 1 02/1934 ST03000820 Paper Mill, Industrial Processing/Cooling Higher Kings Mill,Miscellaneous Cullompton 2 02/1947 ST13901390 St Ivel, Industrial Processing/Cooling: Hemyock Food & Drink 3 02/1957 SS99300250 Devon Valley Mill,Industrial Processing Bradninch Miscellaneous 4 02/2165 ST12000770 Hollies Trout Pisciculture Farm, Sheldon 5 02/2170 ST05300840 Higher Kingsford, Spray Irrigation (Winter) Kentisbeare 6 02/2341 ST04501040 Woody Park, Pisciculture Willand SURFACE WATER ABSTRACTION SITES (10000.0 - 99999999.9 cubic metres per day) 1 02/1918 ST06801240 The Old Mill, Private: Amenity Leat Coldharbour 2 02/1924 SS9800100 Silverton Mill, Private: Amenity Leat Broadclyst GROUND WATER ABSTRACTION SITES (20.0 - 999.9 cubic metres per day) 1 02/1915 SS97800100 Silverton Mill, Industrial Processing/Cooling Broadclyst GROUND WATER ABSTRACTION SITES (20.0 - 999.9 cubic metres per day) 1 02/0106 SX9390970 Bridge Farm, Agriculture Culmley Cottage, Private: Domestic Vistella Cottage, and Culmley House 2 02/0513 ST03101150 Tiverton Junction,Industrial Processing Willand Miscellaneous 3 02/0549 ST01000440 Champerhaies Farm,Agriculture	17	02/2348	ST02501190		Agriculture			
SURFACE WATER ABSTRACTION SITES (1000.0 - 9999.9 cubic metres per day) 1 02/1934 ST03000820 Paper Mill, Industrial Processing/Cooling Higher Kings Mill,Miscellaneous Cullompton 2 02/1947 ST13901390 St Ivel, Industrial Processing/Cooling: Hemyock Food & Drink 3 02/1957 SS99300250 Devon Valley Mill,Industrial Processing Bradninch Miscellaneous 4 02/2165 ST12000770 Hollies Trout Pisciculture Farm, Sheldon 5 02/2170 ST05300840 Higher Kingsford, Spray Irrigation (Winter) Kentisbeare 6 02/2341 ST04501040 Woody Park, Pisciculture Willand SURFACE WATER ABSTRACTION SITES (10000.0 - 99999999.9 cubic metres per day) 1 02/1918 ST06801240 The Old Mill, Private: Amenity Leat Coldharbour 2 02/1924 SS9800100 Silverton Mill, Industrial Processing/Cooling Broadclyst 3 02/1925 SS97800100 Silverton Mill, Industrial Processing/Cooling Broadclyst 3 02/1925 SS97800100 Silverton Mill, Industrial Processing/Cooling Broadclyst 3 02/0106 SX93909760 Bridge Farm, Agriculture Culmley Cottage, Private: Domestic Vistella Cottage, and Culmley House 2 02/0513 ST03101150 Tiverton Junction, Industrial Processing 3 02/0549 ST01000440 Champerhaies Farm, Agriculture		02/2010			ngridardard			
<pre>(1000.0 - 9999.9 cubic metres per day) 1 02/1934 ST03000820 Paper Mill, Industrial Processing/Cooling Higher Kings Mill,Miscellaneous Cullompton 2 02/1947 ST13901390 St Ivel, Industrial Processing/Cooling: Hemyock Food &amp; Drink 3 02/1957 SS99300250 Devon Valley Mill,Industrial Processing Bradninch Miscellaneous 4 02/2165 ST12000770 Hollies Trout Pisciculture Farm, Sheldon 5 02/2170 ST05300840 Higher Kingsford, Spray Irrigation (Winter) Kentisbeare 6 02/2341 ST04501040 Woody Park, Pisciculture 7 02/1918 ST06801240 The Old Mill, Private: Amenity Leat Coldharbour 2 02/1924 SS98000100 Silverton Mill, Private: Amenity Leat Broadclyst 3 02/1925 SS97800100 Silverton Mill, Industrial Processing/Cooling Broadclyst 3 02/1925 SS97800100 Silverton Mill, Industrial Processing/Cooling Broadclyst Miscellaneous 4 02/0106 SX93909760 Bridge Farm, Agriculture Culmley Cottage, Private: Domestic Vistella Cottage, and Culmley House 2 02/0513 ST03101150 Tiverton Junction,Industrial Processing 3 02/0549 ST01000440 Champerhaies Farm,Agriculture</pre>			0102401120	narberton				
<pre>(1000.0 - 9999.9 cubic metres per day) 1 02/1934 ST03000820 Paper Mill, Industrial Processing/Cooling Higher Kings Mill,Miscellaneous Cullompton 2 02/1947 ST13901390 St Ivel, Industrial Processing/Cooling: Hemyock Food &amp; Drink 3 02/1957 SS99300250 Devon Valley Mill,Industrial Processing Bradninch Miscellaneous 4 02/2165 ST12000770 Hollies Trout Pisciculture Farm, Sheldon 5 02/2170 ST05300840 Higher Kingsford, Spray Irrigation (Winter) Kentisbeare 6 02/2341 ST04501040 Woody Park, Pisciculture 7 02/1918 ST06801240 The Old Mill, Private: Amenity Leat Coldharbour 2 02/1924 SS98000100 Silverton Mill, Private: Amenity Leat Broadclyst 3 02/1925 SS97800100 Silverton Mill, Industrial Processing/Cooling Broadclyst 3 02/1925 SS97800100 Silverton Mill, Industrial Processing/Cooling Broadclyst Miscellaneous 4 02/0106 SX93909760 Bridge Farm, Agriculture Culmley Cottage, Private: Domestic Vistella Cottage, and Culmley House 2 02/0513 ST03101150 Tiverton Junction,Industrial Processing 3 02/0549 ST01000440 Champerhaies Farm,Agriculture</pre>	CIID	FACE WATER A	BETRACTION C	TTEC				
102/1934ST03000820Paper Mill, Industrial Processing/Cooling Higher Kings Mill,Miscellaneous Cullompton202/1947ST13901390St Ivel, Industrial Processing/Cooling: Hemyock Food & Drink302/1957SS99300250Devon Valley Mill,Industrial Processing Bradninch Miscellaneous402/2165ST12000770Hollies Trout Pisciculture Farm, Sheldon502/2170ST05300840Higher Kingsford, Spray Irrigation (Winter) Kentisbeare Willand602/2341ST04501040Woody Park, Pisciculture Willand502/1918ST06601240The Old Mill, Private: Amenity Leat Coldharbour202/1924SS98000100Silverton Mill, Industrial Processing/Cooling Broadclyst302/1925SS97800100Silverton Mill, Industrial Processing/Cooling Broadclyst302/0106SX93909760Bridge Farm, Agriculture Culmley Cottage, Private: Domestic Vistella Cottage, and Culmley House202/0513ST01000440Tiverton Junction,Industrial Processing Miland								
<ul> <li>Higher Kings Mill, Miscellaneous Cullompton</li> <li>2 02/1947 ST13901390 St Ivel, Industrial Processing/Cooling: Hemyock Food &amp; Drink</li> <li>3 02/1957 SS99300250 Devon Valley Mill, Industrial Processing Bradnich Miscellaneous</li> <li>4 02/2165 ST12000770 Hollies Trout Pisciculture Farm, Sheldon</li> <li>5 02/2170 ST05300840 Higher Kingsford, Spray Irrigation (Winter) Kentisbeare</li> <li>6 02/2341 ST04501040 Woody Park, Pisciculture Willand</li> <li>SURFACE WATER ABSTRACTION SITES (10000.0 - 99999999.9 cubic metres per day)</li> <li>1 02/1918 ST06801240 The Old Mill, Private: Amenity Leat Coldharbour</li> <li>2 02/1924 SS98000100 Silverton Mill, Private: Amenity Leat Broadclyst</li> <li>3 02/1925 SS97800100 Silverton Mill, Industrial Processing/Cooling Broadclyst Miscellaneous</li> <li>GROUND WATER ABSTRACTION SITES (20.0 - 999.9 cubic metres per day)</li> <li>1 02/1915 SS97800100 Silverton Mill, Industrial Processing/Cooling Broadclyst Miscellaneous</li> <li>2 02/0513 ST03101150 Tiverton Junction, Industrial Processing Willand Miscellaneous</li> <li>3 02/0549 ST01000440 Champerhaies Farm, Agriculture</li> </ul>					Industrial Brossesians (Cooling			
Cullompton 2 02/1947 ST13901390 St Ivel, Industrial Processing/Cooling: Hemyock Food & Drink 3 02/1957 SS99300250 Devon Valley Mill, Industrial Processing Bradninch Miscellaneous 4 02/2165 ST12000770 Hollies Trout Pisciculture Farm, Sheldon 5 02/2170 ST05300840 Higher Kingsford, Spray Irrigation (Winter) Kentisbeare 6 02/2341 ST04501040 Woody Park, Pisciculture Willand SURFACE WATER ABSTRACTION SITES (10000.0 - 99999999.9 cubic metres per day) 1 02/1918 ST06801240 The Old Mill, Private: Amenity Leat Coldnarbour 2 02/1924 SS98000100 Silverton Mill, Private: Amenity Leat Broadclyst 3 02/1925 SS97800100 Silverton Mill, Industrial Processing/Cooling Broadclyst Miscellaneous GROUND WATER ABSTRACTION SITES (20.0 - 999.9 cubic metres per day) 1 02/0106 SX93909760 Bridge Farm, Agriculture Culmey Cottage, Private: Domestic Vistella Cottage, and Culmley House 2 02/0513 ST03101150 Tiverton Junction, Industrial Processing 3 02/0549 ST01000440 Champerhaies Farm, Agriculture	+	02/1934	5103000820					
202/1947ST13901390St Ivel, Hemyock Food & Drink302/1957SS99300250Devon Valley Mill, Industrial Processing Bradninch Farm, Sheldon402/2165ST12000770Hollies Trout Farm, Sheldon502/2170ST05300840Higher Kingsford, Spray Irrigation (Winter) Kentisbeare602/2341ST04501040Woody Park, WillandSURFACE WATER ABSTRACTION SITES (10000.0 - 99999999.9 cubic metres per day)102/1918ST06801240 ST06801240202/1924SS98000100302/1925SS97800100302/1925SS97800100302/1925SS97800100402/1925302/19254ST031011504O2/01065ST031011505Tiverton Junction, Industrial Processing Vistella Cottage, and Culmley House202/0513302/05494ST010004405Champerhaies Farm, Agriculture4ST0310004404Champerhaies Farm, Agriculture502/05494ST010004405ST010004406ST010004407ST010004407ST010004407ST010004407ST010004407ST010004407ST010004407ST010004407ST010004407ST010004407ST010004407ST01000440<					, miscellaneous			
Hemyock Food & Drink 3 02/1957 SS99300250 Devon Valley Mill, Industrial Processing Bradninch Miscellaneous 4 02/2165 ST12000770 Hollies Trout Pisciculture Farm, Sheldon 5 02/2170 ST05300840 Higher Kingsford, Spray Irrigation (Winter) Kentisbeare 6 02/2341 ST04501040 Woody Park, Pisciculture Willand SURFACE WATER ABSTRACTION SITES (10000.0 - 99999999.9 cubic metres per day) 1 02/1918 ST06801240 The Old Mill, Private: Amenity Leat Coldharbour 2 02/1924 SS98000100 Silverton Mill, Private: Amenity Leat Broadclyst 3 02/1925 SS97800100 Silverton Mill, Industrial Processing/Cooling Broadclyst Miscellaneous GROUND WATER ABSTRACTION SITES (20.0 - 999.9 cubic metres per day) 1 02/0106 SX93909760 Bridge Farm, Agriculture Culmley Cottage, Private: Domestic Vistella Cottage, Orivate: Domestic Vistella Cottage, Orivate: Domestic Vistella Cottage, Niscellaneous 3 02/0513 ST03101150 Tiverton Junction, Industrial Processing 3 02/0549 ST01000440 Champerhaies Farm, Agriculture	2	00/10/7	cm1 2001 200		Teductuis) Processies (Ocolise			
<ul> <li>3 02/1957 SS99300250 Devon Valley Mill, Industrial Processing Bradninch Miscellaneous</li> <li>4 02/2165 ST12000770 Hollies Trout Pisciculture Parm, Sheldon</li> <li>5 02/2170 ST05300840 Higher Kingsford, Spray Irrigation (Winter) Kentisbeare</li> <li>6 02/2341 ST04501040 Woody Park, Pisciculture Willand</li> <li>SURFACE WATER ABSTRACTION SITES (10000.0 - 99999999.9 cubic metres per day)</li> <li>1 02/1918 ST06801240 The Old Mill, Private: Amenity Leat Coldharbour</li> <li>2 02/1924 SS98000100 Silverton Mill, Private: Amenity Leat Broadclyst</li> <li>3 02/1925 SS97800100 Silverton Mill, Industrial Processing/Cooling Broadclyst Miscellaneous</li> <li>GROUND WATER ABSTRACTION SITES (20.0 - 999.9 cubic metres per day)</li> <li>1 02/0106 SX93909760 Bridge Farm, Agriculture Culmley Cottage, Private: Domestic Vistella Cottage, and Culmley House</li> <li>2 02/0513 ST03101150 Tiverton Junction, Industrial Processing Willand Miscellaneous</li> <li>3 02/0549 ST01000440 Champerhaies Farm,Agriculture</li> </ul>	2	02/1947	STI 3901 390					
BradninchMiscellaneous402/2165ST12000770Hollies TroutPisciculture502/2170ST05300840Higher Kingsford, Spray Irrigation (Winter) Kentisbeare602/2341ST04501040Woody Park, WillandPisciculture602/2341ST04501040Woody Park, WillandPisciculture702/1918ST06801240The Old Mill, BroadclystPrivate: Amenity Leat Coldharbour202/1924SS9800100Silverton Mill, BroadclystPrivate: Amenity Leat Broadclyst302/1925SS97800100Silverton Mill, BroadclystIndustrial Processing/Cooling MiscellaneousGROUND WATER ABSTRACTION SITES (20.0 - 999.9 cubic metres per day)I 02/0106Agriculture SX93909760102/0106SX93909760Bridge Farm, Agriculture Culmley Cottage, And Culmley House202/0513ST03101150Tiverton Junction, Industrial Processing Willand302/0549ST01000440Champerhaies Farm, Agriculture	-							
402/2165ST12000770Hollies Trout Farm, SheldonPisciculture Farm, Sheldon502/2170ST05300840Higher Kingsford, Spray Irrigation (Winter) Kentisbeare602/2341ST04501040Woody Park, WillandPisciculture602/2341ST04501040Woody Park, WillandPisciculture702/1918ST06801240The Old Mill, ColdharbourPrivate: Amenity Leat Broadclyst202/1924SS98000100Silverton Mill, BroadclystPrivate: Amenity Leat Broadclyst302/1925SS97800100Silverton Mill, BroadclystIndustrial Processing/Cooling BroadclystGROUND WATER ABSTRACTION SITES (20.0 - 999.9 cubic metres per day)Niscellaneous102/0106SX93909760Bridge Farm, Agriculture Culmley Cottage, and Culmley House202/0513ST0310150Tiverton Junction, Industrial Processing Willand302/0549ST01000440Champerhaies Farm, Agriculture	3	02/195/	5599300250					
Farm, Sheldon502/2170ST05300840Higher Kingsford, Spray Irrigation (Winter) Kentisbeare602/2341ST04501040Woody Park, Pisciculture WillandSURFACE WATER ABSTRACTION SITES (10000.0 - 9999999.9 cubic metres per day)Pivate: Amenity Leat Coldharbour102/1918ST06801240The Old Mill, Private: Amenity Leat Broadclyst202/1924SS98000100Silverton Mill, Private: Amenity Leat Broadclyst302/1925SS97800100Silverton Mill, Industrial Processing/Cooling BroadclystGROUND WATER ABSTRACTION SITES (20.0 - 999.9 cubic metres per day)Miscellaneous102/0106SX93909760Bridge Farm, Agriculture Culmley Cottage, Private: Domestic Vistella Cottage, and Culmley House202/0513ST03101150Tiverton Junction, Industrial Processing Willand302/0549ST01000440Champerhaies Farm, Agriculture	•							
<ul> <li>5 02/2170 ST05300840 Higher Kingsford, Spray Irrigation (Winter) Kentisbeare</li> <li>6 02/2341 ST04501040 Woody Park, Pisciculture Willand</li> <li>SURFACE WATER ABSTRACTION SITES (10000.0 - 99999999.9 cubic metres per day)</li> <li>1 02/1918 ST06801240 The Old Mill, Private: Amenity Leat Coldharbour</li> <li>2 02/1924 SS98000100 Silverton Mill, Private: Amenity Leat Broadclyst</li> <li>3 02/1925 SS97800100 Silverton Mill, Industrial Processing/Cooling Broadclyst Miscellaneous</li> <li>GROUND WATER ABSTRACTION SITES (20.0 - 999.9 cubic metres per day)</li> <li>1 02/0106 SX93909760 Bridge Farm, Agriculture Culmley Cottage, Private: Domestic Vistella Cottage, and Culmley House</li> <li>2 02/0513 ST03101150 Tiverton Junction,Industrial Processing Willand Miscellaneous</li> <li>3 02/0549 ST01000440 Champerhaies Farm,Agriculture</li> </ul>	4	02/2165	ST12000770		Pisciculture			
KentisbeareKentisbeare602/2341ST04501040Woody Park, WillandPiscicultureSURFACE WATER ABSTRACTION SITES (10000.0 - 99999999.9 cubic metres per day)102/1918ST06801240102/1918ST06801240The Old Mill, ColdharbourPrivate: Amenity Leat Broadclyst202/1924SS98000100Silverton Mill, BroadclystPrivate: Amenity Leat Broadclyst302/1925SS97800100Silverton Mill, BroadclystIndustrial Processing/Cooling MiscellaneousGROUND WATER ABSTRACTION SITES (20.0 - 999.9 cubic metres per day)102/0106SX93909760102/0106SX93909760Bridge Farm, and Culmley Cottage, and Culmley HouseAgriculture Private: Domestic Vistella Cottage, and Culmley House202/0513ST03101150Tiverton Junction, Industrial Processing Willand302/0549ST01000440Champerhaies Farm, Agriculture	_							
<ul> <li>6 02/2341 ST04501040 Woody Park, Willand</li> <li>SURFACE WATER ABSTRACTION SITES (10000.0 - 999999999.9 cubic metres per day)</li> <li>1 02/1918 ST06801240 The Old Mill, 02/1918 ST06801240 The Old Mill, Coldharbour</li> <li>2 02/1924 SS98000100 Silverton Mill, Broadclyst</li> <li>3 02/1925 SS97800100 Silverton Mill, Broadclyst</li> <li>3 02/1925 SS97800100 Silverton Mill, Broadclyst</li> <li>GROUND WATER ABSTRACTION SITES (20.0 - 999.9 cubic metres per day)</li> <li>1 02/0106 SX93909760 Bridge Farm, Culmley Cottage, Vistella Cottage, and Culmley House</li> <li>2 02/0513 ST03101150 Tiverton Junction, Industrial Processing Willand Miscellaneous</li> <li>3 02/0549 ST01000440 Champerhaies Farm, Agriculture</li> </ul>	5	02/2170	ST05300840		Spray Irrigation (Winter)			
WillandSURFACE WATER ABSTRACTION SITES(10000.0 - 99999999.9 cubic metres per day)1 02/1918ST068012401 02/1918ST068012402 02/1924SS980001002 02/1924SS98000100Silverton Mill, BroadclystPrivate: Amenity Leat Broadclyst3 02/1925SS97800100Silverton Mill, BroadclystIndustrial Processing/Cooling MiscellaneousGROUND WATER ABSTRACTION SITES (20.0 - 999.9 cubic metres per day)1 02/0106SX93909760Bridge Farm, Agriculture Culmley Cottage, and Culmley House2 02/0513ST03101150Tiverton Junction, Industrial Processing Willand3 02/0549ST01000440Champerhaies Farm, Agriculture								
SURFACE WATER ABSTRACTION SITES (10000.0 - 99999999.9 cubic metres per day)102/1918ST06801240The Old Mill, ColdharbourPrivate: Amenity Leat Broadclyst202/1924SS98000100Silverton Mill, BroadclystPrivate: Amenity Leat Broadclyst302/1925SS97800100Silverton Mill, BroadclystIndustrial Processing/Cooling MiscellaneousGROUND WATER ABSTRACTION SITES (20.0 - 999.9 cubic metres per day)Agriculture Culmley Cottage, Arisel Cottage, and Culmley House202/0513ST03101150Tiverton Junction, Industrial Processing Willand302/0549ST01000440Champerhaies Farm, Agriculture	6	02/2341	ST04501040		Pisciculture			
<pre>(10000.0 - 99999999.9 cubic metres per day) 1 02/1918 ST06801240 The Old Mill, Private: Amenity Leat Coldharbour 2 02/1924 SS98000100 Silverton Mill, Private: Amenity Leat Broadclyst 3 02/1925 SS97800100 Silverton Mill, Industrial Processing/Cooling Broadclyst Miscellaneous GROUND WATER ABSTRACTION SITES (20.0 - 999.9 cubic metres per day) 1 02/0106 SX93909760 Bridge Farm, Agriculture Culmley Cottage, Private: Domestic Vistella Cottage, and Culmley House 2 02/0513 ST03101150 Tiverton Junction,Industrial Processing 3 02/0549 ST01000440 Champerhaies Farm,Agriculture</pre>				Willand				
<pre>(10000.0 - 99999999.9 cubic metres per day) 1 02/1918 ST06801240 The Old Mill, Private: Amenity Leat Coldharbour 2 02/1924 SS98000100 Silverton Mill, Private: Amenity Leat Broadclyst 3 02/1925 SS97800100 Silverton Mill, Industrial Processing/Cooling Broadclyst Miscellaneous GROUND WATER ABSTRACTION SITES (20.0 - 999.9 cubic metres per day) 1 02/0106 SX93909760 Bridge Farm, Agriculture Culmley Cottage, Private: Domestic Vistella Cottage, and Culmley House 2 02/0513 ST03101150 Tiverton Junction,Industrial Processing 3 02/0549 ST01000440 Champerhaies Farm,Agriculture</pre>								
<ol> <li>02/1918 ST06801240 The Old Mill, Private: Amenity Leat Coldharbour</li> <li>02/1924 SS98000100 Silverton Mill, Private: Amenity Leat Broadclyst</li> <li>02/1925 SS97800100 Silverton Mill, Industrial Processing/Cooling Broadclyst Miscellaneous</li> <li>GROUND WATER ABSTRACTION SITES (20.0 - 999.9 cubic metres per day)</li> <li>02/0106 SX93909760 Bridge Farm, Agriculture Culmley Cottage, Private: Domestic Vistella Cottage, and Culmley House</li> <li>02/0513 ST03101150 Tiverton Junction, Industrial Processing Willand Miscellaneous</li> <li>02/0549 ST01000440 Champerhaies Farm, Agriculture</li> </ol>								
<ol> <li>02/1918 ST06801240 The Old Mill, Private: Amenity Leat Coldharbour</li> <li>02/1924 SS98000100 Silverton Mill, Private: Amenity Leat Broadclyst</li> <li>02/1925 SS97800100 Silverton Mill, Industrial Processing/Cooling Broadclyst Miscellaneous</li> <li>GROUND WATER ABSTRACTION SITES (20.0 - 999.9 cubic metres per day)</li> <li>02/0106 SX93909760 Bridge Farm, Agriculture Culmley Cottage, Private: Domestic Vistella Cottage, and Culmley House</li> <li>02/0513 ST03101150 Tiverton Junction, Industrial Processing Willand Miscellaneous</li> <li>02/0549 ST01000440 Champerhaies Farm, Agriculture</li> </ol>	(10	000.0 - 99999	9999.9 cubic	metres per day)				
Coldharbour 2 02/1924 SS98000100 Silverton Mill, Private: Amenity Leat Broadclyst 3 02/1925 SS97800100 Silverton Mill, Industrial Processing/Cooling Broadclyst Miscellaneous GROUND WATER ABSTRACTION SITES (20.0 - 999.9 cubic metres per day) 1 02/0106 SX93909760 Bridge Farm, Agriculture Culmley Cottage, Private: Domestic Vistella Cottage, and Culmley House 2 02/0513 ST03101150 Tiverton Junction, Industrial Processing Willand Miscellaneous 3 02/0549 ST01000440 Champerhaies Farm, Agriculture		02/1918	ST06801240	The Old Mill,	Private: Amenity Leat			
2 02/1924 SS98000100 Silverton Mill, Private: Amenity Leat Broadclyst 3 02/1925 SS97800100 Silverton Mill, Industrial Processing/Cooling Broadclyst Miscellaneous GROUND WATER ABSTRACTION SITES (20.0 - 999.9 cubic metres per day) 1 02/0106 SX93909760 Bridge Farm, Agriculture Culmley Cottage, Private: Domestic Vistella Cottage, and Culmley House 2 02/0513 ST03101150 Tiverton Junction, Industrial Processing Willand Miscellaneous 3 02/0549 ST01000440 Champerhaies Farm, Agriculture		•			·····			
<ul> <li>Broadclyst</li> <li>3 02/1925 SS97800100 Silverton Mill, Industrial Processing/Cooling Broadclyst Miscellaneous</li> <li>GROUND WATER ABSTRACTION SITES (20.0 - 999.9 cubic metres per day)</li> <li>1 02/0106 SX93909760 Bridge Farm, Agriculture Culmley Cottage, Private: Domestic Vistella Cottage, and Culmley House</li> <li>2 02/0513 ST03101150 Tiverton Junction, Industrial Processing Willand Miscellaneous</li> <li>3 02/0549 ST01000440 Champerhaies Farm, Agriculture</li> </ul>	2	02/1924	SS98000100		Private: Amenity Leat			
<ul> <li>3 02/1925 SS97800100 Silverton Mill, Industrial Processing/Cooling Broadclyst Miscellaneous</li> <li>GROUND WATER ABSTRACTION SITES (20.0 - 999.9 cubic metres per day)</li> <li>1 02/0106 SX93909760 Bridge Farm, Agriculture Culmley Cottage, Private: Domestic Vistella Cottage, and Culmley House</li> <li>2 02/0513 ST03101150 Tiverton Junction, Industrial Processing Willand Miscellaneous</li> <li>3 02/0549 ST01000440 Champerhaies Farm, Agriculture</li> </ul>								
Broadclyst Miscellaneous GROUND WATER ABSTRACTION SITES (20.0 - 999.9 cubic metres per day) 1 02/0106 SX93909760 Bridge Farm, Agriculture Culmley Cottage, Private: Domestic Vistella Cottage, and Culmley House 2 02/0513 ST03101150 Tiverton Junction, Industrial Processing Willand Miscellaneous 3 02/0549 ST01000440 Champerhaies Farm, Agriculture	3	02/1925	SS97800100		Industrial Processing/Cooling			
GROUND WATER ABSTRACTION SITES (20.0 - 999.9 cubic metres per day) 1 02/0106 SX93909760 Bridge Farm, Agriculture Culmley Cottage, Private: Domestic Vistella Cottage, and Culmley House 2 02/0513 ST03101150 Tiverton Junction, Industrial Processing Willand Miscellaneous 3 02/0549 ST01000440 Champerhaies Farm, Agriculture	-	,		•				
<pre>(20.0 - 999.9 cubic metres per day) 1 02/0106 SX93909760 Bridge Farm, Agriculture Culmley Cottage, Private: Domestic Vistella Cottage, and Culmley House 2 02/0513 ST03101150 Tiverton Junction, Industrial Processing Willand Miscellaneous 3 02/0549 ST01000440 Champerhaies Farm, Agriculture</pre>								
<pre>(20.0 - 999.9 cubic metres per day) 1 02/0106 SX93909760 Bridge Farm, Agriculture Culmley Cottage, Private: Domestic Vistella Cottage, and Culmley House 2 02/0513 ST03101150 Tiverton Junction, Industrial Processing Willand Miscellaneous 3 02/0549 ST01000440 Champerhaies Farm, Agriculture</pre>	GRO	CROUND WATER ABSTRACTION STUES						
102/0106SX93909760Bridge Farm, Culmley Cottage, Vistella Cottage, and Culmley HouseAgriculture202/0513ST03101150Tiverton Junction, Industrial Processing WillandMiscellaneous302/0549ST01000440Champerhaies Farm, Agriculture								
Culmley Cottage, Private: Domestic Vistella Cottage, and Culmley House 2 02/0513 ST03101150 Tiverton Junction, Industrial Processing Willand Miscellaneous 3 02/0549 ST01000440 Champerhaies Farm, Agriculture					Agriculture			
Vistella Cottage, and Culmley House 2 02/0513 ST03101150 Tiverton Junction, Industrial Processing Willand Miscellaneous 3 02/0549 ST01000440 Champerhaies Farm, Agriculture	-	02/0100	5733303100					
and Culmley House 2 02/0513 ST03101150 Tiverton Junction, Industrial Processing Willand Miscellaneous 3 02/0549 ST01000440 Champerhaies Farm, Agriculture								
2 02/0513 ST03101150 Tiverton Junction, Industrial Processing Willand Miscellaneous 3 02/0549 ST01000440 Champerhaies Farm, Agriculture								
Willand Miscellaneous 3 02/0549 ST01000440 Champerhaies Farm,Agriculture		02/0512	Cm02101150	minester Turchi-	Teduckais Decostor			
3 02/0549 ST01000440 Champerhaies Farm, Agriculture	4	02/0513	2103101120	Tiverton Junction	, industrial processing			
			amo1 0 0 0 4 4 0					
Bradninch	3	02/0549	STU1000440		,Agriculture			
				Bradninch				

CULM CATCHMENT 5C (cont)

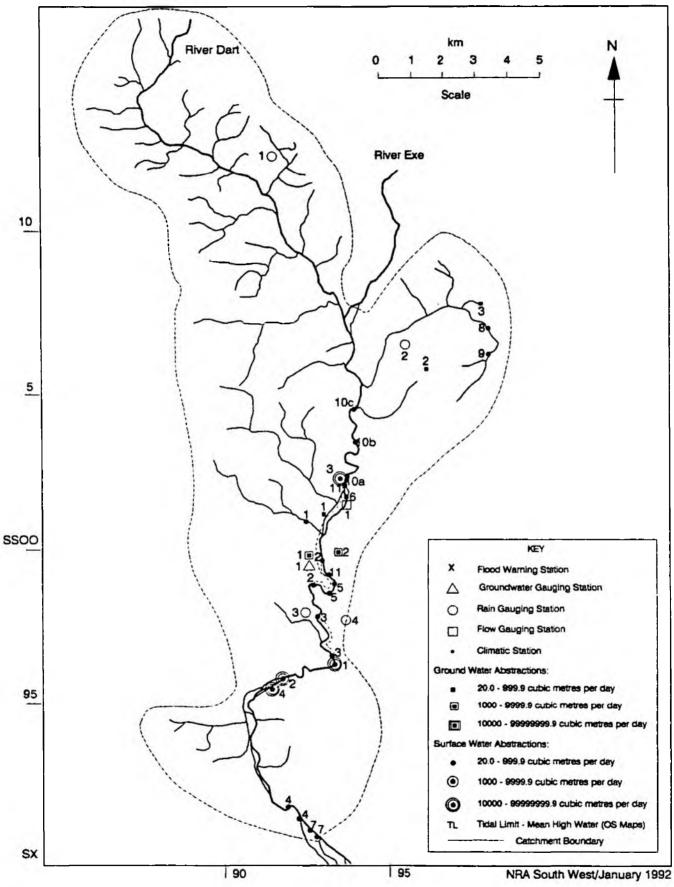
	NO	REFERENCE	NGR	LOCATION	ADDITIONAL DETAILS
		UND WATER AB			
		.0 - 999.9 ci			
	4	02/0690	SS99600210	Exdon Limited, Hele Road, Broadclyst	Industrial Processing: Food & Drink
	5	02/0711	ST02800720	East Culm Farm, Cullompton	Agriculture
	6	02/0763	ST11100770	Westcott Farm, Sheldon	Agriculture
	7	02/0799	ST00200600	Colebrooke Court, Colebrooke Lane, Cullompton	Agriculture
	8	02/0891	ST05800870	Wressing Farm &	Agriculture Private : Domestic
	9	02/0999	ST09400670	The Cabin, Orway, Kentisbeare	Agriculture
	10	02/1130	5596801080	Gogwell Farm and Rhode Farm,	Agriculture Private: Domestic
-	11-	02/1258	SS99600520	Tiverton Gingerland Farm,	Agriculture
		02/1258	SS99300520	Bradninch	Agriculture
-	12	02/1722	ST07400810		Acriculture
	12	02/1/22	510/400010	Moneysland, Kentisbeare	Agriculture
	13	02/1898	cm10101200		Spray Irrigation (Summer) Wessex Water PLC
	12	02/1090	ST19101390	•	Wessex water PLC
	14	02/1980	5702001110	Stapley	Barioulturo
	14	02/1900	ST02701110	Lloyd Maunder Ltd, Wost Burnrow Farm	
			5102/01110		,Industrial Processing/Cooling Private: Domestic
-				Bagster Cottage	rivate. Domestic
_	15a	02/1989	SS99100090	Killerton Estate,	Agriculture
		02/1989	SS99300060	Broadclyst	Private: Domestic
		02/1989	ST00400100	Diouderyse	IIIVALE. DOMESCIC
	154	02/1989	ST00700100		
	16	02/2120	ST00701330	Abbotshood Farm	Agriculture
	10	02/2120	5100/01550	and Scout Hut,	Private: Miscellaneous
-				Halberton	Spray Irrigation (Summer)
_	17	02/2123	ST06701170	Gaddon Farm,	Spray Irrigation (Summer)
	± /	02/2125	0100/011/0	Uffculme	opidy illigation (bundler)
	18	02/2130	ST06201480		Spray Irrigation (Summer)
	19	02/2169	ST12800600	Westerhope Pig and Poultry Unit, West Hill, Dunkeswell	
	20	02/2176	ST07100940		Spray Irrigation (Summer)
	21	02/2177	ST04200990	Skinners Farm, Bradfield, Uffculme	Spray Irrigation (Summer) Agriculture
	22	02/2181	ST07200880	Endicotts, Higher Pirzwell Fa Kentisbeare	Spray Irrigation (Summer) arm,

NRA South West/January 1992

CULM CATCHMENT 5C (cont)

NO	REFERENCE	NGR	LOCATION	ADDITIONAL DETAILS
GRO	UND WATER AB	STRACTION SI	TES	
		ubic metres		
23	02/2192	SX94609780	Huxham Barton,	Spray Irrigation (Summer)
			Huxham, Exeter	Agriculture
24	02/2198	<b>ss</b> 97000200	Silverton Park	Spray Irrigation (Summer)
			Farm, Silverton	
25	02/2233	ST05301200	Langlands, Uffculme Road, Halberton	Agriculture
26	02/2241	ST07900720	Orway Porch Farm, Kentisbeare,	Agriculture
	00 /0057	G=07200020	Cullompton	
27	02/2257	ST07200830	Warren Farm,	Spray Irrigation (Summer)
28	00 /0071	ST07100830	Kentisbeare	Teduchaisi Drococcies. Ouserwise
29	02/2271 02/2274	ST06401740 SS98800740	Westleigh Quarry	Industrial Processing:Quarrying
49	02/22/4	5598800740	Hayne Oak, Cullompton	Spray Irrigation (Summer)
30	02/2312	ST04401560	Poultry Unit,	Agriculture
			Huntland Hill, Burlescombe	Industrial Processing:Welfare
31	02/2242	ST09400670	Orway Farm	Agriculture
• -	/		Kentisbeare	Industrial Processing:Misc
			Cullompton	Private: Domestic
32	02/2344	SS99001340		bSpray Irrigation (Summer)
GRO	UND WATER AB	STRACTION SI	TES	
		9 cubic metro		
1	02/1881	ST11300700-	Sheldon Springs	South West Water PLC
		ST12600830	j-	
2	02/1899	ST18301710	Forches Corner	Wessex Water PLC
			Adit, Pitminster	
3a	02/1959	SS99000280		,Industrial Processing:Misc
3Ь	02/1959	SS99100270	Bradninch -	-
3c	02/1959	SS99300260		
4	02/1980	ST02901110	West Burnrew Farm	,Agriculture; Industrial
		ST02701110		Processing/Cooling/Food and
			Bugster Cottage	Drink: Private:Domestic

## **River Exe 5D**

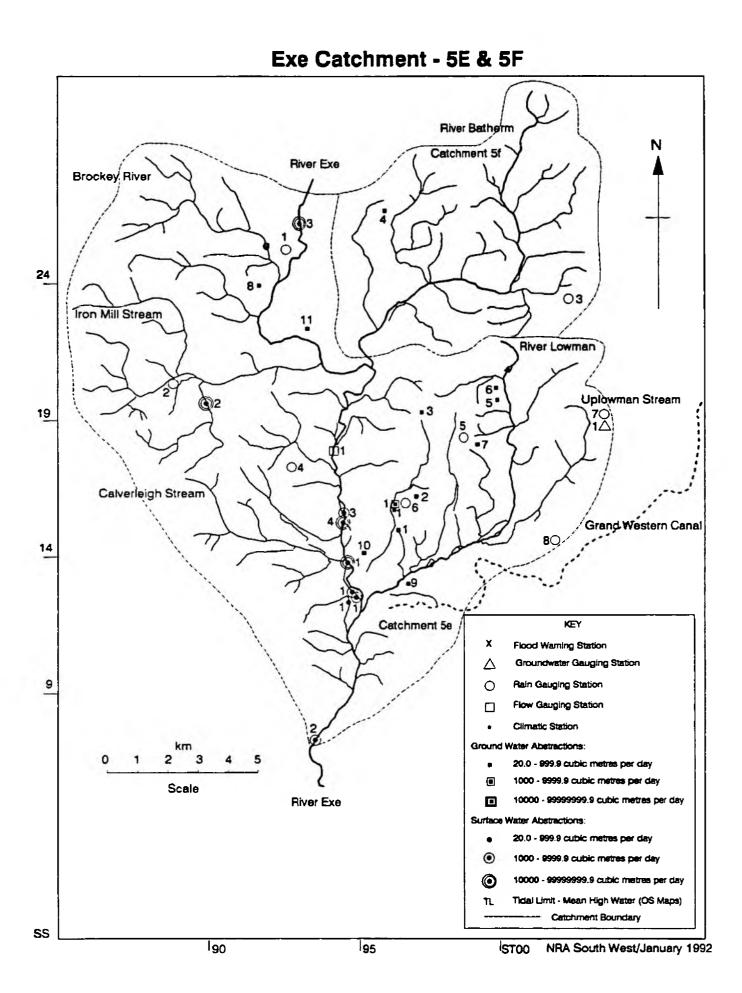


. . . EXE CATCHMENT 5D NO LOCATION ADDITIONAL DETAILS REFERENCE NGR RAIN GAUGING STATIONS Withleigh Nurseries 1 RF357661 **\$\$91441265** 2 **RF357822** SS95300680 Dorweeke, Bickleigh 3 **RF357959** SX92809820 Brampford Speke CD ۵ RF357960 SX93609810 Oakhay Barton, Stoke Canon FLOW GAUGING STATIONS (SURFACE) 1 SS90F011 SS93600160 Thorverton GROUNDWATER GAUGING STATIONS SX99G048 SX92879938 Brampford Speke 1 SURFACE WATER ABSTRACTION SITES (20.0 - 999.9 cubic metres per day)Spray Irrigation (Summer) 02/1686 SS92800070 1 Fortescue Farm, Thorverton SX92709900- Fortescue Farm, 2 Spray Irrigation (Summer) 02/1687 SX92909970 Thorverton 3 SX93009830- Oakhay Barton, Spray Irrigation (Summer) 02/1695 Stoke Canon SX93009710 SX92509150- Belle Isle NurserySpray Irrigation (Summer) 4 02/1708 SX92809120 Weirfield Path, Exeter 5 02/1769 SX93409890- Burrow Farm, Spray Irrigation (Summer) SX93309880 Stoke Canon 6 SS93500170 The Mills, Industrial Processing: Misc 02/1928 Thorverton SX93109080- Dukes Meadow 7 02/1996 Spray Irrigation (Summer) SX93509050 Off Salmon Pool Lane Exeter Honey Park, 8 SS98000730 Spray Irrigation (Winter) 02/2113 Cullompton 9 Pisciculture 02/2133 \$\$98400620 Stout Farm, Bradninch 10a 02/2229 SS93600230- Pale Farm, Spray Irrigation (Summer) SS93600190 02/2229 Rewe 10b 02/2229 SS94000350 10c 02/2229 SS94000450 11 02/2264 SX93009940- Netherexe Barton, Spray Irrigation (Summer) SX93600190 Rewe SURFACE WATER ABSTRACTION SITES (10000.0 - 99999999.9 cubic metres per day) 02/1861 SX93109700 North Bridge Intake South West Water PLC 1 02/2019 SX93109700- North Bridge Intake SX93009710 SX91709620 2 02/1923 Pynes Waterworks, Private: Hydrogeneration and Upton Pyne Amenity 3 02/1927 SS93500190 The Mills, Industrial Processing: Water Thorverton Power ۵ 02/2101 SX91309590 Pynes Leat South West Water PLC

EXE CATCHMENT 5D (cont)

•

NO	REFERENCE	NGR	LOCATION	ADDITIONAL DETAILS
		STRACTION SI		
(20	•.0 − 999.9 c	ubic metres	per day)	
1	02/2350		Yellowford Farm Thorverton	Agriculture
2	02/2164	SS96200570	Southcombe Farm	Agriculture
			and six dwellings Silverton	, Private: Domestic
3	02/2327	SS97800780	Honey Park,	Agriculture
			Cullompton	-
GRC	UND WATER AB	STRACTION SI	TES - 21/08/91	
(10	00.0 - 9999.	9 cubic metr	es per day)	
1	02/1825	SX92809930	Brampford Speke,	South West Water PLC
			Boreĥole	
2	02/1863	<b>SX94009950</b>	Stoke Canon, Borehole	South West Water PLC



EXE CATCHMENT 5E & 5F NO REFERENCE NGR LOCATION ADDITIONAL DETAILS RAIN GAUGING STATIONS Exbridge **RF356650** SS93002430 Bellbrook, Oakford RF356836 2 SS89602018 3 RF356984 ST02202300 Clayhanger 4 **RF357205** SS92801710 Pylemore 5 RF357435 SS99001800 Huntsham RF357522 6 SS96601520 Allers Water Works RF358550 ST04101950 Hockworthy House 7 8 RF358680 ST03401440 Sampford Peverell FLOW GAUGING STATIONS (SURFACE) SS91F008 SS94301780 Flood Warning Station Stoodleigh 1 GROUNDWATER GAUGING STATIONS ST01G010 ST04401914 Waterslade Hockworthy 1 SURFACE WATER ABSTRACTION SITES (20.0 - 999.9 cubic metres per day)Westexe RecreationPrivate: Miscellaneous 02/1955 SS94801260 Ground, Tiverton SURFACE WATER ABSTRACTION SITES (1000.0 - 9999.9 cubic metres per day) SS95001290- John Heathcoat, 02/1907 Industrial Processing/Cooling 1 Miscellaneous SS95101270 Tiverton 2 02/2070 SS94000770 Bickleigh Mill **Private: Water Power** Leat, Bickleigh 3 02/2342 SS94801520 Bolham Leat Private: Amenity Leat Tiverton SURFACE WATER ABSTRACTION SITES (10000.0 - 99999999.9 cubic metres per day) SS94901380 John Heathcoat, Industrial Processing: Water 02/1906 1 Tiverton Power 2 SS89901970 Private: Water Power 02/2221 Aldridge Mill Cottage, Stoodleigh, Tiverton Exbridge, SS93302490 South West Water PLC 3 02/2259 Brushford 4 02/2336 SS94801530 Bolham Pump House, South West Water PLC Bolham GROUND WATER ABSTRACTION SITES (20.0 - 999.9 cubic metres per day)02/0143 SS96601480 Chettiscombe Farm, Agriculture 1 Tiverton 2 02/0702 SS97001630 Knightshayes Estate, Agriculture Tiverton **Private:** Domestic 3 02/0965 SS97301920 Overdale and 12 Agriculture other properties, Private: Domestic/Schools/ Tiverton Charities/Sports SS96702640 4 02/1270 Morebath Manor, Agriculture Layton Farm, Private: Domestic Keens Farm, and 15 dwellings

NRA South West/January 1992

-

EXE CATCHMENT 5E & 5F (cont)

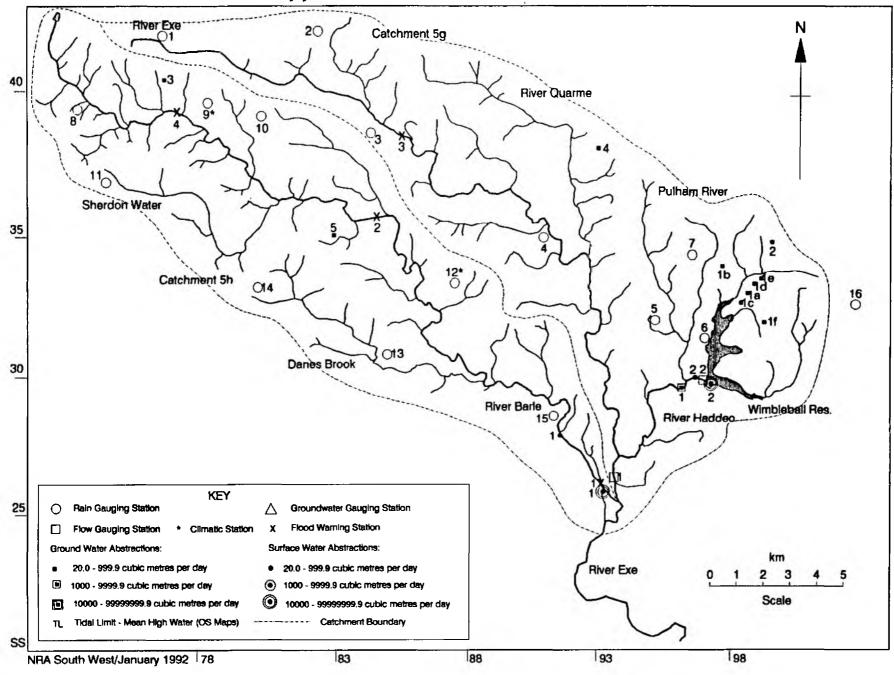
.

NO	REFERENCE	NGR	LOCATION	ADDITIONAL DETAILS					
	GROUND WATER ABSTRACTION SITES (20.0 - 999.9 cubic metres per day)								
5	02/1455	ST00001960		Nari aultura					
2	02/1455	210001300		Agriculture					
			Estate, Tiverton						
6	02/1464	<b>SS99902040</b>	The Huntsham	Agriculture					
			Estate, Tiverton	Private: Domestc					
7	02/1935	SS99401790	Highwoods Farm,	Agriculture					
1	,	SS99601780							
8	02/1941		Hele Manor,	Agriculture					
•	02/1941	5591602390		Agriculture					
9	02/2212	SS96801300							
		SS96701300	Group, Blundells	Food & Drink					
			Road						
10	02/2258	SS95101410	Rix Farm,	Agriculture					
			Tiverton	Spray Irrigation (Summer)					
11	02/2282	SS93102200		Private: Domestic					
ΤT	02/2202	5595102200	11 domestic						
			properties, Stabl	eAgriculture					
			Cottage, Wonham						
			Barton and Wonham						
			Kiln Cottage, Bam						
			Millin Coccuye, Dum	.h.e					
<b>C</b> DC									

GROUND WATER ABSTRACTION SITES (1000.0 - 9999.9 cubic metres per day) 1 02/0083 SS96601520 Aller Springs South West Water PLC

. .

# Upper Exe & Barle Catchments 5G & 5H




#### UPPER EXE AND BARLE CATCHMENT 5G & 5H

NO REFERENCE NGR LOCATION ADDITIONAL DETAILS RAIN GAUGING STATIONS RF355568 SS76304170 Blackpitts Gate 2 RF355612 SS82204180 Wellshead 3 RF355639 SS84303840 Exford. Lower Thorne 4 RF355735 SS90603480 Winsford 5 RF355871 SS94103190 Brompton Regis Gutt 6 RF356012 SS96803100 Brompton Regis H Fm. 7 **RF356081** SS96103380 Exton Leigh Farm RF356172 A SS73203950 L Great Vincombe 9\* Simonsbath White Rk Climate Station **RF356229** SS78303940 10 RF356262 SS79703920 Honeymead Kinsford Gate 11 **RF356283** SS74503660 Hawkridge Liscombe Climate Station 12\* RF356466 SS87703270 13 **RF356475** SS84903130 Hawkridge Withypool 14 RF356500 SS79403320 Sandyway Border Fm RF356617 15 SS91202800 Dulverton Exmoor H 16 RF397758 ST02203440 Brendon Hill FLOW GAUGING STATIONS (SURFACE) SS93502600 1 SS92F014 Pixton River Exe Flood Warning Station 2 SS92F053 SS96502930 Wimbleball Flood Warning Station FLOOD WARNING STATIONS 128 SS92702580 Brushford 1 2 127 SS84603540 Withypool 3 121 SS85403840 Exford 126 SS77103900 Simonsbath SURFACE WATER ABSTRACTION SITES (20.0 - 999.9 cubic metres per day) 02/1868 SS91202770 The Laundry 1 8 Chapel Street, Industrial Processing: Misc Dulverton. 2 02/1770 SS95703000 Hillcombe House Spray Irrigation (Summer & Brompton Regis Winter) Dulverton SURFACE WATER ABSTRACTION SITES (10000.0 - 99999999.9 cubic metres per day) 02/1950 SS93002550 Exe Vale Fisheries Exebridge Pisciculture Dulverton 2 02/2021 SS96502930 Wimbleball Reservoir Wessex Water PLC GROUND WATER ABSTRACTION SITES (20.0 - 999.9 cubic metres per day) a SS98703240 02/0928 Cophole Farm, **b** ss97503330 Brompton Regis c SS97603330 Dulverton Agriculture d ss98303230 Private : e SS98903260 Holiday/Recreation/Hotels f SS99103270 g SS98903170 02/1326 SS99403450 Eastcott Farm Withiel Florey Agriculture Minehead Private : Domestic

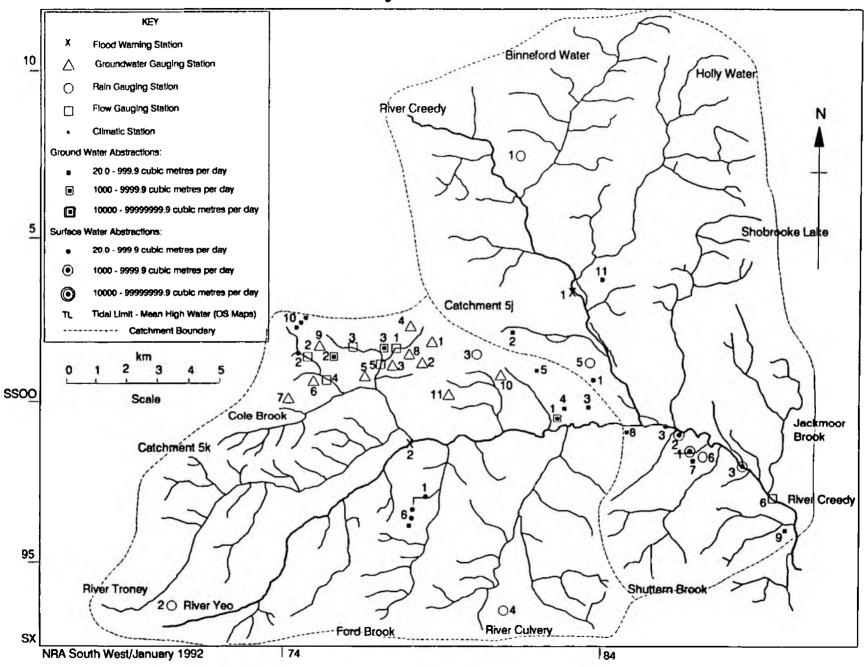
UPPER EXE AND BARLE CATCHMENT 5G & 5H (cont)

ADDITIONAL DETAILS NO REFERENCE NGR LOCATION **GROUND WATER ABSTRACTION SITES** (20.0 - 999.9 cubic metres per day)3 02/1643 SS76704050 Simonsbath Barton Simonsbath Agriculture + 11 other properties Private : Domestic 4 02/1895 Wheddon Cross, SS92803830 Cutcombe Wessex Water PLC 5 02/1901 SS82803450 Withypool Springs Wessex Water PLC **GROUND WATER ABSTRACTION SITES** (1000.0 - 9999.9 cubic metres per day) 02/2302 SS95902910 Hartford Fish Farm 1 Huntsham Pisciculture

NRA South West/January 1992



# Yeo & Creedy Catchments 5J & 5K

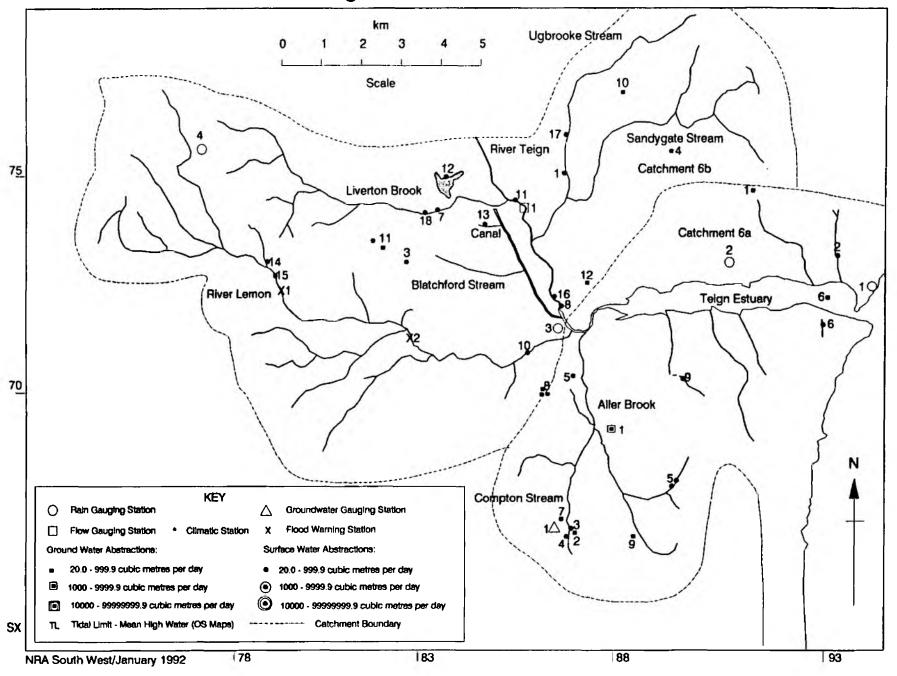


#### YEO AND CREEDY CATCHMENT 5J & 5K

	NO	REFERENCE	NGR	LOCATION	ADDITIONAL DETAILS
	DATA	N GAUGING ST	******		
	1	DE250171	SSR1000740	Kennerleigh	
	2	RF359171 RF359424 RF359725 RF359818	SX72709440		1
	2	RF350725	SS80500140		-
	3 4	RF359818	SX80939319		
-	5	RF359867	SS83070073	Crediton	
	6		SX87709820		. F.
	·				
	GROL	INDWATER GAU	GING STATION	5	
	1	SS70G001	SS78090165	Tapps Farm Knowle	
	2	SS70G002	SS78190143		
	2 3	SS70G003	SS77620142		
	4	SS70G004	SS78300210		
	5	SS70G004 SS70G006 SS70G008	SS77280106	Buttisfar Farm	
	5 6	SS70G008	SS75510087	Buttisfar Farm Ford	
	7	SS70G009	SS74370017	Landsend Barton	
_	8	SS70G010	SS78300145	Mitchells Well	
	9	SS70G043	SS75670157	Coleford Production	on
	10	SS80G002	SS82480089	George Hill Middle Hollacombe	
	11	SS80G019	SS80040027	Middle Hollacombe	
			ATIONS (SURF)		
_	1	SS70F062	SS77500154	Knowle	
	2	SS70F063	SS75150139	Paschoe Farm Broomhill	
	3	SS70F064	SS76350190		
	4	SS70F065	SS75590090	Ford	
	5	SS70F063 SS70F064 SS70F065 SS70F066 SX99F052	SS77200080		
	6	SX99F052	SX90109670	Cowley River Cree	dy Flood Warning
		DD WARNING S			
	1	144		Upton Hellions	
	2	142	SX78409990	Yeoford	
	CUD	TACE WATER A	BSTRACTION S	TREC	
_			ubic metres j		
	1	02/1697	SX78609650	Langridge,	Spray Irrigation (Summer)
	+	02/109/	-SX79009660		spray ringacion (summer)
			-37/3003000	Crediton	
	2	02/1822	\$\$74500150	Paschoe Est	
	L	02/1022		Clannaborough, &	Spray Irrigation (Summer)
-			00, 5200100	Colebrooke Bow	opray introduction (bananci,
	3	02/2253	SX86609910		
	5			Farm & Dunscombe	Spray Irrigation (Summer)
			011000000000000000000000000000000000000	Farm Lands.	opidy inigación (banador,
	SURF	ACE WATER A	BSTRACTION S	ITES	
			9 cubic metre		
	1	02/1854	SX87509830	Home Farm,	Spray Irrigation (Summer)
	1			Newton St Cyres	
	2	02/1855	SX86809900	Home Farm,	Private : Amenity Leat
		, ·		Newton St Cyres	
	3	02/2109	SX89609750	Higher Marsh	
				Trout Lake,	Pisciculture
				Newton St Cyres.	

YEO	AND CREEDY C	CATCHMENT 5J	& 5K (cont)	
NO	REFERENCE	NGR	LOCATION	ADDITIONAL DETAILS
	JND WATER ABS			
	.0 - 999.9 cu			
1	02/0505		Premises of Expre	
		-5583770027		Industrial Processing :
			Church Lane, Crediton	Food and Drink
2	02/0754	SS81200200	Aller Barton Farm	
-	02/0/01	0001000200	Sandford	Agriculture
3	02/1099	SX84409940	C Shippam Ltd,	
	·		Station Yard,	Food & Drink
			Crediton	014
4	02/1251	SX83809950	Downes Home Farm,	
			Crediton, & Wells	
			Park Farm, & Down	
5	02/1720	6603300030	Lodge, Garden Cot	
3	02/1738	\$\$83300030	Newcombes meadow, Crediton.	Private : Miscellaneous Spray Irrigation (Summer)
6	02/2068	SX78409610	Langridge,	spray fillgacion (Summer)
Ŭ	02/2000	SX78409600	Yeoford,	Spray Irrigation (Summer)
		SX78609580	Crediton.	opraj zerzyaczon (banancz)
7	02/2125	SX87609810	East Woodley Farm	Agriculture
			Newton St Cyres,	-
			& West Woodley Fa	rm
			& Home Farm &	
0	02/2127	GW0 4700000	Cartaway Farm	Conner Indiantica (Current)
8	02/2127	SX84709900 SX84709880		Spray Irrigation (Summer)
		5804/09000	Hookway, Crediton	
9	02/2251	SX90409600	Bernaville	Spray Irrigation (Summer)
2	02/2201		Nurseries	Agriculture
			Upton Pyne	
10	02/2269	SS74800260	Clannaborough	
		SS75100240	Barton	Spray Irrigation (Summer)
		SS74300230	Clannaborough.	
11	02/2309	SS84600380	Bremridge Farm	Agriculture
			East Village & Bremvilla	Private : Domestic
			Bremvilla	
GRO	UND WATER AB	STRACTION ST	TES	
	00.0 - 9999.			
i	02/1894		Uton Borehole	South West Water PLC
		SS75600150	Coleford Borehole	South West Water PLC
		SS75600160		
		SS75900140	_ • · · ·	
3	02/2332	SS77600140	Knowle Borehole	South West Water PLC

# Teign Catchment 6A & 6B



TEI	GN CATCHMENT	6A & 6B		
NO	REFERENCE	NGR	LOCATION	ADDITIONAL DETAILS
RAI	N GAUGING ST	ATIONS		
1	RF360906	SX94107280	Teignmouth, Den G	dns
3	RF362840 RF362725	SX86207162	Newton Abbot	
4	RF362295	SX77307630	Ilsington	
			_	
-	UNDWATER GAU			
1	SX86G024	SX86146720	Stoneycombe Quarr	У У
FLO	W GAUGING ST	ATIONS (SURF	ACE)	
1	SX87F051			Flood Warning Station
				•
	OD WARNING S			
1	111	SX79507250		
2	112	SX82607170	Holbeam (key O/S)	
GRO	UND WATER AB	STRACTION SI	TES	
	.0 - 999.9 c			
1	03/0003	SX91407480	Teignmouth Golf C	ourse Spray Irrigation
			Club House,	Private :
			Bishopsteignton	Sports Establishments
2	03/0024	SX86306730		
			Kingskerswell,	
÷.			Newton Abbot	Quarrying
3	03/0067	SX82807320		
			College,	Agriculture
1.1			Newton Abbot.	
4	03/0131	SX88407280		Agriculture
			Kingsteignton	Private: Holiday/Recreation
	00 /01 / T		Newton Abbot.	
5	03/0147	SX87107050		Private: Sports Establishments
			Recreation Ground	,
		awaaaaaaaa	Newton Abbot.	A white the state of the state
6	03/0605	SX93207370	Mylor Borehole	South West Water PLC
7	03/0691	SX86106720	Stoneycombe Quarr	
			Kingskerswell.	Industrial Processing :
•	02/0602	EV06207010	Newton Abbot	Quarrying
8	03/0693	SX86307010		s Industrial Processing: Misc
		SX86507010	Galdens and Roads	.Spray Irrigation (Summer)
9	02/0722	SX86107020	Vorguall Cardona	Correct Trainstion (Correct)
9	03/0723	SX88706650	Newton Road	Spray Irrigation (Summer)
10	03/0742	0V00007670	Torquay Noll Form	
10	03/0/42	SX88007670	Well Farm, Idoford	Corow Trainstion (Current)
1 1	02/0700	CV02007420	Ideford.	Spray Irrigation (Summer)
11	03/0799	SX82007420 SX82107400	Lands at	Pisciculture
		3A0210/400	Trago Mills, Ilsington	risciculture
12	03/0820	<b>sx</b> 87307350		Drivate. Water Bottling
14	03/0020	3401301330	Higher Mill, Crossley Moor Roa	Private: Water Bottling A
			Kingsteignton	u,
			ATHYSCETYNCON	

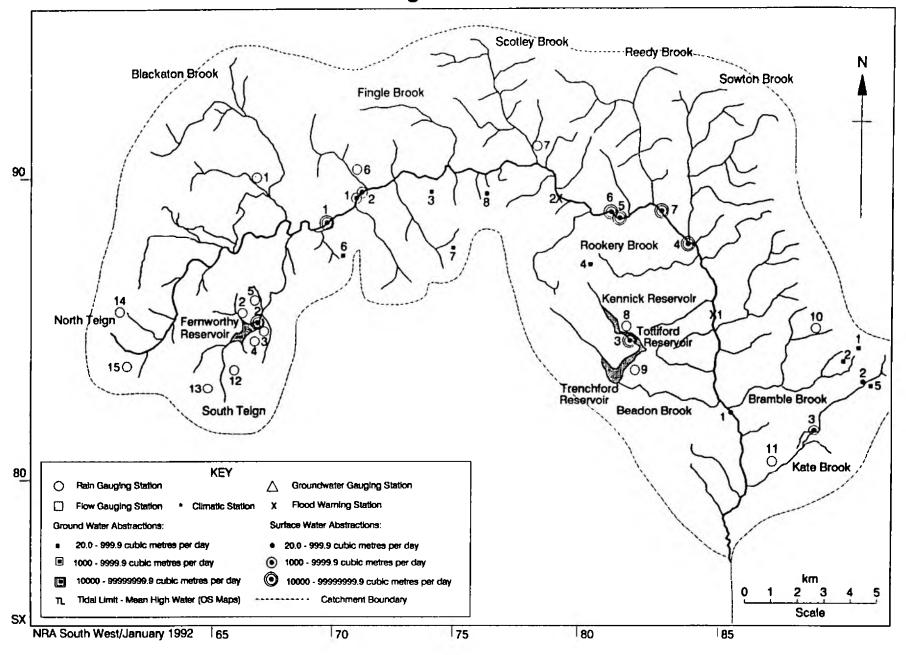
NRA South West/January 1992

TEI	GN CATCHMENT	6A & 6B (co	nt)	
NO	REFERENCE	NGR	LOCATION	ADDITIONAL DETAILS
	UND WATER AB			
1	00.0 - 9999. 03/0047	SX87606950	Royal Aller Quarry Newton Abbot	y Industrial Processing : Quarrying
	FACE WATER A			
	.0 - 999.9 c			
1	03/0010	SX86407590	Kingsteignton	Industrial Processing : Quarrying
2	03/0017	SX93307330		ict
3	03 (0035	CY06406720		Private : Miscellaneous
3	03/0025	SX86406720	Stoneycombe Quarry	
				Industrial Processing : Quarrying
4	03/0026	SX85606680	Stoneycombe Quarry	Quarrying 7.
	03/0020	570200000	Kingskerswell	Industrial Processing :
				Quarrying
5	03/0499	SX89206790		Spray Irrigation (Summer)
	•	SX89406780	Coffinswell	
6	03/0500	<b>SX91907180</b>	Longmeadow Farm	
				Spray Irrigation (Summer)
			Shaldon, Teignmout	
7	03/0523	SX83207440		Spray Irrigation (Summer)
			Bovey Road,	
			Newton Abbot	
8	03/0534	SX86607210	Newton Abbot Raced	
9	03/0553	SX89507030	Newton Abbot. Bonds Lawn,	Spray Irrigation (Summer)
3	03/0353	5869507050		Spray Irrigation (Summer)
			Newton Abbot.	Spray Illigación (Sammer)
10	03/0600	<b>sx8</b> 5407120		Private : Miscellaneous
	,		Newton Abbot, &	
			Bakers Park.	
11	03/0617	SX85207480	Preston Manor Clay	7
	-		Works,	Industrial Processing :
			Bovey Tracey.	Quarrying
12	03/0620	SX83507510	Preston Manor Clay	
			Works,	Industrial Processing :
• ~	02/0622	awo 4707200		Quarrying
13	03/0622	SX84707380	Preston Manor Clay	
			Works, Rouge Wragow	Industrial Processing :
14	03/0695	<b>s</b> x79007330	Bovey Tracey. Yeo Farm,	Quarrying Spray Irrigation (Winter)
T. J.		5713VV133V	Bickington,	optay itrigation (minter)
			Newton Abbot.	
15	03/0696	SX79207290	Yeo Farm,	Spray Irrigation (Winter)
			Bickington,	
			Newton Abbot.	
16	03/0697	SX86407240		Spray Irrigation (Summer)
			Newton Abbot	

TEIGN CATCHMENT 6A & 6B (cont)

NO	REFERENCE	NGR	LOCATION	ADDITIONAL I	DETAILS	
(10	00.0 - 9999	ABSTRACTION S .9 cubic metr SX86407590		Quarry		
18	03/0798	SX82207440	John Acres Lane Kingsteignton. Trago Mills Ilsington	Industrial F	15	:

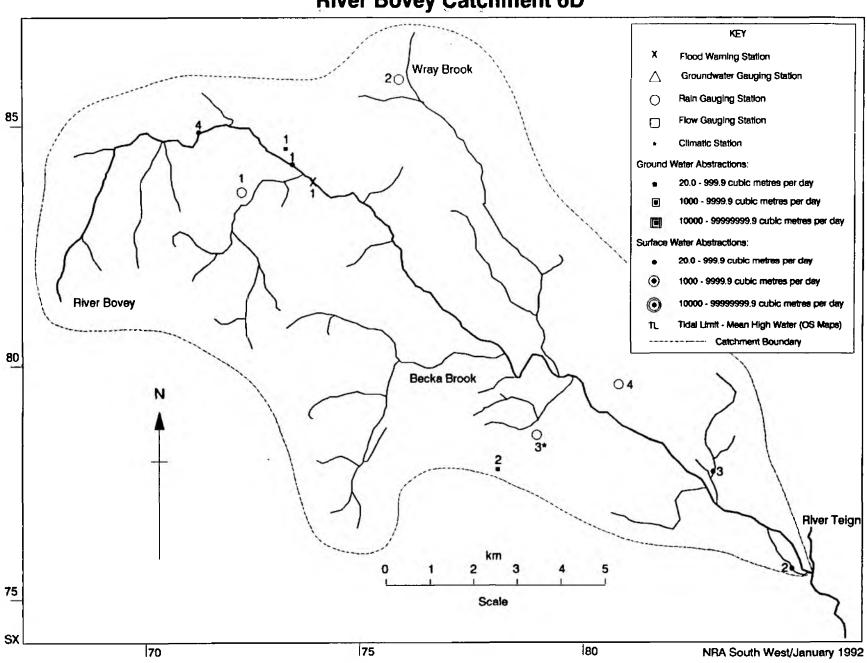
## **Teign Catchment 6C**



TEI	GN CATCHMENT	6C			
NO	REFERENCE	NGR	LOCATION	ADDITIONAL DETAILS	
RAI 1 2 3 4 5 6 7 8 9 10 11 12 13 14	N GAUGING STA RF361067 RF361123 RF361123 RF361126 RF361130 RF361213 RF361361 RF361705 RF361705 RF361753 RF361753 RF361850 RF361088 RF360922	ATIONS SX67308950 SX66408460 SX67208430 SX67308420 SX67108500 SX70908950 SX77509080 SX80808390 SX80708230 SX80708230 SX88408470 SX86607930 SX86607930 SX66808280 SX65008240 SX61908490	Throwleigh P. Thornworthy Down Metherall Fernworthy House Thornworthy Furlong Mill Woodbrooke Cottage Kennick Res No 2 Tottiford House Haldon Chudleigh Hurston Ridge White Ridge Varracombe		
15	RF360915	SX62128269	Winneys Down		
FLO0 1 2	DD WARNING 57 109 108	FATIONS SX84008470 SX77208980			
	JND WATER ABS 0 - 999.9 cu 03/0004 03/0204	ubic metres p	per day) Haldon Racecourse Haldon, Exeter Oxencombe Farmhous	Private: Sports Establishment se Private : Domestic	ts
3	03/0427	SX72508890	Chudleigh Properties around Whiddon Park Farm Bridford		
4	03/0562	SX80308010	Laployd Barton, Bridord, & Carrapitt & Little Laployd Cottage	Private : Domestic	
5	03/0578	SX88308070	Furseland Cottage Lower Upcott Farm, Chudleigh, & Home View, & Hams Barton, Ridge Cott Amberley Poultry F	Agriculture Private : Domestic tage,	
6	03/0599	SX70208690 SX70508630		South West Water PLC	
7	03/0818	SX74308720	Howton Farm,	Private : Miscellaneous	
8	03/0826 03/0362	SX74808740 SX74708750	Moretonhampstead Howton, Little Howton, Middle Howton, Springfiel Waterfield & Ball Blake Farms Moreto		

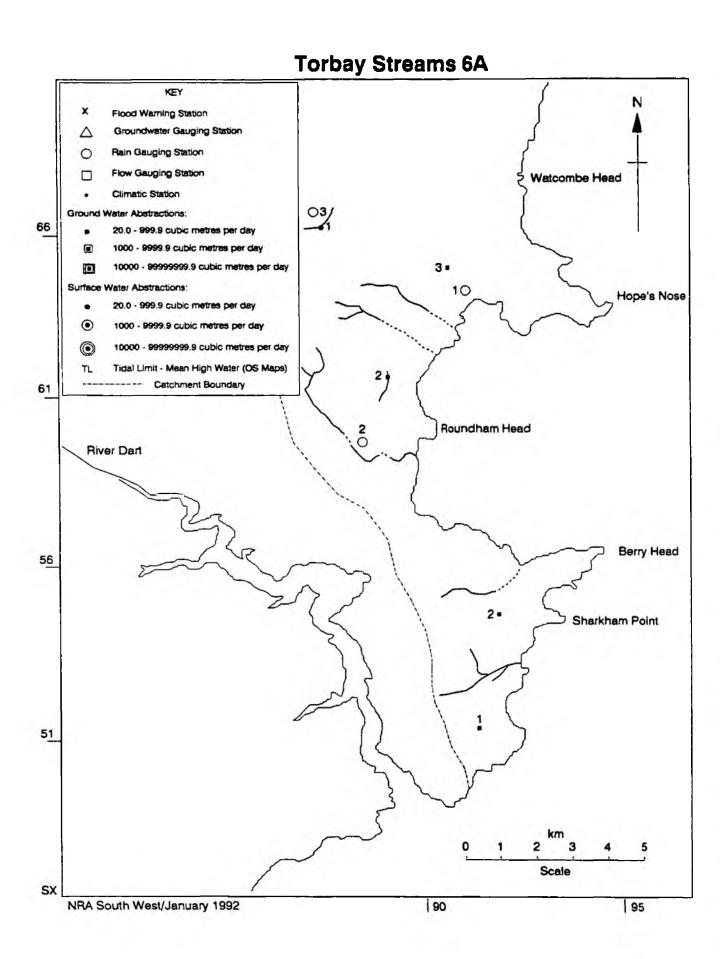
NRA South West/January 1992

TEI	GN CATCHMENT	6C (cont)		
NO	REFERENCE	NGR	LOCATION	ADDITIONAL DETAILS
	FACE WATER A			
(20	.0 - 999.9 c	ubic metres	per day)	
1	03/0295	SX85008090	Crockham Quarry,	Industrial Processing :
	,	SX84908100	Hennock.	Quarrying
			Newton Abbot	Tana a 1 an 2
2	03/0822	SY88208070	Watercress Farm,	Pisciculture
<b>~</b>	03/0022	5700200010	Chudleigh.	ribuluiture
			chudieigh.	
CIID	FACE WATER A	BETER CTTON C	twee	
	00.0 - 9999.			
1	00.0 - 3333.			Buinches, Emerikas Tack
Ŧ	03/0609	2703308870	Rushford Mill	Private: Amenity Leat
•			Leat, Chagford	- • • - • •
2	03/0632	SX71008900		Private: Amenity Leat
_			Chagford,	
3	03/0660	SX87608010	Town Mills,	Private: Power Water Wheel
			Chudleigh,	
			Newton Abbot	
SUP	FACE WATER A	BETRACTION S	1 ጥድ 8	
			metres per day)	
1	03/0610	SX69008780		Leat Supply : CEGB
+	03/0010	2702000/00		Leat Supply : CEGB
~	00/0614	o	Station.	ale Grath Teach Teacher DTG
2 3	03/0614	SX67008430		oir South West Water PLC
3	03/0615	SX80708230		d South West Water PLC
			& Trenchford Rese	
4	03/0625	SX83208710		Private: Amenity Leat
			Bridford	
5	03/0814	SX80708840	The Iron Mills,	Private: Amenity Water Wheel
			Dunsford.	-
6	03/0815	<b>sx8</b> 0508830	Dunsford Mills Co	ountry
	,			Private: Amenity Leat and
				Water Wheel
			Dunsford	
7	03/0829	SX82108860	Sowton Mill,	<b>P</b> rivate: Water Power
	VJ/ VU2/		Dunsford,	Litutoi Matti iowoi
			Dangtoray	

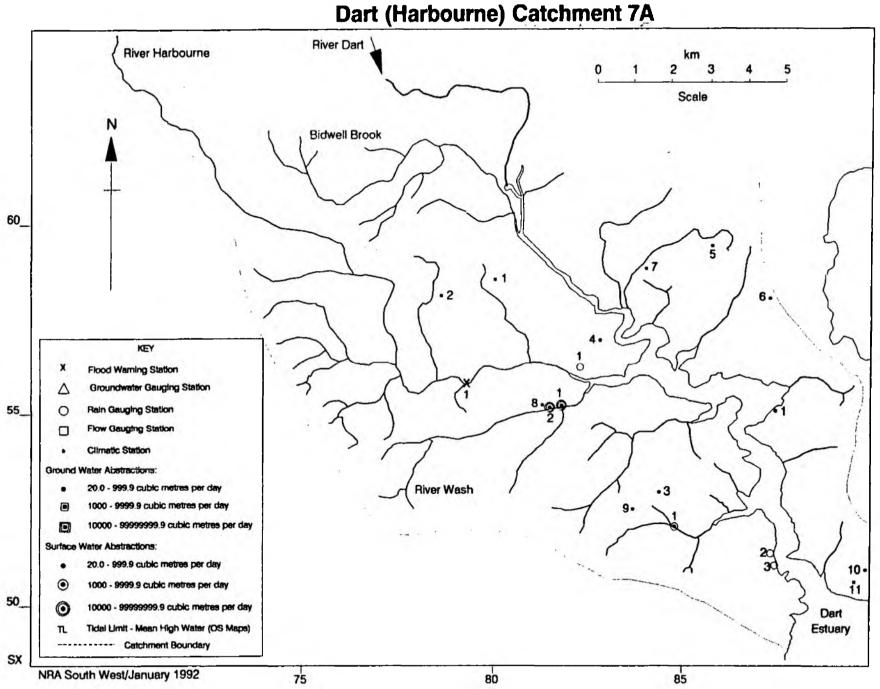


# **River Bovey Catchment 6D**

R	RIVER BOVEY CATCHMENT 6D				
N	O REFEREN	CE NGR	LOCATION	ADDITIONAL DETAILS	
R	AIN GAUGIN	G STATIONS			
1	DE26107	1 6771000260	North Bovey		
2	RF36209	8 SX75378622			
3	* RF36218	7 SX78607830	Yarner Wood	Climate Station	
4	RF36209 * RF36218 RF36221	0 <b>SX80557983</b>	Bovey Tracey		
		NG STATIONS			
1	113	<b>sx</b> 73708370	North Bovey		
-		R ABSTRACTION S			
		.9 cubic metres		Deinaka - Depechia	
1	03/0583	58/20084/0		Private : Domestic Private: Holiday/Recreation/	
			North Bovey & Briarfield &		
				Spray Irrigation (Summer)	
			Golf Club	opray illigación (bummer)	
2	03/0827	SX77607780		Agriculture	
	00,002,	51111001100	Bovey Tracey	Private: Domestic/Holiday/	
				Water Bottling	
		ER ABSTRACTION			
(		.9 cubic metres			
1	03/0584	SX72808440	Manor House Hotel		
_			North Bovey &	Private : Domestic	
				Private: Holiday/Recreation/	
			Golf Course &		
			Briarfield & Paddock Stable Gd	Spray Irrigation (Summer)	
2	03/0618	SX84607580		ns y Industrial Processing :	
ł			Wks, Bovey Tracey	Quarrying	
3	03/0621	SX82707760	Preston Manor Cla Wks, Bovey Tracey	y Industrial Processing : Quarrying	
4	03/0012	SX70708840	Rushford	Private: Sports Establishments	
			Chagford		



TORBAY STREAMS 6A REFERENCE LOCATION ADDITIONAL DETAILS NO NGR RAIN GAUGING STATIONS RF363036 **SX90906370** Torquay Torre Abbey 1 Paignton C.V.S.W. 2 RF363113 SX88805930 3 RF362732 SX86206520 Compton GROUND WATER ABSTRACTION SITES (20.0 ~ 999.9 cubic metres per day) SX90805170 Boohay Farm, 03/0761 Agriculture 1 Private : Domestic Kingswear, Brixham 03/0762 SX91705490 South West Water PLC 2 Brixham Springs. 03/0825 SX90106470 3 Premises of Bearnes, Private : Miscellaneous Rainbow and Water Bottling Avenue Road, Torquay. SURFACE WATER ABSTRACTION SITES (20.0 - 999.9 cubic metres per day)Spray Irrigation (Summer) 03/0725 SX86706400 Lovelane Farm, 1 Marldon, Paignton. 03/0774 SX89006190 Oldway Gardens, Private : Miscellaneous 2 Torquay, Paignton.



#### DART (HARBOURNE) CATCHMENT 7A NO REFERENCE NGR LOCATION ADDITIONAL DETAILS RAIN GAUGING STATIONS SX81805698 1 **RF364787** Ashprington 2 Dartmouth, Public Gardens Dartmouth, Dean's Lodge RF365046 SX87905150 3 RF365060 SX88005064 FLOOD WARNING STATIONS 105 SX79105590 Harbertonford 1 SURFACE WATER ABSTRACTION SITES (20.0 - 999.9 cubic metres per day)04/0658 SX88005520 Spray Irrigation (Summer) 1 Galmpton Mill, Kingswear SURFACE WATER ABSTRACTION SITES (1000.0 - 9999.9 cubic metres per day) South West Water PLC 04/0542 SX85105210 Old Mill 1 Reservoir, Dartmouth SURFACE WATER ABSTRACTION SITES (10000.0 - 99999999.9 cubic metres per day) 04/0660 SX81505550 Tuckenhay Mill, Private: Water Power 1 Cornworthy 2 04/0672 SX81305540 Dart Vale Trout Pisciculture SX81005540 Farm, Tuckenhay GROUND WATER ABSTRACTION SITES (20.0 - 999.9 cubic metres per day) 04/0370 SX79905830 Gerston Farm and Agriculture 1 3 other farms **Private:** Domestic Totnes 2 Dundridge Gardens, Agriculture/Water Power 04/0375 SX78405820 PT Austin's Farm Lands 3 04/0405 SX84405360 Higher Kingston, Agriculture Near Dittisham 4 04/0489 SX82205750 Sharpham House, Agriculture Ashprington, Totnes 5 04/0592 SX85005950 Newbarn Farm, Pisciculture Near Paignton 6 04/0606 SX87305830 Factory and Industrial Cooling & Processing Premises, Miscellaneous Brixham Road, Near Paignton 7 04/0631 SX83405950 Lower Longcombe Agriculture Farm, Berry Pomeroy, Totnes 8 04/0659 SX81005540 Tuckenhay Mill, Private: Water Power Ashprington 9 04/0671 SX83805330 Dittisham Friut Spray Irrigation (Summer) Farm, Capton, Dittisham 10 04/0268 SX90305070 Properties in Agriculture SX90205060 Higher Brownstone Private:Domestic/Holiday/ Recreation/Hotels

NRA South West/January 1992

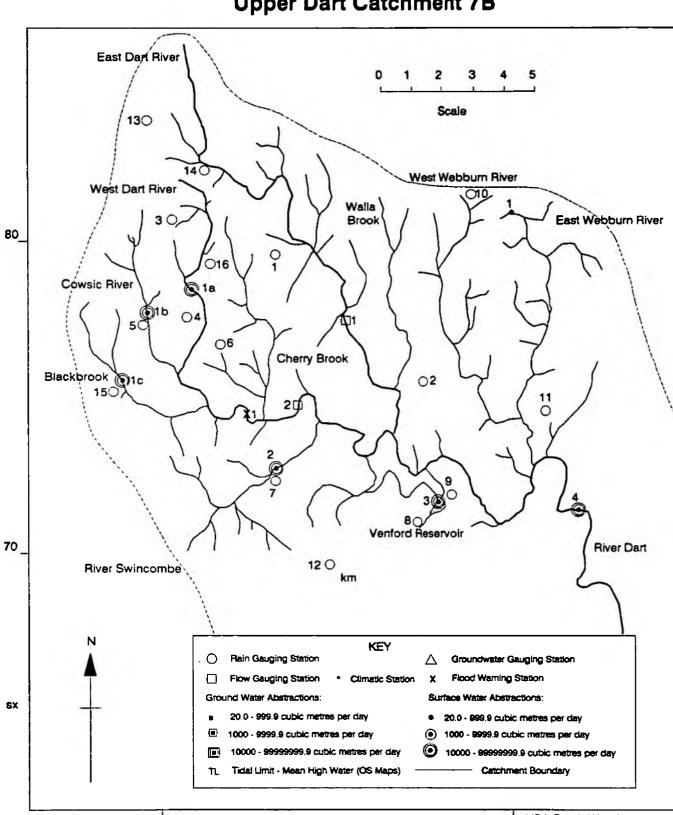
\_

DART (HARBOURNE) CATCHMENT 7A (cont)

NO REFERENCE NGR LOCATION ADDITIONAL DETAILS

GROUND WATER ABSTRACTION SITES

11	04/0051		Coleton Barton	Agriculture
		<b>SX90705080</b>	Kingswear	Private: Domestic/Holiday/
		SX90605100	-	Recreation/Hotels/Public
		SX90705040		Toilets
		SX91605120		
		SX91705080		



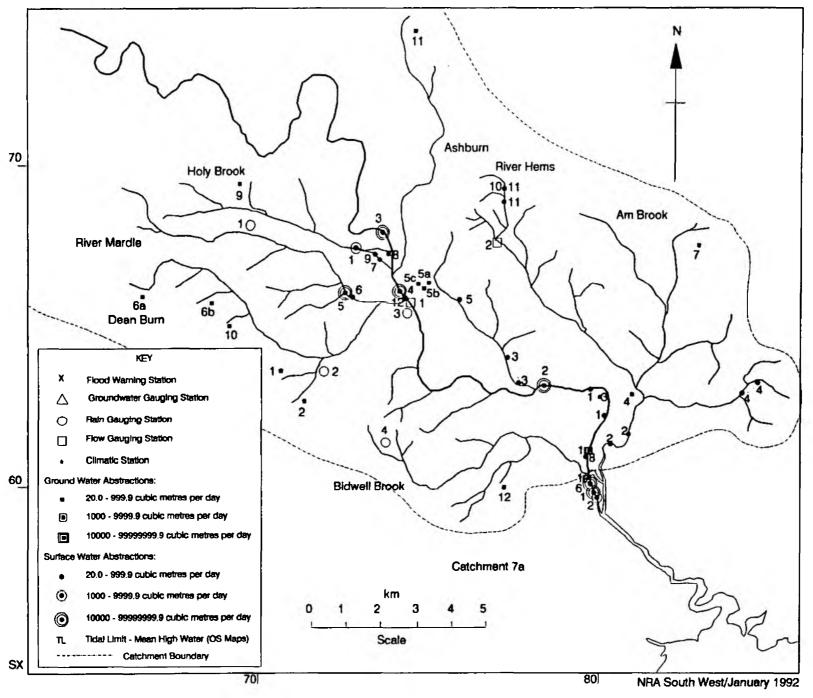
**Upper Dart Catchment 7B** 

60

#### UPPER DART CATCHMENT 7B

	UPPER DART CATCHMENT 7B				
	NO	REFERENCE	NGR	LOCATION	ADDITIONAL DETAILS
	RAIN	GAUGING STA	TIONS		
		RF363271	SX63697915	Archerton	
		RF363366	SX67917486	Sherwell, Poundsga	ate
		RF363381	SX60158020	Flat Tor	
	4	RF363407	SX60607680	Beardown Hill	
-		RF363433	SX59407670		
			SX62207600		
		RF363624	SX63207180	Swincombe	
		RF363697	SX68307070	Venford Reservoir	
_	9		SX68707100		)
				Headland Warren	
		RF363914 RF364067	5X/242/302 CV45004055	Buckland in Moor	
		RF363235	5X55500955	Cut uill	
		RF363243	SX61308130	Sandy Hole	
		RF363474	SX58607410	Princetown	
_		RF363389	SX65906955 SX59908280 SX61308130 SX58607410 SX61657896	White Tor	
	- •				
	FLOW	GAUGING STA	TIONS (SURF	ACE)	
	1	SX67F051	SX65707750	Clapper Bridge,	Flood Warning Station
				Bellever	•
	2	SX67F052	SX64307420	Dunnabridge	Proposed Flood Warning Station
		D WARNING ST		–	
	1	100	SX62607380	Dartmoor Training	Centre
	CUDE				
		ACE WATER AB 0 - 999.9 cu			
	1		SX71608020		Agriculture
	-	04/0015	57/1000020		Private: Schools/Charities/
				lands at Heatree	Sports Est.
				House, Heatree Dov	
	and Vogwell Down				
				Manaton, Newton Ak	obot
	SURFACE WATER ABSTRACTION SITES				
				metres per day)	
	1a		SX60807790	W Dart River	South West Water PLC
	1b			Cowsic River	
				Blackbrook River	
				River Swincombe	South West Water PLC
			SX68607110		South West Water PLC
	4	04/0654	SX73207050	River Dart	Private: Water Power
				Country Park	

### Lower Dart Catchment 7B




### LOWER DART CATCHMENT 7B (cont)

2011			,	
NO	REFERENCE	NGR	LOCATION	ADDITIONAL DETAILS
SUR	FACE WATER A	BSTRACTION S	ITES	
			metres per day)	
1	04/0534	SX80006120	Factory,	Private: Amenity Leat
-			Coronation Road,	
			Totnes	
2	04/0522	SX78906380	Staverton Mill	Pisciculture NRA
-	04/0522	5A/0700300	Leat	riberedree mer
3	04/0528	SX72906640	The Tannery,	Private: Amenity Leat
5	04/0520	DA / 2300040	Chapel St,	Trivace, maining Dear
			Buckfastleigh	
4	04/0532	SX74106760	St Mary's Abbey,	Private: Water Power
	04/0332	37/4100/00		Flivale, Mater rower
5	04/0547	CV74706620	Buckfastleigh	Driveto, Amonity Lost
5	04/0547	SX74706620	Dart Mills Leat,	Private: Amenity Leat
	0.4. (0.F.0.C	a	Buckfastleigh	Could the of Makers DIG
6	04/0586	SX80006160	River Dart,	South West Water PLC
			Littlehempston	
CDO		STRACTION SI	TEC	
		ubic metres p		
1	04/0136	SX70706460		Agriculture
+	04/0130	3X/0/00400	Dean Prior	Ayliculture
2	04/0153	SX72106370	Well Park,	Agriculture
2	04/0155	SK/21003/0	Dean Prior	Agriculture
3	04/0212	CVONENCOON		Agriculture
3	04/0212		Properties in	
		<b>s</b> x80506270	Dartington	Industrial Processing: Misc
				Private: Domestic/Schools/
				Charities/Sports Est.
2				Spray Irrigation (Summer)
4	04/0496	SX81106380	Hemsford Farm,	Agriculture
			Littlehempston	Private: Holiday/Recreation/
				Hotels
5a	04/0505	<b>SX76206720</b>	Properties on	Agriculture
5b	04/0505	SX76106650	Staverton Estate,	Private: Domestic
5c	04/0505	SX75206690	Buckfastleigh	
6a	04/0546	SX67706640	Brockhill Míre	South West Water PLC
6b	04/0546	SX69106620	Lambsdown Springs	
7	04/0636		Park Hill Farm.	Spray Irrigation (Summer)
•	•••	•	Totnes Road,	
			Ipplepen	
8	04/0640	SX74206720		Industrial Processing: Misc
0	04/0040	57/4200/20	Lower Mill,	industrial riocessing. hist
•	04/0660	CV70006000	Buckfastleigh	Reni eu liture
9	04/0669	SX70006890		
			Holne	Private: Water Bottling
10	04/0674	SX69606560	Skerraton Farm,	Agriculture
			Dean Prior	
11	04/0541			South West Water PLC
12	04/0338	SX77306000	Harberton	Agriculture
		STRACTION SI		
-			metres per day)	
1	04/0572		Little Hempston	South West Water PLC
		SX80006160		2 Radial Wells and 16 Boreholes

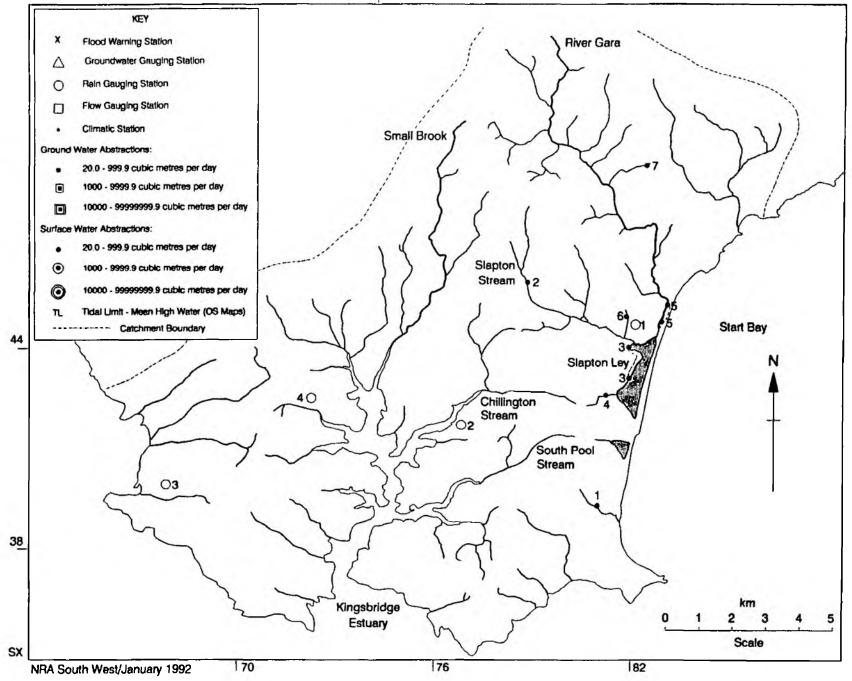
NO REFERENCE ADDITIONAL DETAILS NGR LOCATION RAIN GAUGING STATIONS 1 RF364083 SX70006810 Combe, Scorriton 2 RF364119 SX72306430 Keepers Cottage, Deancombe 3 RF364177 SX74906590 Buckfastleigh Sewage Works RF364283 4 SX74406050 Rattery FLOW GAUGING STATIONS (SURFACE) SX76F051 SX75106590 Flood Warning Station 1 Austins Bridge, Buckfastleigh 2 SX76F052 SX77806755 Woodlands (River Hems) SURFACE WATER ABSTRACTION SITES (20.0 - 999.9 cubic metres per day) 1 04/0345 SX79706360 Spray Irrigation (Summer) Dartington Hall SX80306240 Estate, Dartington 2 04/0463 SX806620-Spray Irrigation (Summer) Grattons Farm, SX81106250 Totnes 3 04/0465 SX775648-Riverford and Spray Irrigation (Summer) SX78106370 Hole Farms Staverton 4 04/0488 SX849629-Lands at Loventor, Spray Irrigation (Summer) SX84306260 Berry Pomeroy 5 04/0506 SX75906650 Porkfield Farm , **Private:** Domestic Landscove and Agriculture 11 other farms (Staverton Estate) 6 SX73606620 The Tannery, 04/0527 Industrial Cooling & Processing Chapel Street, Miscellaneous Buckfastleigh 04/0533 SX74106720 7 Buckfast Spinning Industrial Processing: Misc 04/0662 E Buckfastleigh 8 SX80106120 04/0549 Unigate Foods Ltd, Industrial Processing: Totnes Food & Drink 9 04/0619 SX73906740 Plating Works, Industrial Processing: Misc Higher Mill Lane, E Buckfastleigh 10 04/0641 SX77506930 Higher Lake Pisciculture Farm, Woodland 04/0642 SX77506920- Higher Lake 11 Pisciculture SX77506910 Farm, Woodland 04/0648 SX7476661 12 Butterfly Farm, Spray Irrigation (Summer) Buckfastleigh Private: Ornamental Ponds SURFACE WATER ABSTRACTION SITES (1000.0 - 9999.9 cubic metres per day) Buckfast Plating Private: Amenity Leat 1 04/0618 SX72806770 Works, Buckfastleigh 2 04/0535 SX80506040 Factory, Industrial Cooling & Processing Coronation Road, Food & Drink Industrial Processing: Totnes

Miscellaneous

LOWER DART CATCHMENT 7B



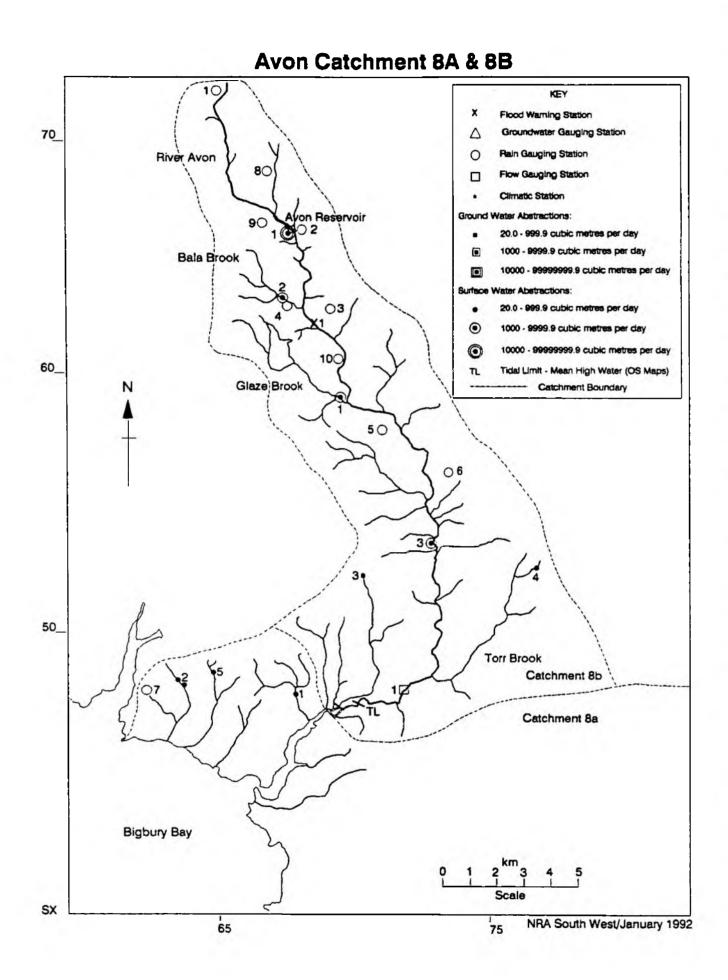
## Gara & Small Brook Catchments 8A



### GARA AND SMALL BROOK CATCHMENT 8A

\_\_\_\_

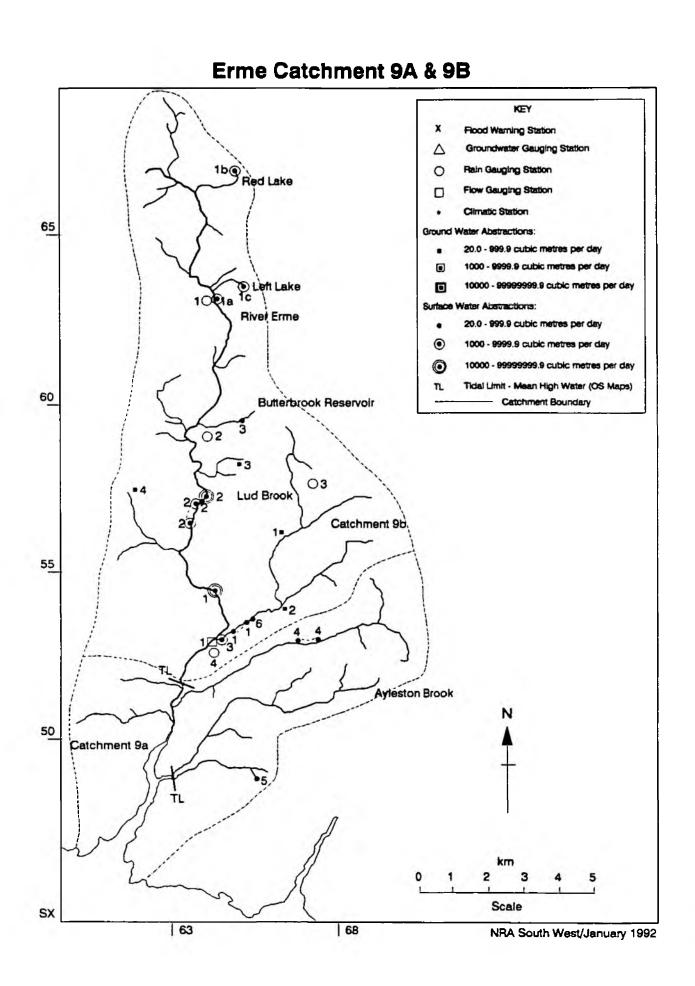
NO	REFERENCE	NGR	LOCATION	ADDITIONAL DETAILS
RAI	IN GAUGING S	TATIONS		
	RF365364		Slapton Ley F.C	040
· -	RF365556			hneol
2			Gullet Farm, Sout	
2	RF365772		Hope, Bolt Tail	
4	RF365789	SX72504280	Easton, Kingsbrid	ige
SUE	RFACE WATER	ABSTRACTION S	ITES	
(20	0.0 - 999.9	cubic metres	per day)	
i	05/0061	SX80903930		Spray Irrigation (Summer &
	,		Beeson, Kingsbrid	
2	05/0091	SX79204580	Valley Springs	
-	03/0031	5279204500	Trout Farm, East	
l 3	05 (0007	CY22104200		
3	05/0097	SX82104390-	4	Spray Irrigation (Summer)
•		SX81904280		
4	05/0098	SX81704270		Spray Irrigation (Summer)
			Stockenham	
5	05/0106	SX83204510-	Middlegrounds	Spray Irrigation (Winter)
		SX62804440		
6	05/0112	SX82104470	Kimberley	Spray Irrigation (Winter)
-			Nurseries, Slapto	
7	05/0121	SX81904650	Loworthy Farm	Spray Irrigation (Summer &
			Slapton	Winter)
				411021
			Kingsbridge	



AVON CATCHMENT 8A & 8B

NO	REFERENCE	NGR	LOCATION	ADDITIONAL DETAILS
RAI 1 2 3 4 5 6 7 8 9 10	N GAUGING ST RF365915 RF365962 RF365974 RF3665999 RF366105 RF366134 RF366512 RF366518 RF365918 RF365942 RF366033	SX64906970 SX68006500 SX69206290 SX67506270 SX71205760 SX73205580 SX63104700	Avon Head Avon Dam Yalland Bala Brook Black Hall, Avonw Holsome Kingston, Scobbis Huntingdon Warren White Barrow South Brent	combe
FLO	W GAUGING ST	ATIONS (SURF	ACE)	
1	SX74F051	SX71904760	Loddiswell	Flood Warning Station
FLO 1	OD WARNING S 119	TATIONS SX68606180	Didworthy	
SUR	FACE WATER A	BSTRACTION S	ITES	
(20	.0 - 999.9 c	ubic metres	per day)	
1	05/0042	SX67804760	Eaton Farm, Bigbury, Kingsbridge	Spray Irrigation (Summer)
2	05/0075	SX64004720- SX64104700	Okenbury Farms, Okenbury, Kingston	Spray Irrigation (Summer)
3 	05/0102	<b>sx7</b> 0505180	Cold Harbour Farm, Modbury, Ivybridge	Pisciculture
4	05/0110	<b>s</b> x75905130	Place Barton Moreleigh, Totnes	Spray Irrigation (Summer)
5	05/0118	SX64704770	Langston Farm, Kingston and Okenbury Farm, Ringmore, Kingsbr	Spray Irrigation (Summer)
SUR	FACE WATER A	BSTRACTION S	ITES	
		9 cubic metr	es per day)	
1	05/0092	SX69505890	The Mill, Avonwick	, Private: Amenity
2	05/0115	5867106290	Ugborougn Bala Brook	Ornamental Wheel South West Water PLC
23	05/0117	SX07100290	Fishery at Gara	Pisciculture
	,		Bridge, Diptford	
		BSTRACTION S		
			metres per day)	
1	05/0114	SX67906510	Avon Reservoir	South West Water PLC

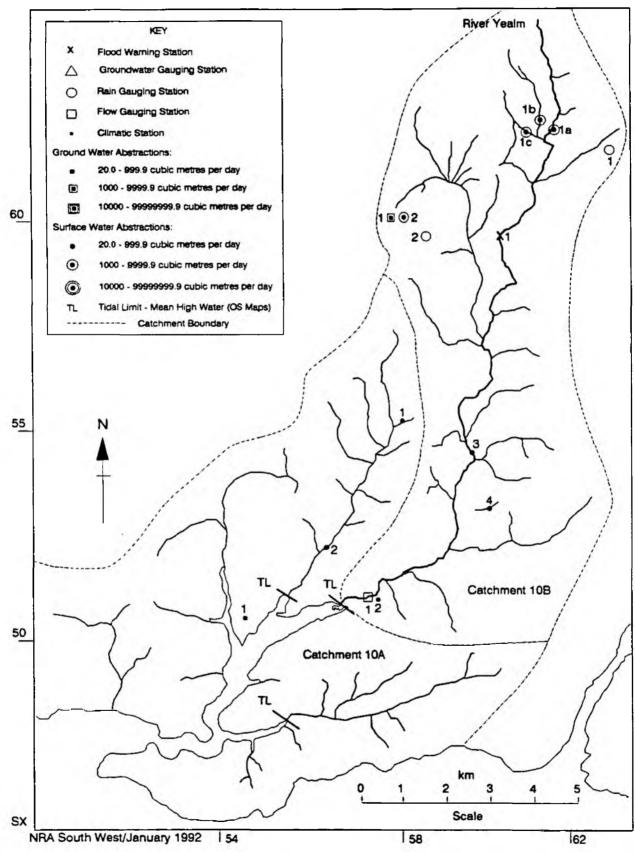
NRA South West/January 1992



	ERME	CATCHMENT	9A & 9B		
-	NO	REFERENCE	NGR	LOCATION	ADDITIONAL DETAILS
	1 2 3	GAUGING ST RF366587 RF366619 RF366705 RF366767	SX63696300	Harford, Tor Cotta	
	FLOW	GAUGING STA	ATIONS (SURF	ACE)	
	1	SX65F051	SX64205320	Ermington	Flood Warning Station
	SURF	ACE WATER AN	BSTRACTION SI	ITES	
	(20.	0 - 999.9 cu	ubic metres p	per day)	
		06/0067	SX64505330-		Spray Irrigation (Summer)
		,	SX64705340		
	2	06/0070	SX63605690		Private: Amenity Ornamental Ponds
	3	06/0075	SX64505920		South West Water PLC
	4	06/0093	SX67105300-	Weeke,	Spray Irrigation (Summer &
	-		SX66305280	Modbury, Ivybridge	Winter)
	5	06/0098	SX64804870	Langstone, Ringmore and Okenbury Farms, Kingston	Spray Irrigation (Winter)
	6	06/0102	SX64705340	Ludd House, Ermington	Pisciculture
	SURF	ACE WATER AN	BSTRACTION SI	TTES	
			eubic metre		
		06/0074	SX64006310		South West Water PLC
		06/0074	SX64506680		South West Water PLC
		06/0074	5X64606340		South West Water PLC
-	2	06/0083	SX63605690	Wiggins Teape,	Industrial Processing & Cooling
	-	,		Stowford	Miscellaneous
	3	06/0092	SX64105310	Ludbrook Trout Farm, Ermington	Pisciculture
	SIIPE	יא מתרגש החמי	BSTRACTION SI	TTES	
				metres per day)	
		06/0078	SX64005440	Mill Leat Trout	Pisciculture
	1	00/00/0		Farm, Erme Mills, Ermington	
	2	06/0082	SX63705700	Stowford Mills, Harford Road, Ivybridge	Private: Amenity Leat

ERME CATCHMENT 9A & 9B (cont)

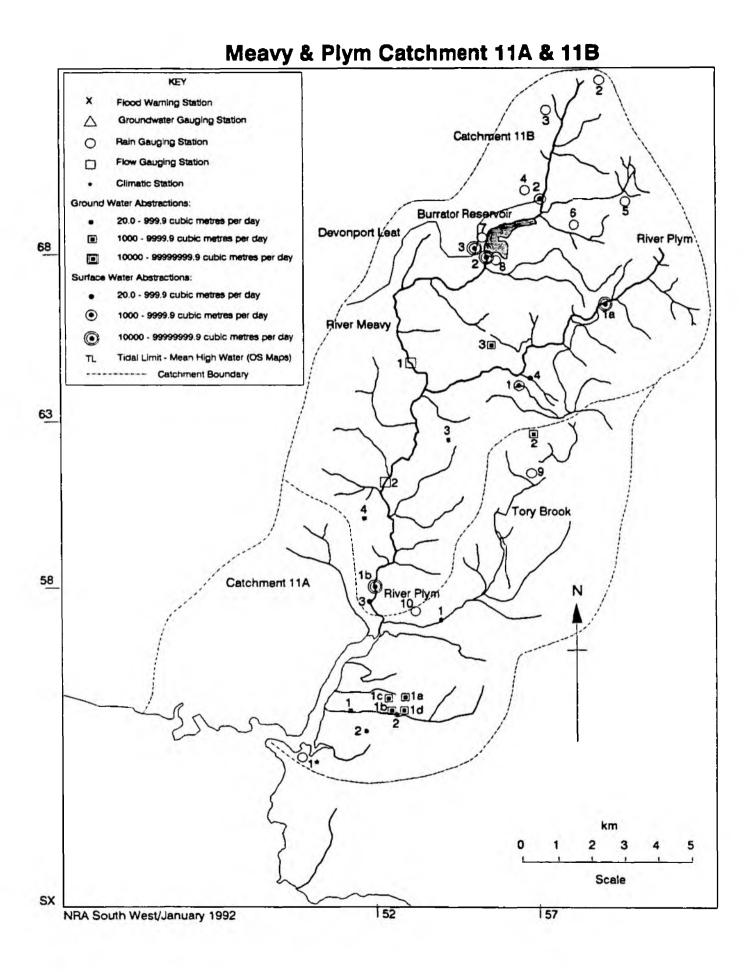
NO	REFERENCE	NGR	LOCATION	ADDITIONAL DETAILS
		BSTRACTION SI		
(20	0.0 - 999.9 (	cubic metres	per day)	
1	06/0002	SX66105610	Torpeek Farm, Ugborough	Agriculture Private: Miscellaneous
2	06/0043	SX66105380	Higher Ludbrook, Ermington, Ivybridge	Agriculture
3	06/0073	SX64705810 SX64805810		Private: Domestic Agriculture d
4	06/0105	SX62205730 SX62105730	Dinnaton Sporting	Private: Schools/Charities/ Sports Establishments/ Miscellaneous Spray Irrigation



## Yealm Catchment 10A & 10B

	YEAI	LM CATCHMENT	10a & 10b		
	NO	REFERENCE	NGR	LOCATION	ADDITIONAL DETAILS
	1	N GAUGING ST# RF368060 RF368119	SX62906120	Watercombe Lutton	
_	Flow 1	Ø GAUGING STØ SX55F055	ATIONS (SURF SX57405112		Flood Warning Station
	FLOC 1	DD WARNING ST 115	RATIONS SX60905940	Cornwood	Rain Gauge
-	GROU	INDWATER ABSI	RACTION SIT	ES	
	(20. 1	0 - 999.9 cu 1/G/31	bic metres p SX54605030		Industrial Processing: Misc Private: Domestic
	2	1/G/40	SX57305190 SX57305180	Bowden Farm and 19 Dwellings Yealmpton Plymouth	Agriculture Private: Domestic
	GROU	INDWATER ABST	RACTION SIT	ES	
		0.0 - 9999.9			
	1	1/G/50		Lee Moor Works of ECCI	Industrial Processing : Quarrying
	SURF	ACE WATER AE	STRACTION S	ITES	
		0 - 999.9 cu			
-	1	1/S/22	SX58305530	Collaford Farm	Spray Irrigation (Summer)
	2	1/5/31	<b>SX56305210</b>	Lyneham Kitley Estate Yealmpton	Spray Irrigation (Summer)
	3	1/S/24	\$X59805430	New England	Industrial Processing :
	4	1/S/26	<b>sx59</b> 805290	Quarry, Yealmpton Sunridge Weston Farm, Yealmpton	Quarrying Spray Irrigation (Summer)
	SUPF	ACE WATER AE	STRACTION S	TTES	
		0.0 - 9999.9			
	i	1/S/25 a b		River Yealm, Broadall, Ford Bro	
	2	1/S/29	SX51206180 SX58306000	Headon China Clay Works	Industrial Processing : Quarrying

NRA South West/January 1992



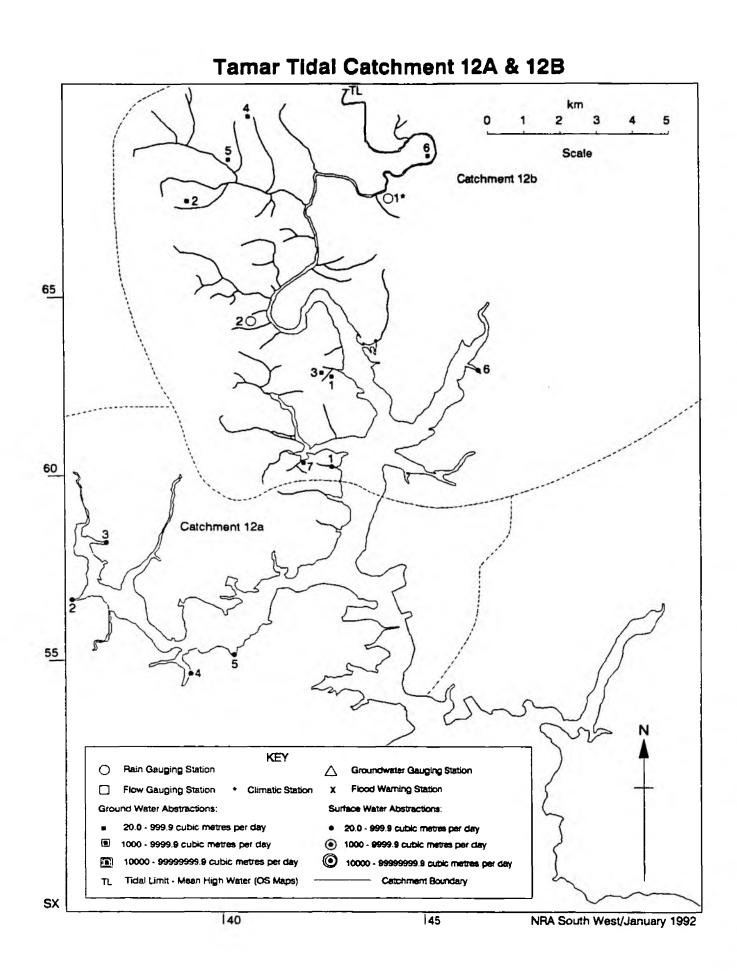
### MEAVY & PLYM CATCHMENTS 11A & 11B

	NO	REFERENCE	NGR	LOCATION	ADDITIONAL	DETAILS	
	1* 2 3 4 5 6 7 8 9	I GAUGING ST RF368487 RF368633 RF368641 RF368668 RF368675 RF368699 RF368715 RF368715 RF368718 RF368927 RF369021	SX49205290 SX58507350 SX57507230 SX56606980 SX59506990 SX57806870 SX55206850 SX55306800 SX55306800 SX56706100	Mountbatten Met Of North Hessary Doublewaters Leather Tor Farm Siwards Cross Deancombe Farm Burrator Lawn Burrator Wood Lee Moor, HK Little Woodford	f. Climate	Station	
	FLOW 1 2	GAUGING STA		Goodameavy Cornwood	Future Stat Future Stat		
-	GROU	INDWATER ABSI	RACTION SITE	S			
	-		bic metres p				
	1	2/G/15	SX51105400	Pomphlett Quarry Plymstock	Industrial Miscellanec	Cooling & Process	ing
	2	2/G/38	<b>SX5170535</b> 0	BT Exchange Stentaway Road, Plymstock		Cooling: Misc	
1	3	2/G/32	SX54406210		Agriculture Private : D Prior		
	4	2/G/39	<b>sx</b> 51705950	The Wrigley Company, Estover	Industrial		
	GROU	INDWATER ABS1	RACTION SITE	:5			
	(100		) cubic metre				
	1	b c	SX52205380	Moorcroft Quarry Billacombe Plymouth	Industrial Quarrying	Processing :	
	2	2/G/28		Lee Moor Works of ECCI	Industrial Quarrying	Processing :	
	3	2/G/30	SX55206530	Lee Moor Works of ECCI		Processing :	
	SURF	ACE WATER AP	STRACTION SI	TES			
			bic metres p				
	i	2/5/4		Colebrook Transport Depot, Plympton	Industrial	Processing: Misc	
	2	2/5/11	<b>sx</b> 52205390	Moorcroft Quarry Plymouth	Industrial Quarrying	Processing :	
	3	2/5/10	SX51805740	Longbridge Premises, Plymouth	Industrial	Processing: Misc	
	4	2/5/25	SX56406440	Shaugh Quarry, Shaugh Prior		Processing :	

MEAVY &	PLYM	CATCHMENTS	11A &	11B	(cont)
---------	------	------------	-------	-----	--------

•

NO	REFERENCE	NGR	LOCATION	ADDITIONAL	DETAILS	
	FACE WATER A 00.0 - 9999.					
1			Shaugh China Clay Works, Shaugh Prior		Processing :	
2	2/5/33	SX57407140	R Meavy Supplment to Devonport Leat		Water PLC	
-	FACE WATER A					
(10	000.0 - 9999	9999.9 cubic	metres per day)			
1			Lee Moor Works &		Processing &	Cooling
	Ъ	SX51705760	Watts Blake Bearn Works at Headon Cornwood & Shaugh			
2		SX55106800	Burrator Reservoi	rSouth West	Water PLC	
3	2/5/32	SX55006830	Devonport Leat (Dousland)	South West	Water PLC	

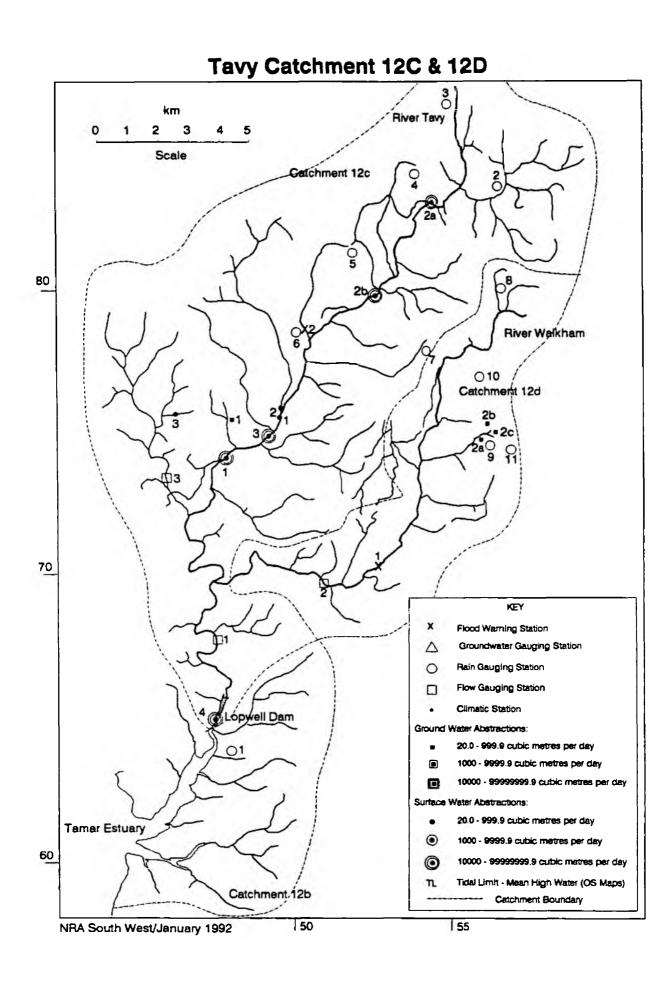


TAMAR	TIDAL	CATCHMENT	12A	3	12B

-

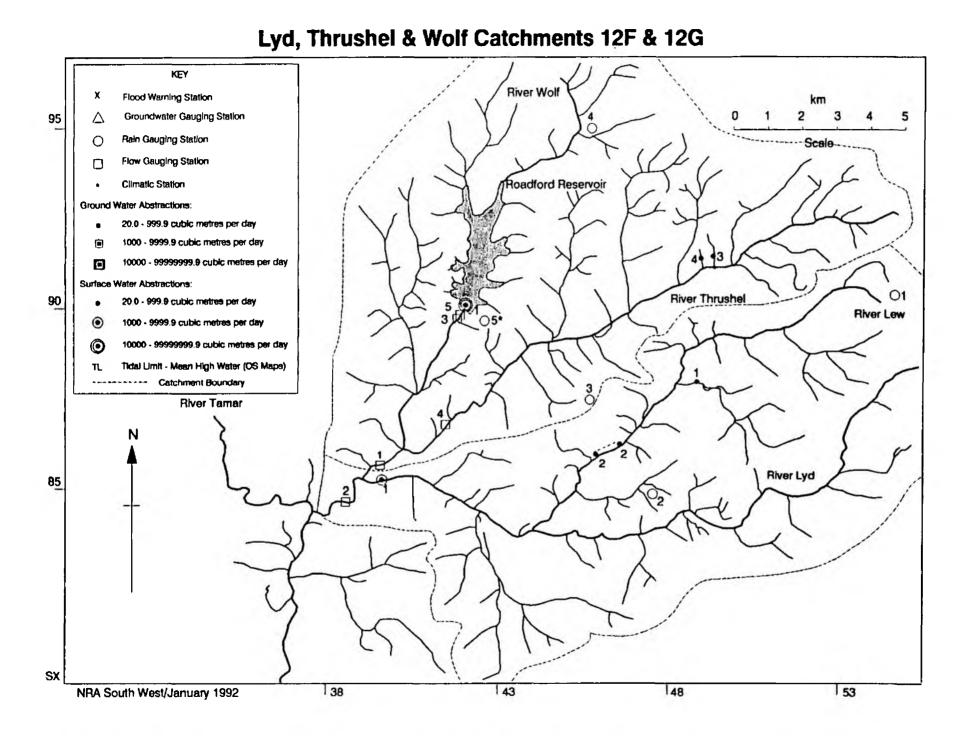
-

NO	REFERENCE	NGR	LOCATION	ADDITIONAL DETAILS
RAI	N GAUGING ST	ATIONS		
1*	RF373814	SX44206800	Rumleigh E.H. Stn	Climate Station
2	RF373953	SX40606470	Pentillie Castle	
	NI 373333	0/40000470		
	UNDWATER ABS			
(20	.0 - 999.9 ci		per day)	
1	15/G/56	SX42906270	Highcroft Nursery	Agriculture
			Cargreen, Saltash	Spray Irrigation (Summer)
2	15/G/58	SX39206780	Lanoyce	Agriculture
			Ashton, Callington	Spray Irrigation (Summer)
3	15/G/60	SX42906280	St Anns	Spray Irrigation (Summer)
			Cargreen, Saltash	
4	15/G/69	SX40807060	Cotéhele Estate,	Agriculture
			Gunnislake	Private : Domestic
5	15/G/85	SX40006910	St Dominic Park	Private : Domestic
•			Callington	
6	15/G/86	SX45206910	Trekensa Gardens	Agriculture
			Calstock	
7	15/G/87	SX42306040	The China Fleet	Private : Holiday/Recreation/
			Club, Saltash	Hotels
1				
	FACE WATER AI			
(20	.0 - 999.9 ci	ubic metres p	per day)	
1	15/S/34	SX42706020	The China Fleet	Spray Irrigation
			Club, Saltash	Private : Holiday/Recreation/
				Hotels
2	<b>16/</b> 5/21	SX34405700	Treboul Farm	Spray Irrigation (Summer)
1	<i>,</i> ,		St Germans	
3	16/S/22	SX36805810	Markwell Farms	Spray Irrigation (Summer)
			Landrake	
4	16/S/23	<b>5X</b> 39305380	Antony Est	Spray Irrigation (Summer)
		SX39505380	Antony, Torpoint	
5	16/S/24	SX40605430	Antony Est	Spray Irrigation (Summer)
	<i>,</i> .		Antony, Torpoint	
6	3/5/1	SX48106220	Gt Trehills Farm	Spray Irrigation (Summer)
	- <b>r</b>	SX47906180	Tamerton Foliot	
1				



#### TAVY CATCHMENT 12C & 12D

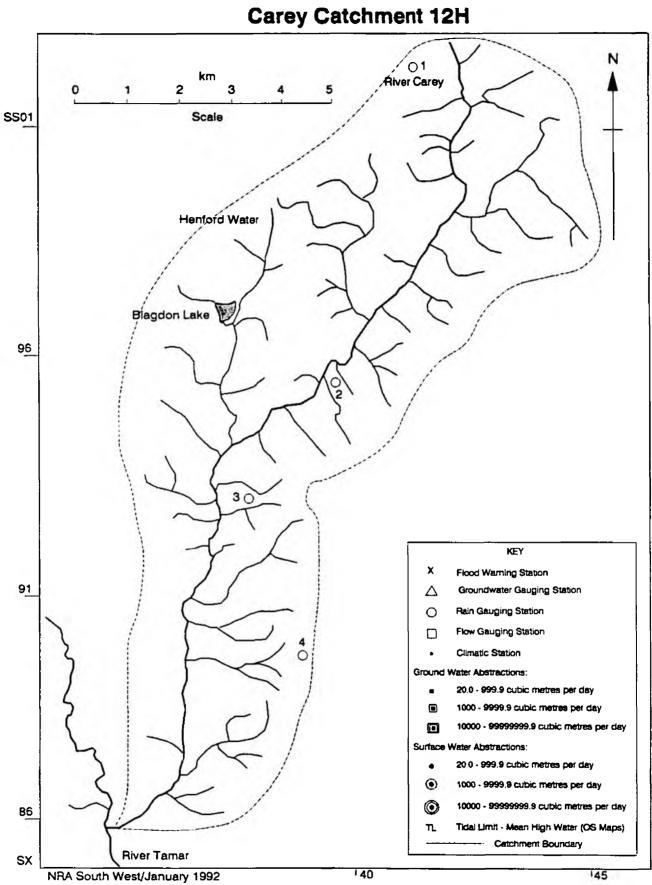
NO REFERENCE NGR LOCATION ADDITIONAL DETAILS RAIN GAUGING STATIONS 1 RF369269 SX47406400 **Maristow Gardens** 2 RF369342 SX57808390 Amicombe Brook 3 RF369365 SX55908720 Rattlebrook 4 **RF369423** SX54408370 Willsworthy Intake 5 RF369483 SX52208130 Blackdown W.J. 6 **RF369503** SX50907840 Mary Tavy 7 RF369508 SX54807810 Langstone Moor 8 RF369839 SX57308050 Walkham Head No 2 9 RF369919 SX57707420 North Hessary Tor 10 RF363454 SX56807650 Mis Tor 11 RF363474 SX58707480 Princetown Prison FLOW GAUGING STATIONS (SURFACE) SX46F003 SX47606810 Ludbrook Flood Warning Station Ъ 2 SX56F057 SX51336989 Horrabridge Flood Warning Station 3 SX47F054 SX45907320 Lumburn Bridge FLOOD WARNING STATIONS SX53107050 055 1 Huckworthy 2 054 SX50807830 Mary Tavy Rain Gauge GROUNDWATER ABSTRACTION SITES (20.0 - 999.9 cubic metres per day) **41/G/68** SX48007560 Swimming Pool Private : Schools/Charities/ 1 Gwynntor Sports Establishments Tavistock 2 42/G/14 a SX57007500 Wheal Lucky Adit South West Water PLC b sx57107530 Mount View Springs c SX57107510 Wheal Lucky Springs SURFACE WATER ABSTRACTION SITES (20.0 - 999.9 cubic metres per day) Pitts Cleave 1 41/S/3 SX49907610 Industrial Processing : Quarry, Tavistock Quarrying Industrial Processing : 2 41/5/23 SX49907610 Pitts Cleave SX49907620 Quarry, Tavistock Quarrying SX50007620 41/S/42 SX46107570 Langford Farm Agriculture Tavistock Hamlets Agriculture: Water Power SURFACE WATER ABSTRACTION SITES (10000.0 - 99999999.9 cubic metres per day) 41/S/26 SX48207430 Morwellham Power 1 Agriculture Station Industrial Processing: Misc Leat Supply : CEGB a sx55208310 41/S/27 Mary Tavy Power Agriculture Industrial Cooling : CEGB b sx53108030 Station Tavistock Wool 3 SX49207520 41/S/29 Industrial Processing : Power Factory, Model Industrial Processing: Misc Laundry, Tavistock 41/5/39 SX47406500 River Tavy at South West Water PLC 4 Lopwell Dam



LYD THRUSHEL & WOLF CATCHMENTS 12F & 12G

-

NO	REFERENCE	NGR	LOCATION	ADDITIONAL DETAILS
RAI	N GAUGING ST	ATIONS		
	RF372159	SX54809100	Prewlev	
1 2	RF372319	SX47508470	Eastcott, Corvton	
3	RF372622	SX45908760	Lewdown	
4	RE372607	SX45900700	U Brockscombo Fa	~ ~
94 1	RF372840	5X40209300 6X43500070	Eastcott, Coryton Lewdown H. Brockscombe Fa Roadford Dam	climete Chebier
5*	RF3/2840	5842508970	Roadioid Dam	Climate Station
FLO	W GAUGING ST	ATIONS (SURF.	ACE)	
1	SX38F071	SX39768549	Tinhay	Flood Warning Station
2	SX38F072	SX38888424	Lifton Park	Flood Warning Station
3	SX48F011	SX41908975	Combe Park Flume	·····
4	SX48F012	SX41608670	Lifton Park Combe Park Flume Hayne Bridge	Flood Warning Station
5	SX48F013	SX41908980	Roadford	Flood Warning Station
5	0/10/010	0.41900900	Compensation	riood warning beacton
1			compensación	
		BSTRACTION S		
(20	.0 - 999.9 c	ubic metres	per day)	
1	51/s/15		Great Close Farm	Spray Irrigation (Summer)
			Bridestowe	
2	51/S/16	SX46008560	Wooda Farm	Spray Irrigation (Summer)
	, -,		Lewtrenchard	
3	52/5/4		South Reed Fish	Pisciculture
-	•=/•/		Farm, Bratton	
			Clovelly	
4	52/5/5	SX49509160		Pisciculture
	56/3/5	3743303100		FISCICULUIE
			Farm, Bratton	
			Clovelly	
SUR	FACE WATER A	BSTRACTION S	ITES	
(10	00.0 - 9999.	9 cubic metr	es per dav)	
1	51/S/7	SX39708490	Ambrosia Ltd	Industrial Processing & Cooling
_	02/0//		Lifton	Food and Drink
			212000	
SUR	FACE WATER A	BSTRACTION S	ITES	
			metres per day)	
	52/S/6	SX42009010		<b>r</b> (1)
4	52/0/0	0742003010	Broadwoodwidger	South West Water PLC
			Broadwoodwidger	South west water FLC



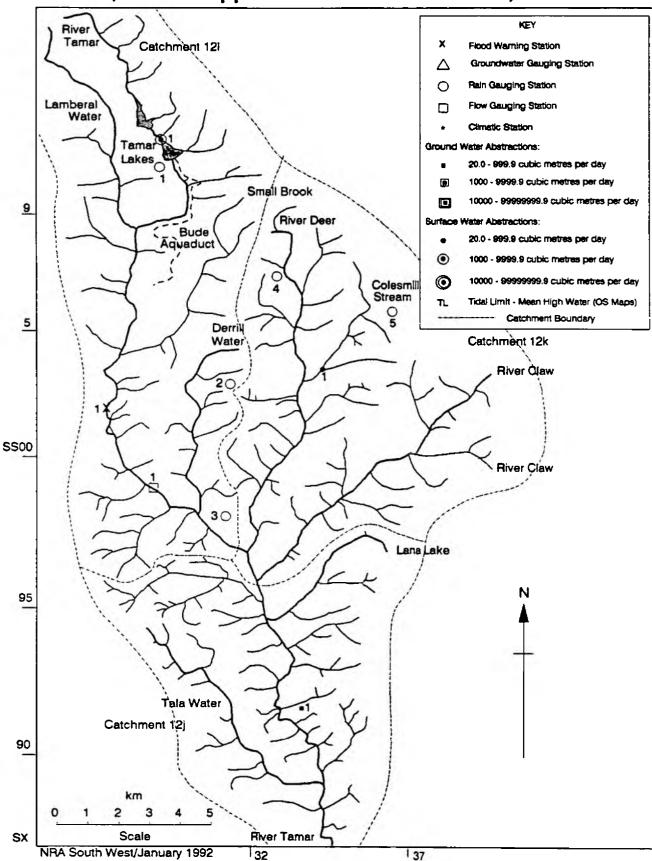
CAREY CATCHMENT 12H

NO	REFERENCE	E NGR	LOCATION	ADDITIONAL DETAILS
RAI	N GAUGING			
1	RF371634	<b>SS41300130</b>	Halwill Forest	
2	RF371722	SX39609520	Ashwater Bridge	Park
3	RF371799	SX37909260	Virginstow	
4	RF371834		Broadwoodwidger	

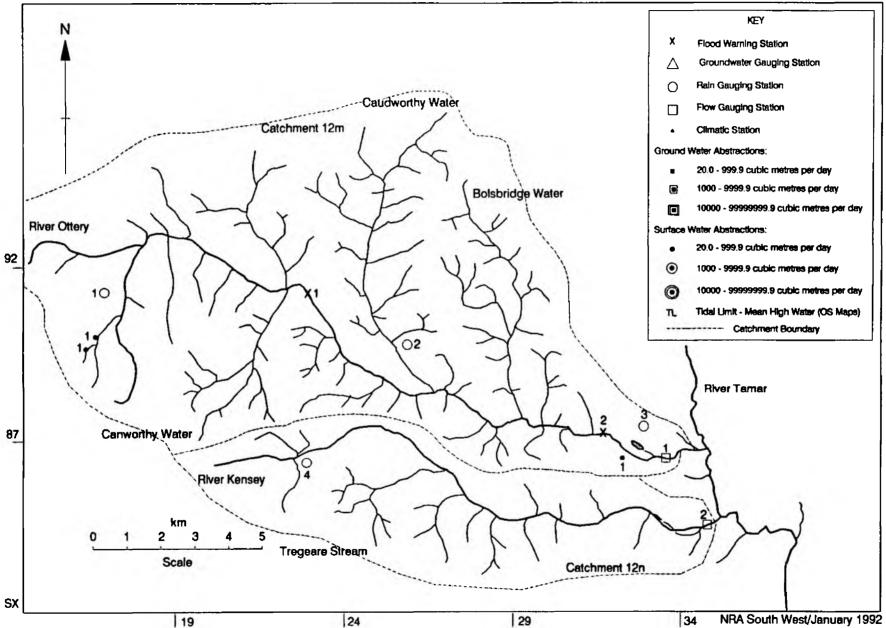
NRA South West/January 1992

-





CLAW, DEERE & UPPER TAMAR CATCHMENTS 12J, 12K & 12L NO REFERENCE NGR LOCATION ADDITIONAL DETAILS RAIN GAUGING STATIONS RF370259 SS29301070 Lower Tamar Lake 1 2 RF370543 SS31200280 Pyworthy RF370579 SX31409820 Davies 3 RF370612 SS32700660 Chilsworthy 4 5 RF370670 SS36500580 Holsworthy Blagdon FLOW GAUGING STATIONS (SURFACE) SX29F067 SX29059910 Crowford Bridge Flood Warning Station 1 FLOOD WARNING STATION Stage and Rain Gauge 040 SS27200260 Bridgerule 1 GROUNDWATER ABSTRACTION SITES (20.0 - 999.9 cubic metres per day) Agriculture 1 9/G/20 SX33609170 Hele Farm Launceston SURFACE WATER ABSTRACTION SITES (20.0 - 999.9 cubic metres per day) SS34500330 Cattle Market Private: Animals 7/S/2 1 Holsworthy (not agricultural) SURFACE WATER ABSTRACTION SITES (1000.0 - 9999.9 cubic metres per day) SS29201140 Upper Tamar Lake South West Water PLC 8/S/2 1

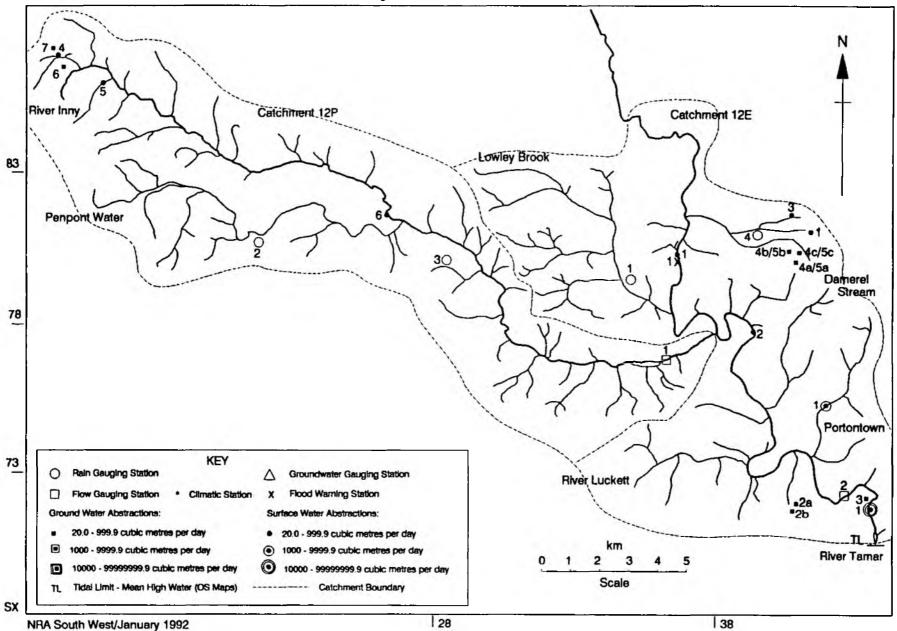


# Ottery & Kensey Catchment 12M & 12N

OTTE	ERY	&	KENS	EY	CATCHMEN	NTS I	12M	& 1	.2N					
NO	REF	ER	ENCE		NGR		LOC	ATI	ON			ADDITIONAL	, DEI	AILS
1	RF3	71	160		TIONS SX169091									
3	RF3	71	600		SX258090 SX332087 SX230080	720	Wer	rir		Par	k			
FLOV 1 2	SX3	8 F	073		TIONS (8 SX337486 SX353084	558	Wer	rin son	igton 1 Bri	Par .dge	k	Flood Warn Flood Warn		
FLOC 1 2	045				ATIONS SX227091 SX318087				thy pridg	le				
	0 -	9		cu	RACTION bic met SX32308(	es j	per Wer Far	rin m 8	igton	ther		Agricultur Private :	e Dome	stic
	0 -	9		cu	STRACTIC bic metu SX164089 SX16709(	es 1 990	Lau ITES per St	nce day Tin	ston ) ney	l	L	Piscicultu	ire	

\_ \_ \_

Inny Catchment 12E & 12P



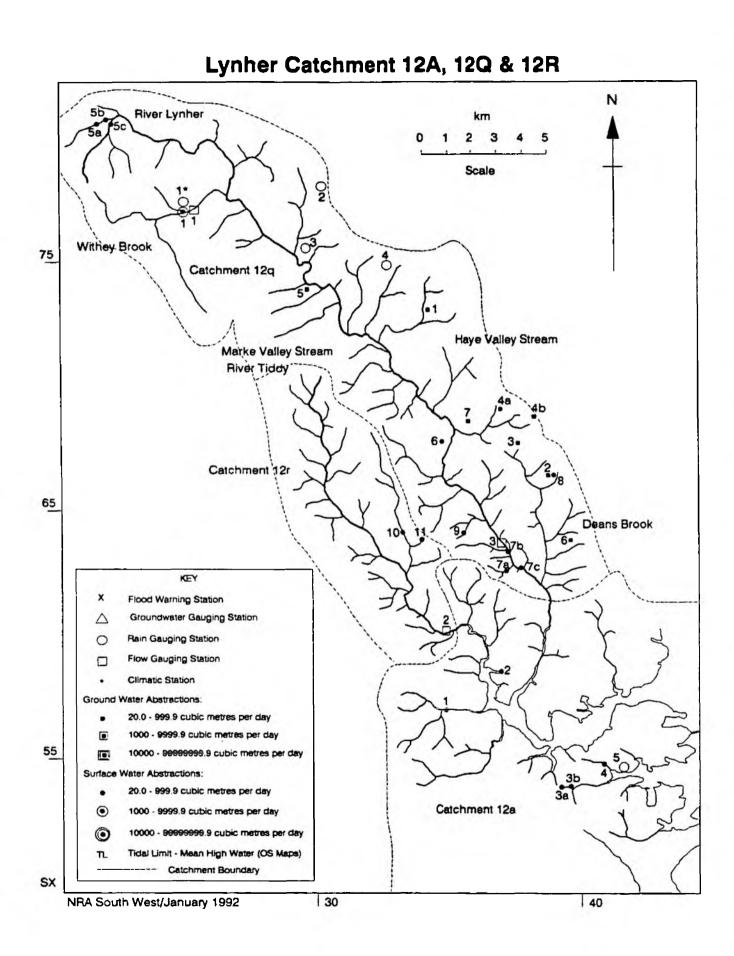
-						
	INNY	CATCHMENT	1	L2E & 12P		
-	NO	REFERENCE		NGR	LOCATION	ADDITIONAL DETAILS
	-	N GAUGING S	TT 7	TONE		
	1	RF373078	14	SX35107970	Landuc	
1	2	RF373165		SX35107970		
	3	Kr3/3100		SX22208130 SX28608040	Lewannick	9 T N
	3	RF372920		SX39608190		
	-	RF 372920		3733000130	Kelly	
	FLOV	V GAUGING S	TF	ATIONS (SURE	FACE)	
	1				Bealsmill	Flood Warning Station
-	2	SX47F051		SX42637252	Gunnislake	Flood Warning Station
		DD WARNING	SI			
	1	042		5X36808030	Greystone Bridge	Stage
-	GROI	INDWATER AR	S٦	TRACTION SIT	res	
				bic metres		
1.00	1	13/G/59		SX41208220		Agriculture
-	_	, _, _,			Kelly Lifton	Private : Domestic
7.00						Spray Irrigation (Summer)
	2	13/G/99	а	SX40907190	Hingston Down	Industrial Processing :
				SX40807190	Quarry, Gunnislak	
	3	13/G/108	-	SX43307250	Hawkmoor Farm	
		, -,		SX43407250	Gunnislake	Hotels
-				SX43407260		
-				SX43307260		
	4	13/G/111 a	а	SX40908040	Shute Farm	Agriculture
				SX40908090	Kelly Lifton	<b>j</b>
1.00				SX41008090		
	5			SX40908040	Holland Farm	Agriculture
	200			SX40908090	Kelly	
				SX41008090		
100	6	12/G/84	-	SX15808690	Inny Vale Holiday	Private : Holiday/Recreation/
	1	, _,			Village,	Holiday
					Davidstow	1
	7	12/G/88		SX15108740	Dairy Crest	Agriculture
		- , -, ·		SX15308700	Creamery, & 22	
					other properties a	Industrial Processing/Food and
					Davidstow Village	
1					Hall, Davidstow	
				STRACTION S		
-			cυ	bic metres		
	1	13/5/15		SX36708040		Industrial Processing :
					Lezant	Quarrying
	2	13/5/16		SX39507820	Endsleigh	Pisciculture
-					Hatchery, Milton	
				CT 41300330	Abbot	Care Taslashian (Mistan
-	3	13/5/19		<b>s</b> x41108320	South Down House	Spray Irrigation (Winter)
-	4	17/5/0		SX15308700	Lifton Dairy Crest	Industrial Processing -
	4	12/S/8		BY12200100	Dairy Crest Creamery	Industrial Processing : Food and Drink
					Creamery Davidstow	roog and Diflik
122	5	17/6/17		SX16708650	Trewinnow Farm	Brivata, Amanity Band
	5	12/5/13		AVTA 1 00000	Davidstow	Private: Amenity Pond
					Daviustow	

INNY CATCHMENT 12E & 12P	(cont)	
NO REFERENCE NGR	LOCATION	ADDITIONAL DETAILS
SURFACE WATER ABSTRACTION S (20.0 - 999.9 cubic metres 6 12/S/14 SX26908180	per day)	
SURFACE WATER ABSTRACTION S (1000.0 - 9999.9 cubic metr 1 13/S/18 SX41807540	es per day)	Pisciculture
SURFACE WATER ABSTRACTION S (10000.0 - 999999999.9 cubic 1 13/S/20 SX43407240	metres per day)	South West Water PLC

ł

· .

•



-						
	LYNH	IER CATCHME	ENT	12A, 12Q &	12R	
				· , -		
	NO	REFERENCE		NGR	LOCATION	ADDITIONAL DETAILS
	DATA	A GAUGING S	מידי ב	TTONS		
						Climata Station
	1*	RF374322		SX24407650	Bastreet WTW	Climate Station
	2	RF374360		SX29507700	Coads Green	
	3	RF374385		SX28907440	Bathpool	
				SX32307410	Bray Shop	
	5	RF375147		SX41505420	Torpoint STW	
					-	
	FLOW	V GAUGING S	STA	TIONS (SURFA	ACE)	
-	1	SX27F066		5X24437642	Bastreet	Flood Warning Station
	2	SX35F068		SX34435962		Flood Warning Station
	3	SX36F069		SX36866256		Flood Warning Station
	5	57501005		5730000230	ritiacon miti	riood wathing bedeton
-	0801			RACTION SITE	- C	
_						
				bic metres p		<b>N</b> = 12 = 12 <b>A</b> = 12 =
	1	141/G/46		SX33207250		Agriculture
					South Hill	
	2	141/G/72		SX38106560	St Mellion Golf	Agriculture
					Club, Lower	Private : Schools/Charities/
					Wollaton Farm,	Sports Establishments
					Higher Wollaton	Spray Irrigation (Summer)
					Farm	
	3	141/G/79		SX37606680	Land at St Mellior	a ari culture
	4	141/G/88	2	SX36306840	Castlewick	Spray Irrigation (Summer)
		141/0/00			Farmlands	spray inigación (summer)
			D	SX37006820		
	-				Callington	
	5	141/G/89		SX29007300	Netherton	Agriculture
					Upton Cross	
	6	141/G/90		SX39206330	Sillaton Farm	Spray Irrigation (Summer)
					Pillaton	
	7	141/G/95		SX35606810	Trehill	Private : Miscellaneous
		, , ,			Callington	
					···· <b>;</b> ····	
	SURF	ACE WATER	AB	STRACTION SI	TES	
				bic metres p		1
_		16/S/21	ιu	SX34405700		Spray Irrigation (Summer)
	1	10/5/21		5834405700	Treboul Farm	Spray Inigación (Summer)
	•				St Germans	
	2	16/5/22		SX36805810	Markwell Farm	Spray Irrigation (Summer)
					Landrake with St	
					Erney	
	3	16/S/23	а	SX39305380	Antony Estate,	Spray Irrigation (Summer)
			ь		Antony	
	4	16/S/24			Antony Estate,	Spray Irrigation (Summer)
	C				Antony	
	5	141/s/5	a	SX21608010	Trewint Marsh	Industrial Processing :
	5			SX21608020	Workings Altarnun	
				SX21708010	HOLKINGS ALCALIUN	Anartitud
		1 41 /0 /1 0			Duran ford Da	Company Tandashina (Commany)
	0	141/S/10		SX33906700	Durnaford Farm	Spray Irrigation (Summer)
					St Ive	
	7	141/S/25		SX36406260	Coombe Lynher	Spray Irrigation (Summer)
			ь	SX36706280	Tideford	
				SX37306210		
	8	141/5/27		SX38206560	Golf Course Club	Spray Irrigation (Winter)
		, _ ,			House and Premises	
					St Mellion	•
	0	141 /6 /20		CV25106260		Corny Trrigotion (Commer)
	9	141/5/29		SX35106360		Spray Irrigation (Summer)
					Quethiock	

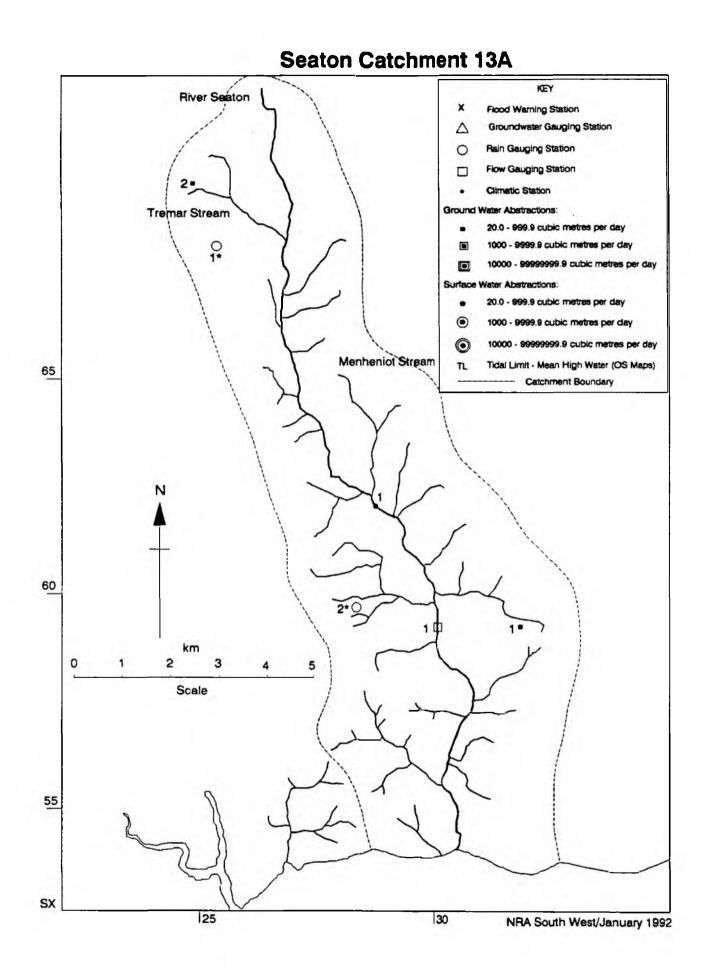
LYNHER CATCHMENT 12A, 12Q & 12R (cont)

NO REFERENCE NGR LOCATION ADDITIONAL DETAILS SURFACE WATER ABSTRACTION SITES (20.0 - 999.9 cubic metres per day) 10 142/S/9 SX32806320 Tilland Road Farm Spray Irrigation (Winter) Quthiock 11 142/S/10 SX33506300 Pen Poll Farm Spray Irrigation (Summer) Quethiock

SURFACE WATER ABSTRACTION SITES (1000.0 - 9999.9 cubic metres per day) 1 141/S/26 SX24407650 Withy Brook at South Bastreet

South West Water PLC

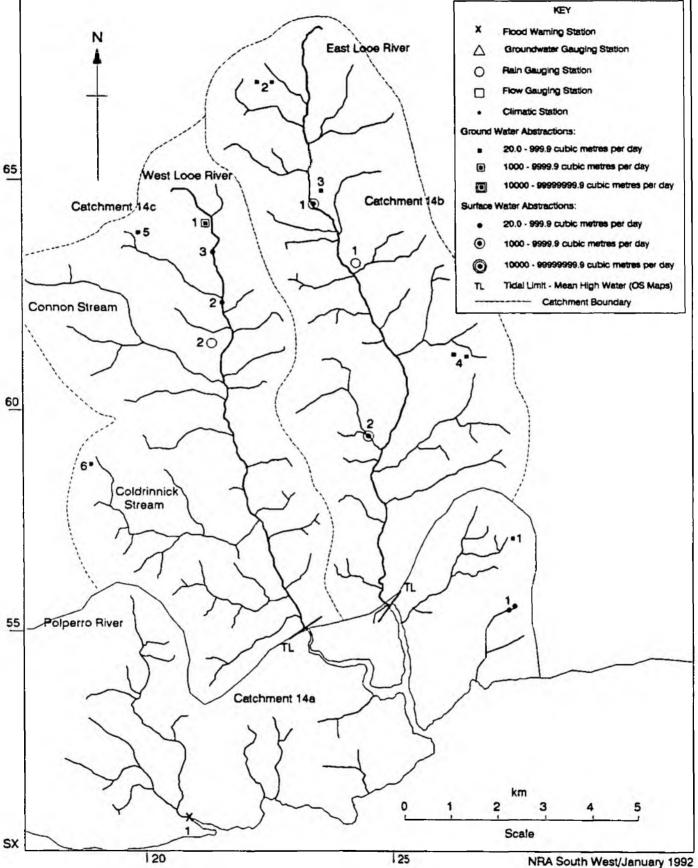
.....



SEATON CATCHMENT 13A

NO ADDITIONAL DETAILS REFERENCE LOCATION NGR RAIN GAUGING STATIONS 1\* RF375292 SX25406740 St Cleer Down WTW Climate Station 2\* RF375**396** Climate Station SX28205960 Tregastick FLOW GAUGING STATIONS (SURFACE) SX29955946 Trebrownbridge 1 SX25F064 Flood Warning Station Rain Gauge GROUNDWATER ABSTRACTION SITES (20.0 - 999.9 cubic metres per day) 171/G/41 SX31505920 Catchfrench Farm Spray Irrigation (Summer) 1 St German 2 171/G/43 SX24806870 Water Bottling Private: Water Bottling Plant, Ringstone, St. Cleer SURFACE WATER ABSTRACTION SITES (20.0 - 999.9 cubic metres per day) 171/S/12 SX28706160 Factory Farm Spray Irrigation (Summer) 1 Menheniot



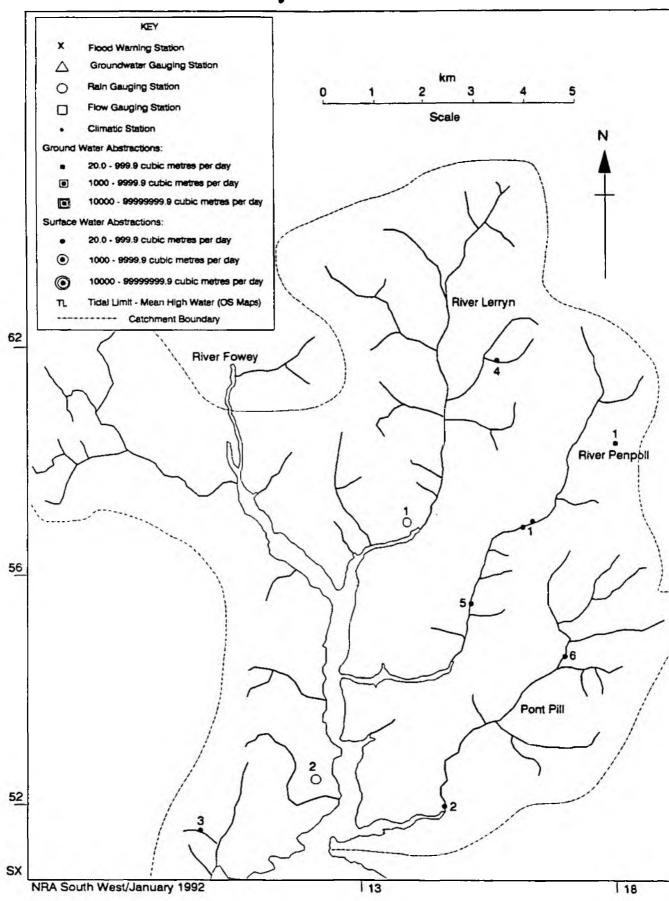


y 1992

Ì	LOOE	E CATCHMENT 1	4A, 14B & 14	IC						
	NO	REFERENCE	NGR	LOCATION	ADDITIONAL DETAILS					
	RAIN	N GAUGING STA	TIONS							
				Liskeard Lodge Hil	11					
	2	RF375746	SX20906140	Liskeard M Bodrane						
5		DD WARNING ST								
	1	039	SX20705100	Polperro						
	GROUNDWATER ABSTRACTION SITES									
		0 - 999.9 cu								
				Cleese Farm	Agriculture					
	-			Morval & Morval	Agriculture Private : Domestic					
				Barton Farm						
-				St Germans						
	2	172/G/19	SX22506680		Ariculture					
			SX23006680	St Cleer	Spray Irrigation (Summer)					
	3	172/G/20		Looe Mills Farm	Spray Irrigation (Summer)					
-				Liskeard						
	4	172/G/25	SX26706110	Lean Wood Park	Private : Holiday/Recreation/					
	-	177 /0 /40	SX26406130		Hotels					
	5	1/3/6/49		Pennant Farm Liskeard	Spray Irrigation (Summer)					
	6	173/6/50		Lands at Bocaddon	Acriculture					
	0	1/3/8/30	2X10/02000	Farm, Lanreath, &	Ayriculture					
				Lands at Trevawder	1					
L				Farm, Duloe	-					
				·						
	-	INDWATER ABS1	-							
		0.0 - 9999.9								
	1	173/G/47	SX21206370	Caduscott	Spray Irrigation (Summer)					
•				Dobwalls & Trewid] Liskeard	Land					
				Liskeard						
	SURF	ACE WATER A	STRACTION SI	ITES						
		0 - 999.9 cu								
_	1	173/S/7	SX27805600	Bucklawren Farm	Agriculture					
			-SX27705590	St Martin	-					
	2	173/S/8	SX21606240		Spray Irrigation (Summer)					
				Dobwalls						
	3	173/5/9	SX21406310	South Bosent	Spray Irrigation (Summer)					
				St Pinnock						
	SURFACE WATER ABSTRACTION SITES									
		0.0 - 9999.9								
	1	172/S/1			Private: Amenity Leat					
	-			Wools Ltd,	······································					
Ì				Lamellion						
	2	172/S/5	SX24405920		Pisciculture					
-				Duloe						

NRA South West/January 1992

# Fowey Catchment 15A

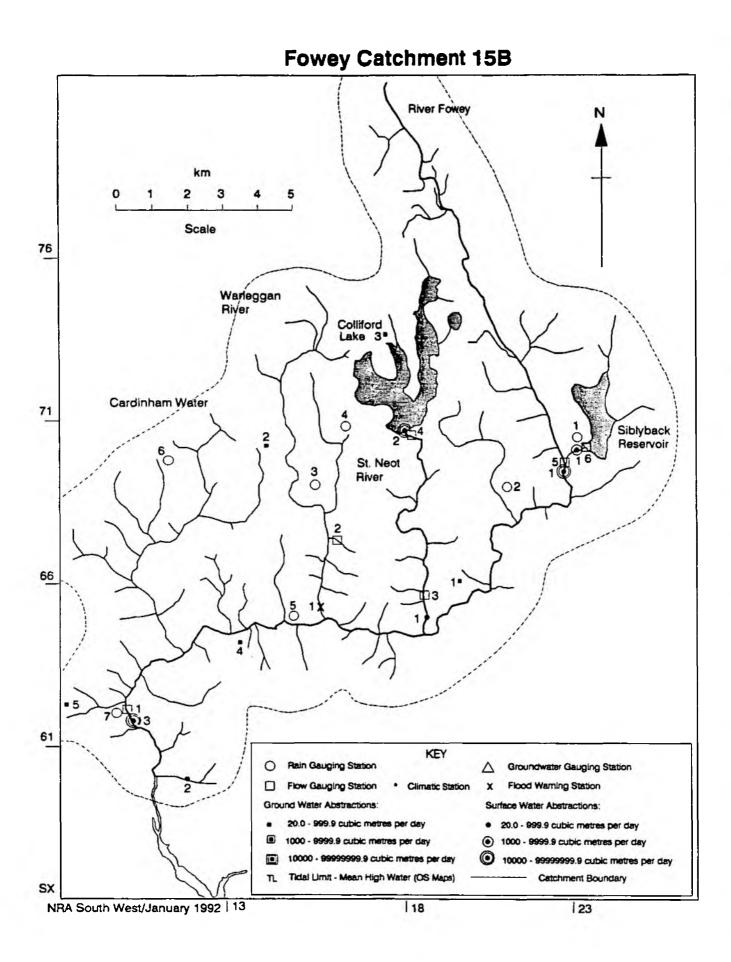


\_\_\_\_

### FOWEY CATCHMENT 15A

NO RE	FERENCE	NGR	LOCATION	ADDITIONAL DETAILS
1 RF	AUGING STA 376967 377089	TIONS SX13935725 SX12105200	Lerryn Tregoning Fowey Lawhyre	
	- 999.9 cu	RACTION SITE	per day)	
1 17	4/G/49	SX16105910	Brazemoor Farm Lanreath	Spray Irrigation (Summer)
		STRACTION SI		
	4/s/1	SX16005740 -SX16605750	Trebant	Spray Irrigation (Summer)
2 17	4/S/5	SX14405220		Industrial Processing: Water Power
	4/S/11	SX10105130	Menabilly Gardens Cottage, Fowey	Spray Irrigation (Summer) Agriculture
	4/5/12	SX15605980	Menaburle Farm Lands Boconnoc	Spray Irrigation (Summer)
1.1	4/S/13	SX15105570	Treire Farm Lanreath	Spray Irrigation (Summer)
6 17	4/S/15	SX17205470	Trefrawl Farm Lanreath	Spray Irrigation (Summer)

the second second



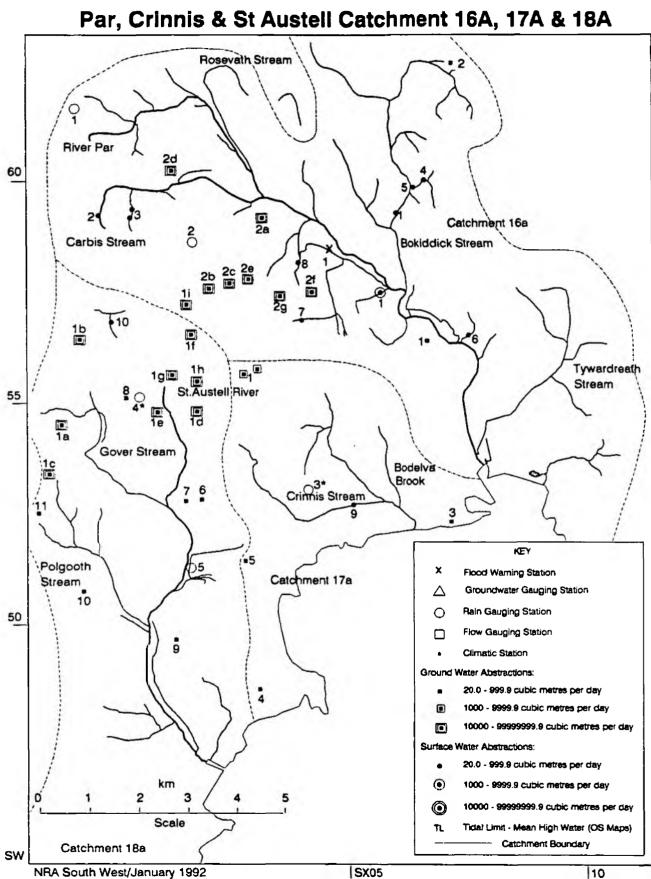
	FOWE	EY CATCHMENT	15B		
	NO	REFERENCE	NGR	LOCATION	ADDITIONAL DETAILS
	RAIN	GAUGING ST			
	1	RF376240	SX23107030	Trekeivesteps No2	
	2	RF376290	SX20606910	St Neot, Carpuan I	Farm
	3	RF376494	SX15706900	Warleggan	
	4	RF376507	SX16807070	St Neot	
-	5	RF376554	SX14506550	Mount Rivermead Fa	arm
1.10	6	RF376661	SX11107000	Cardinham B.A.	
	7	RF376747	SX09606240		
	FLOW	GAUGING ST	ATIONS (SURF)	ACE)	
	1	SX06F059	SX09776249		
	2	SX16F060	SX15936737		
	3	SX16F062	SX18436603		
	4	SX17F025	SX17967091		
	5	SX26F065	SX22736981		
	56	SX27F009	SX23287030		
- 1	0	57211009	5425207050	SIDIYDACK WEIL	
	FLOC	D WARNING ST	FATIONS		
	1	024	SX15206580	Wainsford	
_	GROU	INDWATER ABST	TRACTION SIT	ES	
	(20.	0 - 999.9 cu	ubic metres p	per dav)	
•	i	18/G/56		Polventon Farm St Neot	Agriculture
	2	18/G/58	SX13907040	North Maidenwell Cardinham, Bodmin	Agriculture
•	3	18/G/59	SX17007380	Coliford Leisure	Agriculture
	-	10/0/00	DA1 / 00 / 500	St Neot	Private: Hotels/Holidays/
				Liskeard	Recreation
		10 (0 (0 )	CV1 2706 400		
-	4	18/G/83	SX12706490	Hawks Tor Kiln	Pisciculture
_	-			Cardinham	
	5	18/G/94	SX07706260	Tredinnick Farm	Agriculture
				Lanhydrock	
				Bodmin	
			STRACTION SI		
	-		bic metres p		
	1	18/5/36	SX18506550	Pengelly Barton St Neot	Spray Irrigation (Summer)
	2	18/5/42	SX11206030	Restormel Golf Club, Lostwithiel	Spray Irrigation (Summer)
			STRACTION SI		
	(100		) cubic metre		
	ì	18/5/34	SX23107030		South West Water PLC

\*\*\*\*\*\*

FOWEY CATCHMENT 15B (cont)

.

NO	REFERENCE	NGR	LOCATION	ADDITIONAL	DETAILS
		ABSTRACTION S 99999.9 cubic	ITES metres per day)		
		<b>SX22706980</b>		South West	Water PLC
2	18/S/35	SX17907110	Colliford Lake	South West	Water PLC
3	18/5/40	SX09706240	R. Fowey at Restormel	South West	Water PLC




PAR, CRINNIS & ST AUSTELL CATCHMENTS 16A, 17A & 18A NO LOCATION ADDITIONAL DETAILS REFERENCE NGR RAIN GAUGING STATIONS RF377162 SW99006070 Roche 1 **RF377222** SX01505850 2 Bugle 3\* St Austell Bethel Climate Station RF377449 SX04105320 RF377504 SX00205590 Climate Station <u>۸</u> \* Carthew **RF**377570 5 SX01105090 St Austell STW FLOOD WARNING STATIONS 1 014 SX04705830 Luxulyan GROUNDWATER ABSTRACTION SITES (20.0 - 999.9 cubic metres per day) Private : Domestic 1 191/G/65 SX06305620 Little Prideaux Prideaux Estate Agriculture Lands & 4 other Properties, St Blazey 2 SX06506250 Lesquite Farm & 191/G/71 Agriculture Private : Domestic Properties on Lanhydrock Estate, Lanhydrock SX07205270 Premises of ECCI 3 192/G/10 Industrial Processing : Par, St Austell Quarrying ۵ Watering Lane 192/G/11 SX02204880 Spray Irrigation (Summer) Nursery, Pentewan SX02505120 St Austell RFC 5 Spray Irrigation (Summer) 192/G/12 6 193/G/9 SX01705290 St Austell BreweryIndustrial Processing : Co Ltd, St AustellFood and Drink 7 193/G/10 SX01105300 St Austell BreweryIndustrial Processing : Co Ltd, St AustellFood and Drink B SX00005500 Greensplatt Works Industrial processing : 193/G/21 St Austell Quarrying SX01104970 Managwins Farm & Agriculture g 193/G/23 5 other propertiesPrivate : Domestic St Austell 193/G/24 SX99105040 Van Vean 10 Agriculture Polgooth Private: Domestic SW98205250 Blackpool Dryers Industrial Processing: Misc 11 193/G/32 St Mewan GROUNDWATER ABSTRACTION SITES (1000.0 - 9999.9 cubic metres per day) SX02605520 Great Carclaze 192/G/8 Industrial Processing : 1 SX03105550 Quarrying GROUNDWATER ABSTRACTION SITES (10000.0 - 99999999.9 cubic metres per day) 193/G/26 a SW98405450 Blackpool, Blackpool Industrial Processing : b SW99405530 Dryer, St Longstone Quarrying c SW98405360 Gunheath, Littlejohns d sx01305490 Wheal Martyn & water e SX00705500 undertaking to f SX00905700 Berk Ltd. g SX00605640 h SX01205620 i SX00505740

NRA South West/January 1992

-

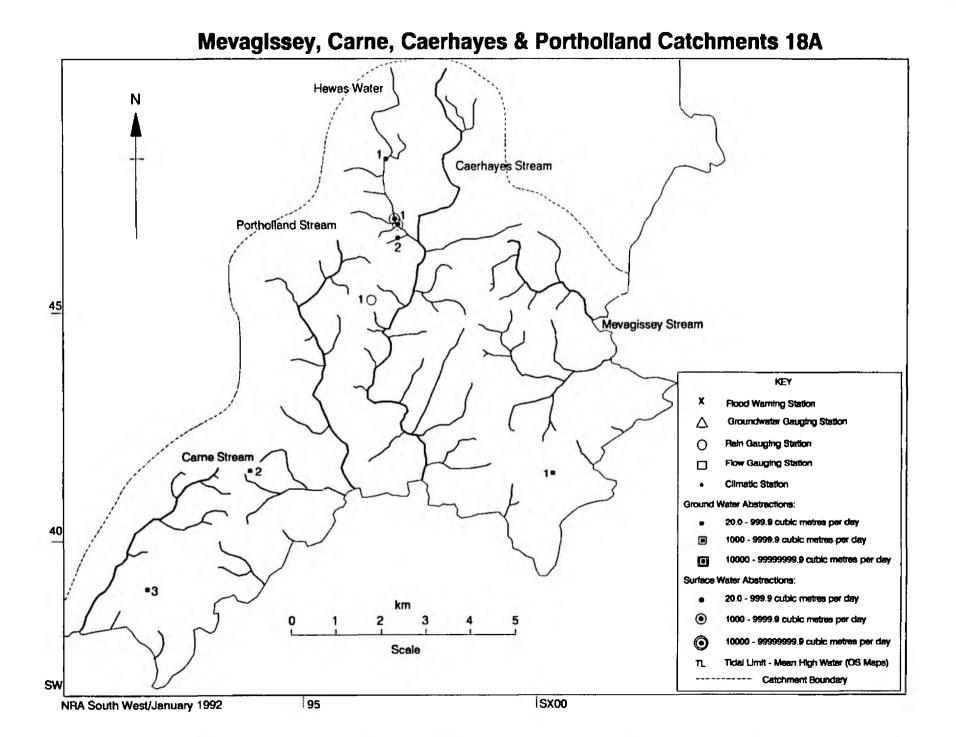
PAR	, CRINNIS &	ST AUSTELL C	ATCHMENTS 16A, 17A	& 18A (cont)
NO	REFERENCE	NGR	LOCATION	ADDITIONAL DETAILS
		STRACTION SIT		
(10		999999.9 cubic	metres per day)	
2	191/G/66	a SX02505870 b SX00705750 c SX01105770 d SX00906000 e SX01705770 f SX03505720	Goonbarrow and Rocks	Industrial Processing : Quarrying
		g SX02505710		
CITE		ABSTRACTION S	THEC	
	1.0 - 999.9			
1	191/S/2	SX05505900		Industrial Processing :
-	191/0/2	0.0000000000	Luxulyan	Quarrying
2	191/S/26	SW99505890		Industrial Processing :
	, -, -,		Works, Roche	Quarrying
3	191/S/27	SX00105850		Industrial Processing :
		SX00005890		Quarrying
4	191/S/41	SX06305970	Tregantle Lanlivery	Spray Irrigation (Summer)
5	191/S/42	SX06005970	Rosney Farm	Pisciculture
-	, _,		Lanlivery	
6	191/S/43	SX07205640	Pontsmill Works	Industrial Processing :
				Quarrying
7	191/S/44	SX03305670		Pisciculture
_			& Fly Fishery	
8	191/S/45	<b>SX03305780</b>	Sand works at Treskilling Downs Luxulyan	Industrial Processing: Misc
9	192/5/4	SX05305280		tIndustrial Processing :
•		2	Depot, St Austell	
10	193/5/9	SW99705660	Gunheath Works	Industrial Processing : Quarrying

SURFACE WATER ABSTRACTION SITES (1000.0 - 9999.9 cubic metres per day) 1 191/S/29 SX05205740 Pontsmill Works Industrial Processing : Water Power

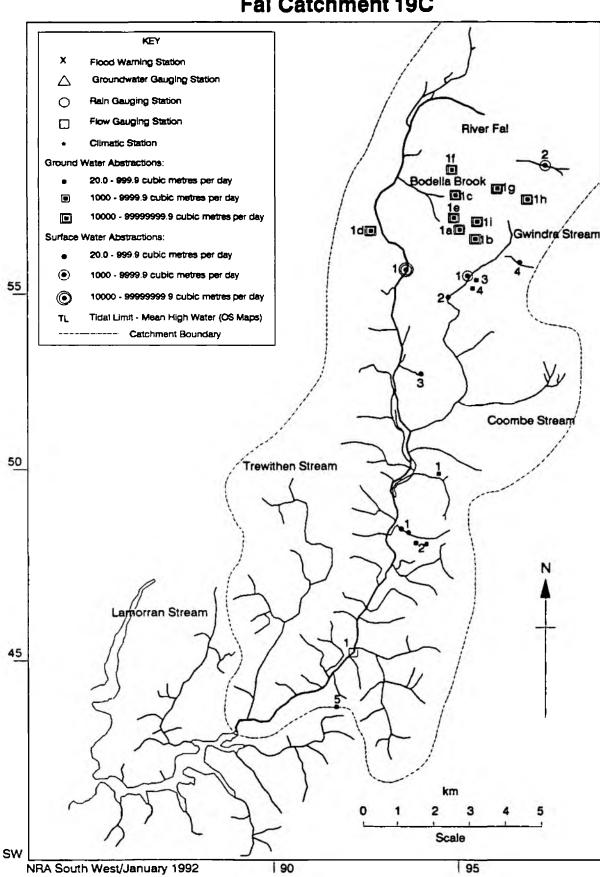


-

.



MEVAGISSEY, CARNE, CAERHAYES & PORTHOLLAND CATCHMENTS 18A NO REFERENCE NGR LOCATION ADDITIONAL DETAILS RAIN GAUGING STATIONS RF377808 1 SW96304520 Tregony T. Farm GROUNDWATER ABSTRACTION SITES (20.0 - 999.9 cubic metres per day) 1 194/G/32 SX00404160 Green Hollow Agriculture Gorran Haven Spray Irrigation (Summer) St Austell 2 194/G/53 SW93504130 Tretheake Manor Agriculture Tourist Park, Private : Holiday/Recreation/ Veryan Hotels 194/G/55 3 SW91103900 Carne Farm & Agriculture Nare Head Hotel Private : Holiday/Reacreation/ Veryan Hotels SURFACE WATER ABSTRACTION SITES (20.0 - 999.9 cubic metres per day) SW96804830 1 194/S/9 Trencreek Farm **Pivate:** Amenity Leat Hewaswater Pensagillas Farm Pisciculture 2 194/5/62 SW97004640 St Ewe/Creed SURFACE WATER ABSTRACTION SITES (1000.0 - 9999.9 cubic metres per day) 194/5/61 SW96904670 Pensagillas Farm Pisciculture 1 SW97004660 St Ewe/Creed

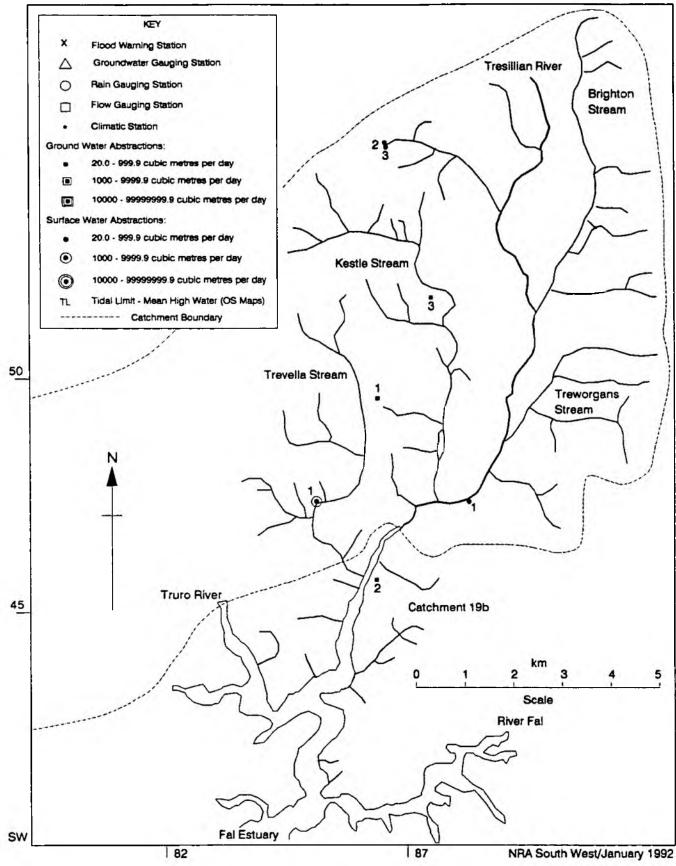


# Fal Catchment 19C

FAL CATCHMENT 19C

NO	REFERENCE	NGR	LOCATION	ADDITIONAL DETAILS
			ACE)	
1	SW94F056	TATIONS (SURF SW92074474		Flood Warning Station
		STRACTION SIT		
(20		cubic metres		•
1	20/G/32	SW94404970		Agriculture
2	20/G/89	CW0/10/700	Grampound, Truro Manor Tannery	Industrial Processing: Misc
۷	20/0/09	SW94304790		industrial riocessing. mat
		3434304730	Grampound	
3	20/G/90	SW95905520		Industrial Processing :
5	20/0/90	5495905520	& Central Power	Quarrying
			Station, St Steph	
			in Brannel	
4	20/G/93	SW95805500		Industrial Processing: Misc
•	20/0/55	011990099900	ECCI, St Stephen	
			in Brannel	
5	21/G/219	SW91804290		Agriculture
-		0,,,10042,00	Tregony, Truro	Private: Holidays/Hotels/
				Recreation
GRO	UNDWATER ABS	STRACTION SIT	ES	
			metres per day)	
1		sw95405690	Dorothy, Gothers	Industrial Processing:Quarrying
-			Dubbers, Trevisco	
			Melbur & Wheal Re	
		1 SW92205650		
		e SW95005690		
		E SW96405820		
		SW96905750		
		n SW98705740		
		SW95505680		
		ABSTRACTION S		
(20		cubic metres		
1	20/5/11		Manor Tannery	Industrial Processing:Misc
		-SW93604800	Fore Street	
			Grampound	
2	20/S/44	SW94905460	Tregaragus Works	
			St Stephen in	Quarrying
			Brannel	
3	20/S/45	SW94005240	Resugga Farm	Spray Irrigation (Summer)
			St Stephen in Bra	nnel
4	20/S/47	SW97205550		Industrial Processing :
	, .		Station	Quarrying
		ABSTRACTION S		
(10)		.9 cubic metr		
1	20/S/19	SW95805550	Central Power	Industrial Cooling :
			Station	Quarrying
2	20/S/14	SW98105910	Goverseth Works	Industrial Processing :
				Quarrying
SUR	FACE WATER A	ABSTRACTION S	ITES	
(10	000.0 - 9999		metres per day)	
1	20/S/26	SW93305510	Melbur Works	Industrial Processing :
				Quarrying
				_
A So	uth West/Jar	nuary 1992		
	,	-		

### **Tresillian Catchment 19D**



#### TRESILLIAN CATCHMENT 19D

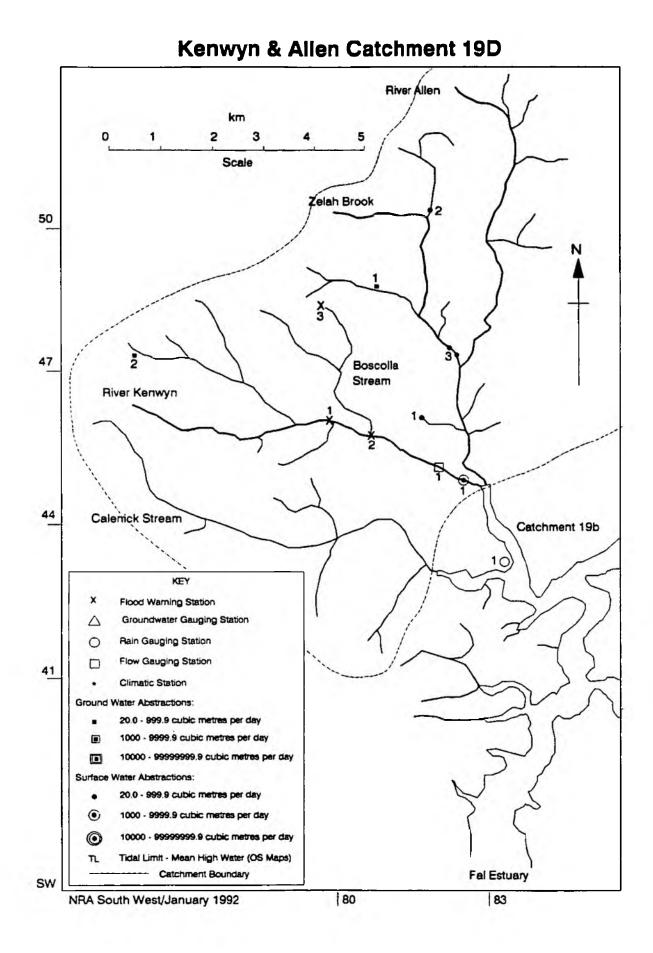
\_\_\_\_\_

-----

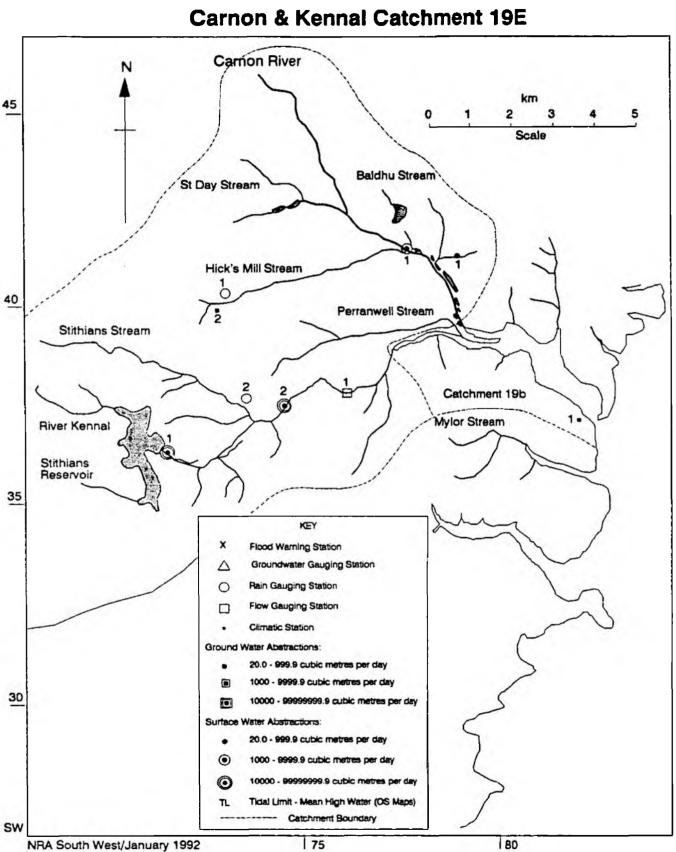
	TRE	SILLIAN CAT	ICHMENT 19D		
	NO	REFERENCE	NGR	LOCATION	ADDITIONAL DETAILS
	GRO	UNDWATER AN	STRACTION SIT	ES	
	(20	.0 - 999.9	cubic metres	per day)	
	1	21/G/128	SW86304930	Trehane Vean	Agriculture
				Probus, Truro	
	2	21/G/149	SW86404480		Agriculture
-				St Michael Pentev	il
-	_			Truro	
	3	21/G/169	SW87405140		Agriculture
				Ladock, Truro	Private: Domestic
	SUR	FACE WATER	ABSTRACTION S	ITES	
			cubic metres		
-	1	21/5/16			Pisciculture
		, ,		Probus, Truro	
	2	21/5/20	SW86405460	The White House	Spray Irrigation (Summer)
				Trevilson	
				St Newlyn East	
	3	21/S/25	SW86405460		Spray Irrigation (Summer)
				Market Garden	
-				Newquay	
	SIIP	FACE WATER	ABSTRACTION S	TTES	
			9.9 cubic metr		
	1	21/S/26	SW84804670-	Peninsula Course	Pisciculture
_	*	21/0/20	SW84704630		
			0001/01000	St Clement	
				De cremette	

------

NRA South West/January 1992

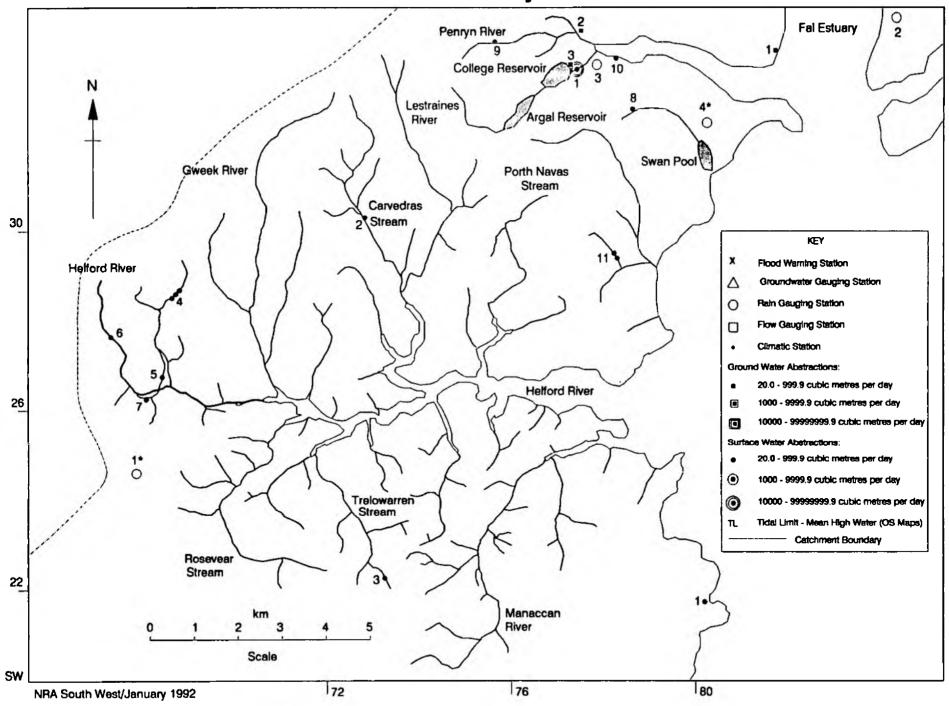


KENW	VYN & ALLEN C	ATCHMENTS 19	סו	
NO	REFERENCE	NGR	LOCATION	ADDITIONAL DETAILS
RAIN 1	N GAUGING STA RF378768		Newham Pumping Sta	ation
FLOW 1	V GAUGING STA SW84F054	TIONS (SURFA SW81984503		Flood Warning Station
FLOC 1 2 3	DD WARNING S1 008 009 010			5 Stage Stage Rain Gauge
(20. 1		bic metres p SW80504880 SW80604890	ber day) Killivose St Allen	Agriculture
2			Kenwyn	Spray Irrigation (Summer)
	ACE WATER AE			
1	.0 - 999.9 cu 21/5/21	SW81604620		Spray Irrigation (Summer)
2	21/5/23	SW81305020	Ventontrissick Trout Farm, St All	Pisciculture len
3	21/5/24	SW82004770 -SW82304740	Woodpark Farm	Spray Irrigation (Summer)
(100	FACE WATER AB	cubic metre	es per day)	
1	21/5/13	SW82104500		Private : Miscellaneous Spray Irrigation (Summer) Private : Amenity Leat



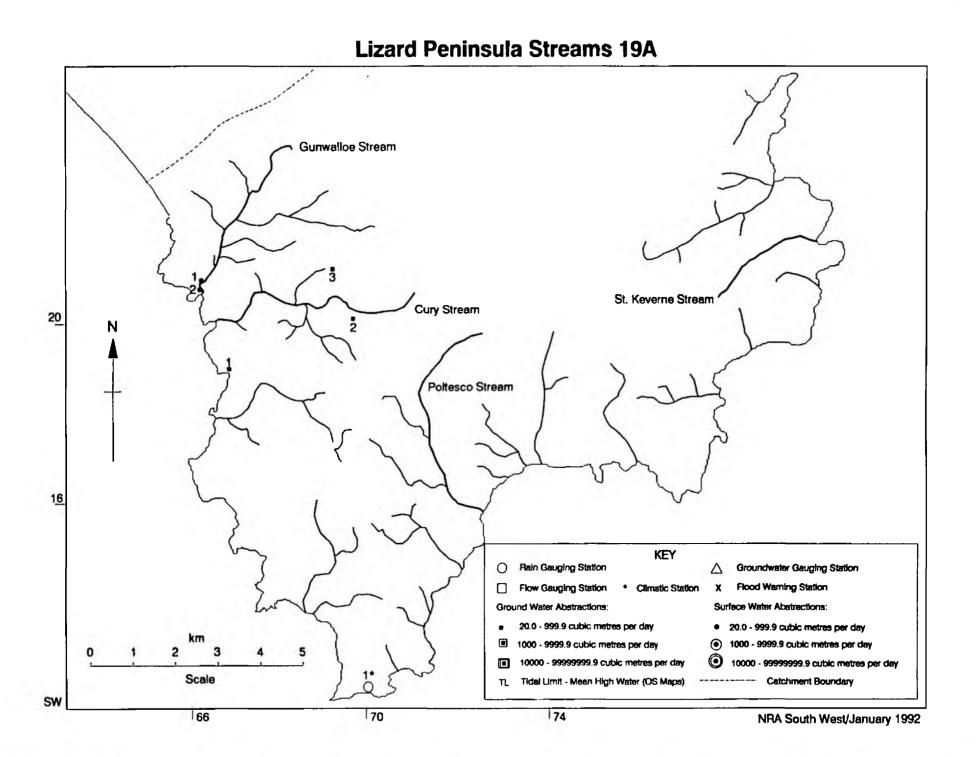
	CARN	NON &	KENNAL	CATCHMENTS 1	9E			
-	NO	REFER	RENCE	NGR	LOCATION	ADDITIONAL	DETAILS	
	RAIN 1 2	<b>RF37</b> 9	GING STA 9372 9547	TIONS SW73704020 SW73803710				
	FLOV 1	V GAUC SW731		TIONS (SURFA SW76203765				
		.0 - 9		TRACTION SITE bic metres p SW81403650		Agriculture		
	2	22/G,	/176	SW73403930	Trevince/Govorrow Farms, Gwennap & Keepers Cott, Litt Trevince & Squires Cott, Ting Tang Cott & Comford Hou	Private : D :le ;		
	-		999.9 cu	STRACTION SI bic metres p SW79004090		<b>P</b> rivate : H Hotels	oliday/Recr	eation/
			- 9999.9	STRACTION SI cubic metre SW77504120	es per <b>d</b> ay)	Industrial Quarrying	Processing	:
			- 33333	STRACTION 51 9999.9 cubic SW71803630	metres per day)	South West	Water PLC	9
	2	22/S,	/29	SW74503690 SW74803720	River Kennal	South West	Water PLC	

Helford & Fal Estuary Catchment 19A



### HELFORD CATCHMENT 19A

	NO	REFERENCE	NGR	LOCATION	ADDITIONAL DETAILS
	RATH	N GAUGING ST	ATIONS		
	1*	RF380837	SW67602530	RNAS Culdrose	Climate Station
	2	RF378025	SW85103500	St Mawes T. Farm	
	3	RF379706	SW77803370	Penryn Reservoir	
	4*	RF379758	SW80203230	Falmouth	Climate Station
_					
			BSTRACTION S		
	-		ubic metres p		
	1	231/5/32	SW80402180	Porthkerris Farm	Spray Irrigation (Summer)
_	2	221 /0 /41	SW73003010	St Keverne	Industrial Proposing (
	2	231/5/41	SW/3003010	Bosahan Quarry Constantine	Industrial Processing : Quarrying
	3	231/5/42	SW73502220	Trewince Farm	Spray Irrigation (Summer)
	3	231/3/42	5475502220	St Martin	Spray Inigación (bundler)
	4	231/S/10	SW68602870	Grambla Farm	Spray Irrigation (Summer)
	•	231/0/10	SW68502860	Wendron	
			SW68602860		
	5	231/5/24	SW68102730	Pollard Farm	Spray Irrigation (Summer)
				Gweek	• • •
	6	231/5/40	SW67102770	Tresprison Farm	Spray Irrigation (Summer)
-		-		Helston	
	7	231/5/43	SW67902650	Mellangoose Mill	Pisciculture
	•			Fishery, Wendron	
	8	231/5/38	SW78403200	Menehay Farm	Spray Irrigation (Winter)
				Budock Water Falmouth	
	9	221 /6 /10	SW76603480	Tremough Convent	Private:Schools/Charities/
	3	231/5/19	SW/0003400	Mabe Burnthouse	Sports Establishments
				Penryn	aporta Latabilanmento
	10	231/5/21	SW78003480		Industrial Processing:Misc
				Hygenic Steam Laur	
				The Praze	2
	11	231/5/8	SW78102990	Rosemerryn Farm	Agricultural Spray Irrigation
			SW78503030	Budock Water	• • • • •
				Falmouth	
			BSTRACTION S		
	-		9999.9 CUDIC	metres per day)	South Most Water BLC
	1	231/5/14	SW///033/0	College Reservoir	South West Water PLC
				correge Reservorr	
	GROI	INDWATER ABS	TRACTION SIT	ES	
			ubic metres		
	i	231/G/130	SW82003390		Agriculture
		•		Trefusis Barton	Spray Irrigation (Summer)
				Farm, Penryn	
	2	231/G/226	SW78303520	Gabbous Nursery	Agriculture
_	1			Penryn	Agriculture:Water Power
	3	231/G/193	SW77403370		Agriculture
				Kernick Road	Private:Animals
					Private:Holiday/Recreation/ Hotels
					noters

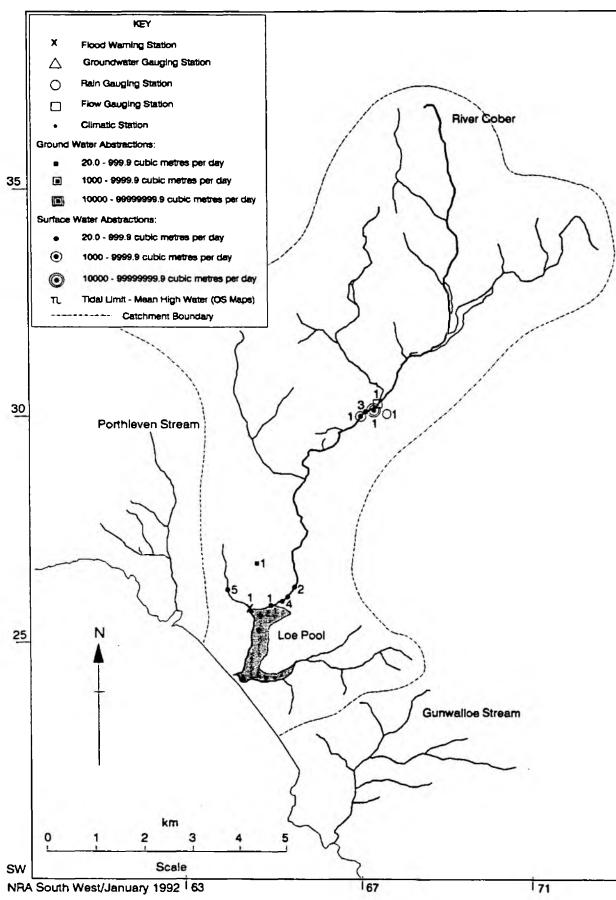


LIZARD PENINSULA STREAMS 19A

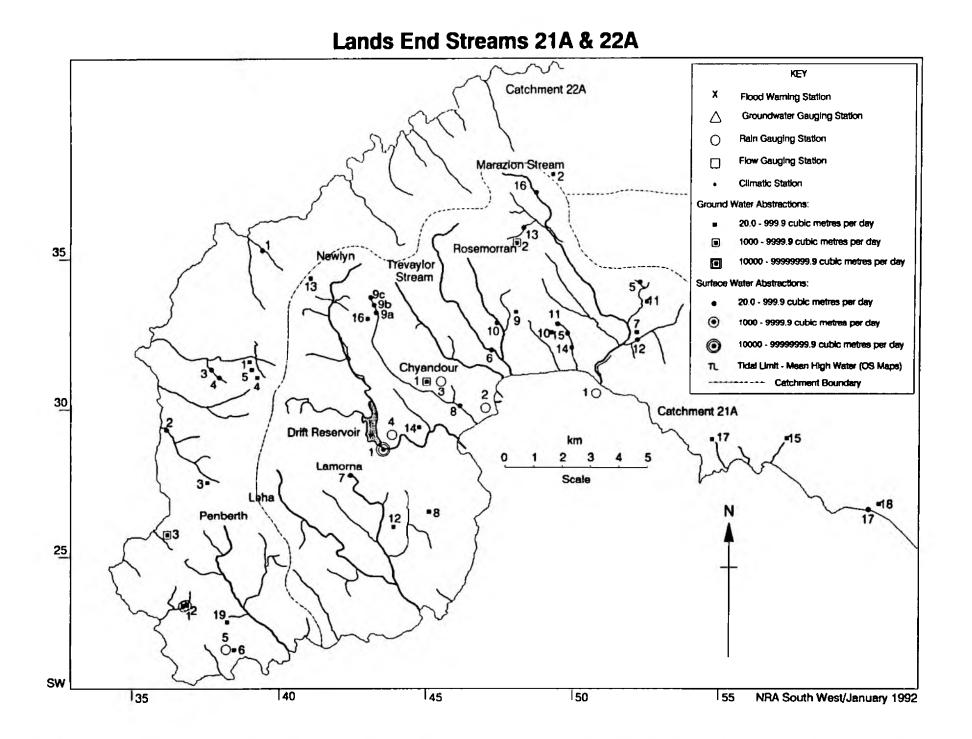
-	NO	REFERENCE	NGR	LOCATION	ADDITIONAL DETAILS
		N GAUGING STA RF380483	ATIONS SW70101190	Lizard	Climate Station
	GROU	INDWATER ABST	FRACTION SITE	S	
	(20.	0 - 999.9 cu	ubic metres p	per day)	
_	1	231/G/190	SW67001890	Kerrow, Mullion	Spray Irrigation (Summer)
ł	2	231/G/191	SW69802020	Camping Site Franchis, Cury Cross Lane	Private : Holiday/Recreation/ Hotels
	3	231/G/210	SW70002110	Farm, Tregaddra	Private : Holiday/Recreation/ Hotels Private : Domestic Agriculture
	SURF	ACE WATER AN	STRACTION SI	TES	
	(20.	0 - 999.9 cu	ubic metres p	per dav)	
	1	231/5/36	SW66202090	Winnianton, Cury Cross, Helston	Spray Irrigation (Summer)
1	2	231/5/37	SW66102080		Spray Irrigation
				-	

NRA South West/January 1992

# **Cober Catchment 20A**



	СОВІ	ER CATCHMENT	20A		
•	NO	REFERENCE	NGR	LOCATION	ADDITIONAL DETAILS
	RAIN 1	N GAUGING STA RF379922		Wendron WTW	Flood Warning Station
	FLOV 1	N GAUGING STA SW63F042	ATIONS (SURFA SW67573112		
	FLOC 1	DD WARNING S 004	IATIONS SW64602560	Loe Pool	
			TRACTION SIT		
	(20. 1	.0 - 999.9 ct 232/G/120	ubic metres p SW64602660	per day) Penventon Farm Helston	Agriculture
			BSTRACTION SI ubic metres p		
	1	232/5/2		Higher Lanner Porthleven	Spray Irrigation (Summer)
	2	232/5/3	SW65502730	Helston Cattle Market	Industrial Processing: Misc
	3	232/5/12	SW67603110	Helston Council Roads	Private: Amenity Leat
	4	232/5/15	SW65302610 SW65202570	Lower Nansloe Farm, Helston	<b>S</b> pray Irrigation (Summer)
	5	232/5/19			Spray Irrigation (Summer)
			BSTRACTION S 9 cubic metre SW67403090		Pisciculture
				Sithney	
			BSTRACTION SI 9999.9 cubic	ITES metres per day)	
	1	232/5/14		River Cober at Wendron	South West Water PLC



LANDS END STREAMS 21A & 22A

	NO	REFERENCE	NGR	LOCATION	ADDITI	ONAL DETAIL	.S
-	RATH	N GAUGING S	TATIONS				
	1	RF380967	SW51603000	St Michael's Mount	E		
	2	RF381210	SW47303000	Penzance, P.G	-		
100	3	RF381232	SW45003130	Trengwainton House	P.		
	4	RF381316		Drift WTW	-		
	5	RF381518	SW38502260	Porthcurno			
-	SURE	ACE WATER	ABSTRACTION S	ITES			
			cubic metres p				
	1	251/5/14	SW39403530	Chyrose Farm, Pendeen,	Spray	Irrigation	(Winter)
				Penzance			
	2	251/S/15	SW35902930	Boscregan Farm,	Sprav	Irrigation	(Summer)
		, _,		St Just,			
				Penzance			
	3	251/S/18	SW37403160	Boscregan Farm,	Sprav	Irrigation	(Winter)
				St Just,	• •	5	
1				Penzance			
	4	251/S/28	SW37703120	South Bosvargus	Spray	Irrigation	(Summer)
		, ,		Farm, St Just,		2	
				Penzance			
-	5	24/S/1	SW52703420	Polgrean,	Spray	Irrigation	(Summer)
				Canonstown,		2	
				Hayle			
1	6	24/5/25	SW47703180	Helnoweth	Spray	Irrigation	(Summer)
				Nurseries, Gulval,		2	
				Penzance	•		
	7	24/5/28	SW42502850	Trevorian Farm,	Spray	Irrigation	(Winter)
-				Sancreed,		2	•
				Penzance			
	8	24/5/38	SW46103010	Polgoon, Penzance	Spray	Irrigation	(Summer)
	9a	24/5/39	SW43403310	Madran,	Agricu		
	9b	24/5/39	SW43303360	Penzance	Privat	e: Domestic	
	9c	24/5/39	SW43303380				
	10	24/5/47	SW47603300	Kenegie Home Farm,	,Spray	Irrigation	(Winter)
				Madron		-	
	11	24/S/48	SW49603310	Tregadjack Farm,	Spray	Irrigation	(Winter)
		•		Ludgvan		-	
	12	24/5/49	SW52603210	Truthwall Farm,	Spray	Irrigation	(Summer)
				Truthwall,		-	
				Long Rock,			
				Penzance			
-	13	24/5/51	SW48703620	Georgia Farm,	Spray	Irrigation	(Winter)
				Towednack	- 4	-	- · · ·
	14	24/5/52	SW50303200	Varfell Farm,	Spray	Irrigation	(Summer)
		· •		Ludgvan		-	•
	15	24/5/54	SW50003280	Rosé-in-Vale,	Spray	Irrigation	(Winter)
		· •		Ludgvan		-	•
100	16	24/5/55	SW48903740	Coarse Fishery	Piscic	ulture	
			SW49003730	at Lower Amalwhide			
				Farm, Towednack			
	17	24/S/50	SW61202680	Tremearne, Breage	Spray	Irrigation	(Summer)
				Helston	• •		

LAN	DS END STREA	MS 21A & 22A	(cont)	G (1
NO	REFERENCE	NGR	LOCATION	ADDITIONAL DETAILS
	FACE WATER A 00.0 - 9999. 251/s/13	9 cubic metre		Spray Irrigation (Summer)
2	251/S/29	SW36402400	Skewjack Farm, St Levan	Spray Irrigation (Summer)
SUR	FACE WATER A	BSTRACTION S	ITES	
			metres per day)	
1	24/5/31	SW43702880	Drift Reservoir	South West Water PLC
GRO	UNDWATER ABS	TRACTION SIT	ES	
(20	.0 - 999.9 c	ubic metres	per day)	
1	24/G/64	SW38303160	English China	Industrial Processing :
			Clay, Lower	Quarrying
2		CT140402700	Bostraze Works, S	
2	25/G/67	SW49403780	St Ivel Limited, St Erth Creamery, Canonstown, Hayle	Industrial Processing : Food and Drink
3	25/G/69	SW37602770	Tregillian farm, St Buryan, Penzance	Spray Irrigation (Summer)
4	25/G/71	SW39103100		yIndustrial Processing:Quarrying
5	251/G/74	SW38403140	English China Clay, Lower Bostraze Works, S	Industrial Processing : Quarrying t Just
6	251/G/107	SW38402260		s Private: Schools/Charities/
U	251/3/10/	5450402200		Sports Establishments
7	24/G/22	SW53203250	Trenewjack Farm,	Agriculture
			Marazion, 12	Private: Domestic/Holiday/
				Recreation/Hotels
			Golden Sands	
8	24/G/41	SW45902700	Caravan Park 8 Harbour Block,	Agriculture
0	24/0/41	3443902700	Newlyn,	Industrial Processing: Misc
			Penzance	Industrial Cooling: Misc
9	24/G/108	SW48203320	Kenegie Home	Spray Irrigation (Winter)
3	24/0/100	5440203520	Farm, Gulval	opidy inigation (winter,
10	24/G/109	SW49903290	Tregadjack Farm, Ludgvan	Spray Irrigation (Summer)
11	24/G/113	SW52903360	Rosevidney	Agriculture
-			Barton, EÎm Cottage and 12 Holiday units, Ludgvan	Private: Domestic/Hotels/ Recreation/Holidays

	LANI	DS END STREAM	15 21A & 22A	(cont)		
	NO	REFERENCE	NGR	LOCATION	ADDITIONAL DETAILS	
		JNDWATER ABSI .0 - 999.9 cu				
f	12	24/G/117	SW43702710	Kerris Farms Chyandour Penzance	Agriculture Private: Domestic	
	13	24/G/119	SW41303400	Great Bosullow, Madron, Penzance	Spray Irrigation (Summer)	
	14	24/G/124	SW44902940 SW44602980 SW44702970 SW44802960 SW44802940 SW44602980	Newlyn Harbour Newlyn	Industrial Processing: Misc	
	15	24/G/125	SW57902890	Praa Sands, Caravan Park, Breage	Private: Hotels/Recreation/ Holidays	
	16	24/G/127	SW43103260	Penhale Farm, Madron, Higher and Lower Trewern, Trevean Farm and Boswarva Farm	Agriculture Private: Domestic	
	17	24/G/130	SW55502910	Lower Rosudgeon, Penzance	Agriculture	
	18	24/G/132	SW62702690	Treza Farm Sitherey	Spray Irrigation (Summer)	
	19	251/G/115	SW38102380	Chegwidden Farm Porthcurno	Spray Irrigation (Summer)	
	GROUNDWATER ABSTRACTION SITES (1000.0 - 9999.9 cubic metres per day)					
	1 2	24/G/75	SW45103100	Porteggan Well English China Clay, Bakers Pit	South West Water PLC Industrial Processing : Quarrying	
	3	251/G/110	SW36402530 SW36302600 SW36802440	Skewjack Farm Sennen, Penzance	Spray Irrigation (Summer)	

KEY X Flood Warning Station St lves Bay N Groundwater Gauging Station  $\Delta$ 0 Rain Gauging Station Catchment 22a 8 Flow Gauging Station 40 2 **Climatic Station** . 7. Ground Water Abstractions: 617 20.0 - 999.9 cubic metres per day 1000 - 9999.9 cubic metres per day 6 15 10000 - 99999999.9 cubic metres per day O 4 4 6. Surface Water Abstractions: TL 53 20.0 - 999.9 cubic metres per day . 16. 0 1000 - 9999.9 cubic metres per day Nance Stream 10000 - 99999999.9 cubic metres per day 0 Tidal Limit - Mean High Water (OS Maps) 35\_ TL .10 •12 Catchment Boundary 8 11 .... St Erth Stream Angarrack Stream TL **River Hayle** Catchment 22b 12 15 13 14a14c 14d 9a km 3 2 5 Scale 9b 9b Mill Pool Stream SW NRA South West/January 1992 55 60

Hayle Catchment 22A & 22B

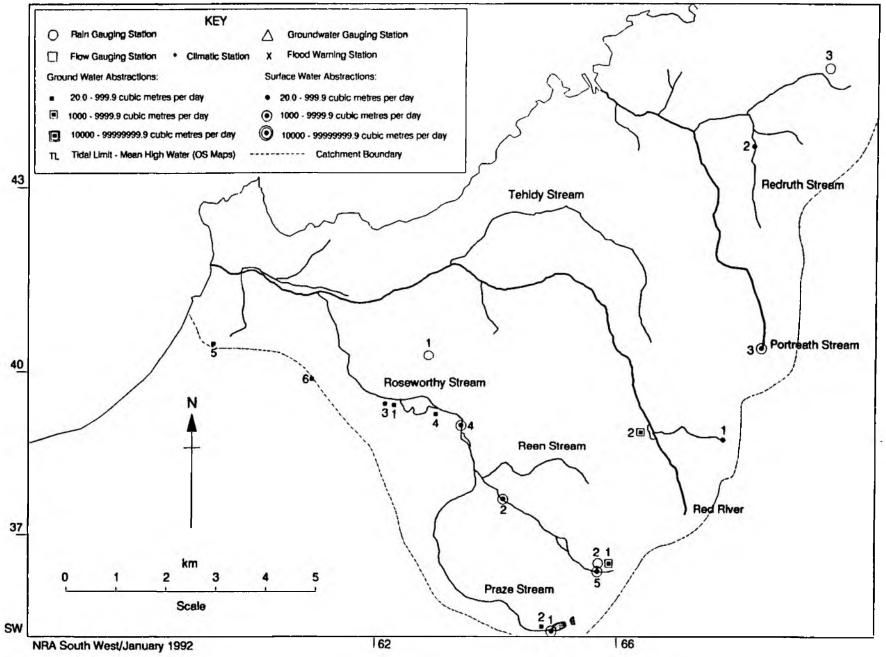
HAYLE CATCHMENT 22A

NO	REFERENCE	NGR	LOCATION	ADDITIONAL DETAILS	
Flov 1	V GAUGING STA SW53F051	ATIONS (SURF) SW54923413			
SURE	ACE WATER A	STRACTION S	ITES - 10/06/91	-	
		bic metres p SW53803700		Spray Irrigation (Winter)	
2	251/S/19	SW57303580	Trethingey Farm, 24 Wheal Alfred	Spray Irrigation (Summer)	
3	251/S/20	SW58703670	Road, Hayle Drannack Mill Farm, Gwinear	Spray Irrigation (Summer)	
4	251/S/21	SW589380- SW59703810	Polkinghorne Manor, Hayle	Spray Irrigation (Summer)	
5	251/5/24	SW56903600	Trewoone Farm, 9 Strawberry Lane,	Spray Irrigation (Winter)	
6	251/S/25	SW59003960	Hayle Trevarnon Farm, 20 Prosper Hill, Gwithian	Spray Irrigation (Summer)	
7	251/S/26	SW56703590	Tolroy Farm, Tolroy	Spray Irrigation (Winter)	
8	251/5/27	SW54003640	Trevethoe, Hayle	Industrial Processing: Misc Private: Domestic/Holiday/ Recreation/Hotels	
_				Spray Irrigation (Summer)	
9a 9b	252/S/6 252/S/6	SW57003160 SW575301- SW57103120	Petallock Farm, Bostrase, Millpool	Spray Irrigation (Summer) Spray Irrigation (Summer)	
10	252/5/9	SW57603200	Bosence Farm,	Spray Irrigation (Summer)	
11	252/S/18	SW55703330	St Hilary Porthcollum Farm, St Erth	Spray Irrigation (Summer)	
 12	252/5/21	SW55503540	St Erth, Hayle	Spray Irrigation (Winter)	
13	252/5/23	SW57403160	Trescowe Farm, Breage	Spray Irrigation (Summer)	
14	252/5/27	SW57203040	Chyrase Farm, St Hilary	Spray Irrigation (Summer)	
15	251/S/31	SW51203730	Trink Farm Trink, St Ives	Agriculture Private: Domestic Agriculture: Water Power	
SURFACE WATER ABSTRACTION SITES					
(100 1 2	00.0 - 9999.9 252/s/22 252/s/04		es per day) River Hayle Manor Mill, Crowan	South West Water PLC Private: Water Power	
		STRACTION SI 9999.9 cubic SW54803430	ITES metres per day) St Erth Fisheries St Erth, Hayle	Pisciculture	

NRA South West/January 1992

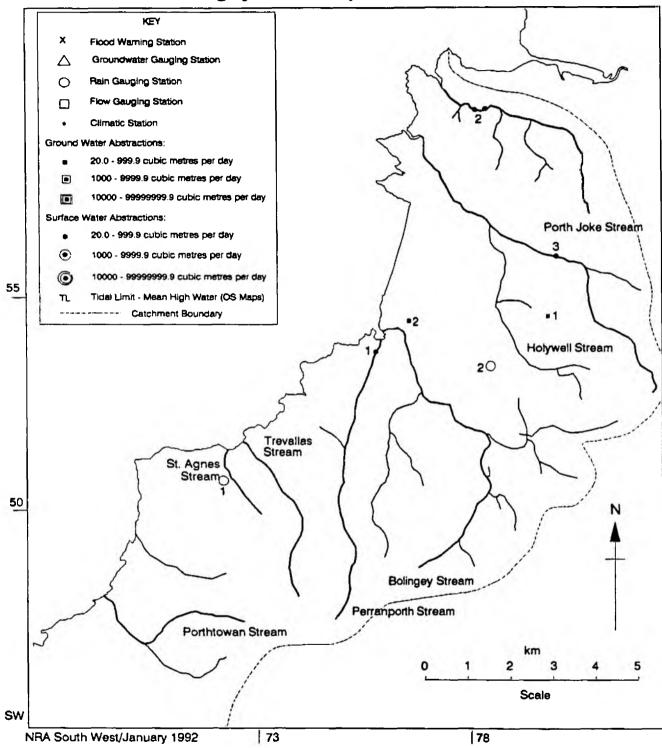
HAYI	LE CATCHMENT	22A (cont)		
NO	REFERENCE	NGR	LOCATION	ADDITIONAL DETAILS
GRO	UNDWATER ABS	TRACTION SIT	ES	ъ.
(20	.0 - 999.9 ci	ubic metres	per day)	
1	251/G/76	SW51803700	St Erth Creamery and Trencrom Farm	,Food & Drink
-			Hayle	Agriculture
2	251/G/99	SW58703960	Treeve Farm, Gwinear/Gwithian	Spray Irrigation (Summer)
3	<b>2</b> 51/G/100	SW57803740	Nanpusker Farm, Hayle	Spray Irrigation (Summer)
4	251/G/101	SW57503570	Tolroy Farm,	Spray Irrigation (Summer)
5	251/G/106	SW57703750	Tolroy Fairview,	Spray Irrigation (Summer)
			1 Wheal Alfred Ro	ad,
c	251 /2 /2 00		Hayle	
6	251/G/108	SW54503790	Golf Club, St Ives	Spray Irrigation (Summer)
7	251/G/109	SW57303920	Caravan Park,	Private: Holiday/Recreation/
			Upton Towans, Hayle	Hotels
8	251/G/116	SW49204060	Trevalgan Farm	Agriculture
			St Ives	Private: Domestic
				Private: Holiday/Recreation/ Hotels
9	252/G/45	SW62003390	Little Drym, Crowan, Camborne	Spray Irrigation (Summer)
10	252/G/64	SW51903550	Lelant, Hayle	Spray Irrigation (Summer)
11	252/G/66	SW54803570	Hayle Sewage	Industrial Processing
			Treatment Works	
12	252/G/75	SW58303320	Little Kirthen Wood Farm	Spray Irrigation (Summer)
13	252/G/76	SW60203300	Pauls Green Farm,	Spray Irrigation (Summer)
14-	252/G/78	SW56603290	Crowan Curlup Form	Corry Trrigotion (Summor)
149	252/6/78	2M20003290	Gurlyn Farm, St Erth	Spray Irrigation (Summer)
14b	252/G/78	SW56303290		Spray Irrigation (Summer)
14c	252/G/78	SW57303280	Gurlyn Farm,	Spray Irrigation (Summer)
			St Erth	
14d	252/G/78	SW56703200	Gurlyn Farm, St Erth	Spray Irrigation (Summer)
15	252/G/80	SW59003320	Kirthen Farm,	Agriculture
			Crowan	Private: Holiday/Recreation/ Hotels
16	26/g/195	SW53703740	Trenoweth Farm	Spray Irrigation (Summer)
10	20/9/133	5455705740	St Ives	obral straderow (pawmer)

### **Red River & Portreath Catchment 23A**



RED RIVER AND PORTREATH CATCHMENT 23A

NO	REFERENCE	NGR	LOCATION	ADDITIONAL DETAILS
1	N GAUGING ST. RF382430 RF382444 RF382603	SW62804070	Camborne Met Offi Boswyn Reservoir Mawla	ce
GROU	JNDWATER ABS	TRACTION SIT	ES	
 (20)	.0 - 999.9 c	ubic metres	per day)	
1	26/G/173	SW61903950	Merry Meeting Roseworthy Camborne	Spray Irrigation (Summer)
2	26/G/180	SW64703500	Tremayne Crowan Praze, Camborne	Agriculture
3	26/G/199	SW61103950	Lands at Rose in Valley, Gwinear/ Gwithian	Spray Irrigation (Summer)
4	26/G/200	SW62903940	Lands at Viaduct Farm, Gwinear/Gwi	Spray Irrigation (Summer) thian
5	26/G/196	SW58103950	Pulsack Manor Hayle	Spray Irrigation (Summer)
6	26/G/197	SW60703810	Higher Trevasks Hayle	Spray Irrigation (Summer)
		TRACTION SIT 9 cubic metr		
1	26/G/189	SW65903630	Boswyn Shaft/ CopperHill Adit	South West Water PLC
2	26/G/201	SW66703890	Fortescue Shaft	South West Water PLC
		BSTRACTION S		
(20)		ubic metres		
1	26/5/42	SW69403990	Cornish Brewery Co Ltd, Foundry Row Redruth	o Industrial Processing : Food and Drink
2	26/5/48	SW69004420	Prems of Gold 200 Ltd, North Country Camborne	5 Industrial Cooling : y Quarrying
		BSTRACTION S		
-		9 cubic metr		Could Wood Water DIC
1 2	26/S/35	SW65003520	Cargenwyn Res.	South West Water PLC South West Water PLC
	26/5/45	SW64103760	Carwynnen Stream/ Botetoe Bridge	
3	26/5/49	SW69104070	Tescan Ltd Wilson Way Pool Redruth	Industrial Processing: Misc
4	26/S/55	SW63103910	Roseworthy Stream	South West Water PLC
5	26/5/57	SW65903630	Boswyn Stream	South West Water PLC



## **Bolingey & Perranporth Catchment 23A**

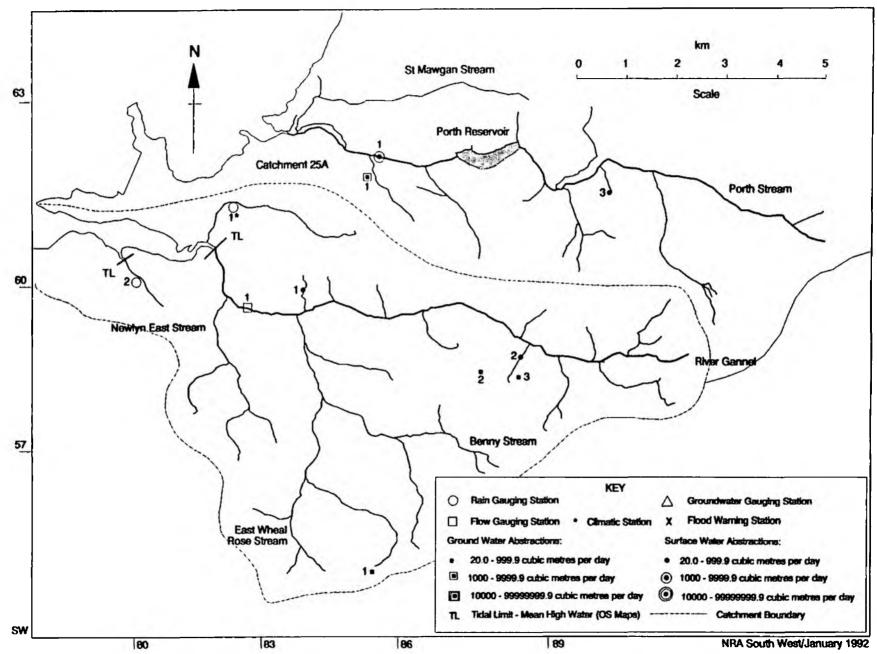
#### BOLINGEY AND PERRANPORTH CATCHMENT 23A

I

I

	NO	REFERENCE	NGR	LOCATION	ADDITIONAL DETAILS
		I GAUGING STA			
	1	RF382793	SW72105060	St. Agnes	
	2	RF382923	SW78605370	Goonhavern	
	GROU	INDWATER ABSI	RACTION SITE	ES	
_	(20.	0 - 999.9 cu	bic metres p	per day)	
_	1	26/G/160	SW79905490	Monkey Tree Tourin	ng Agriculture
					Private : Holiday/Recreation/ Hotels
	2	26/G/198	SW76705470		Spray Irrigation (Summer)
	SURF	ACE WATER AB	STRACTION SI	ITES	
_	(20.	0 - 999.9 cu	bic metres p	per day)	
	1		SW75505390		Spray Irrigation (Summer) Private : Holiday/Recreation/ Hotels
	2		SW78105990 -SW78405990	Treago Farm Crantock	Spray Irrigation (Summer)
	3		SW80105620	Melrose Farm Newlyn	Spray Irrigation (Summer)
				-	

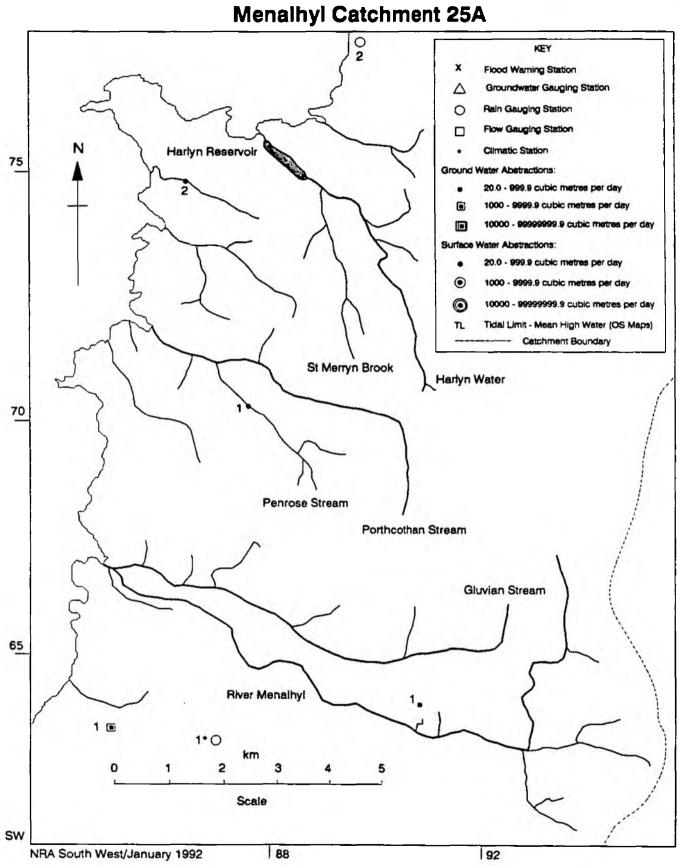
**Gannel Catchment 24A** 



**GANNEL CATCHMENT 24A** 

NO REFERENCE NGR LOCATION ADDITIONAL DETAILS RAIN GAUGING STATIONS 1\* RF383324 SW82006120 Newguay Climate Station SW80106040 Crantock RF383335 2 FLOW GAUGING STATIONS (SURFACE) SW85F055 SW82875928 Gwills Flood Warning Station 1 GROUNDWATER ABSTRACTION SITES (20.0 - 999.9 cubic metres per day)SW84805420 271/G/30 Supply to 21 **Private : Domestic** 1 SW84905430 Holdings in Trerice Agriculture Degembris and Nancemeer Newlyn East 2 271/G/31 SW86805790 F Davey & Sons Agriculture Tresillian Ltd, Tresillian, Summercourt Newquay 3 271/G/35 SW87905720 Trewinnion Agriculture Summercourt Newguay GROUNDWATER ABSTRACTION SITES (1000.0 - 9999.9 cubic metres per day) SW84906110 Trewallock Shaft South West Water PLC 272/G/50 1 SURFACE WATER ABSTRACTION SITES (20.0 - 999.9 cubic metres per day) 271/5/6 SW83405970 Legunna Farm Private : Holiday/Recreation/ 1 Lane, Newquay Hotels 2 271/S/9 SW87805840 Pisciculture Oakside Fishery Newlyn 3 SW89506130 Spray Irrigation (Summer) 272/S/5 Trebudannon SW86906120 Newguay SURFACE WATER ABSTRACTION SITES (1000.0 - 9999.9 cubic metres per day) SW84806230 River Porth 272/5/9 South West Water PLC (Rialton Intake)

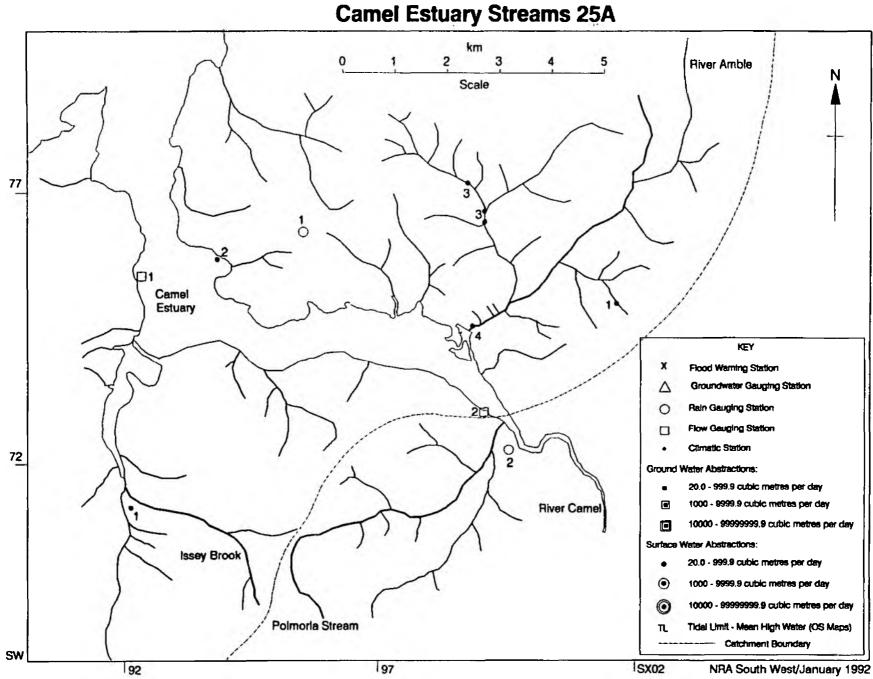
.



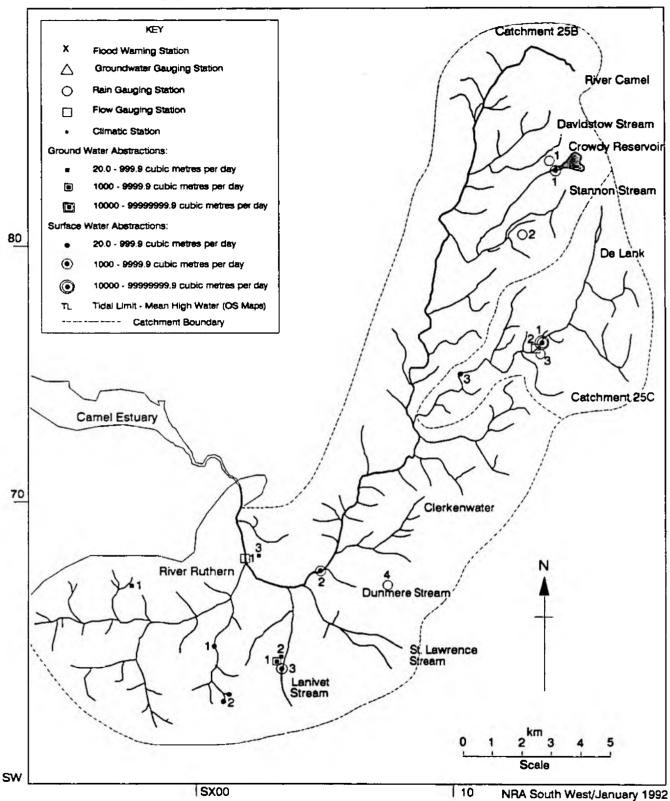
#### MENALHYL CATCHMENT 25A

NO REFERENCE	NGR	LOCATION	ADDITIONAL DETAILS
RAIN GAUGING S			
1* RF383478	SW87016420	St Mawgan Met Off	f Climate Station
2 RF383886	SW90807740	Padstow Lellizzio	ck
GROUNDWATER AB	STRACTION ST	r F C	
(20.0 - 999.9)			
		Camping Site	Agriculture
, _ , _ ,	SW91006470	Trewan house	Private : Holiday/Recreation/
	SW91206480		Hotels
GROUNDWATER AB	STRACTION SI	TES	
(1000.0 - 9999			
		Trewallock Shaft	South West Water
SURFACE WATER	ABSTRACTION S	SITES	
(20.0 - 999.9			
1 272/S/1	SW87807010	Rosken	Spray Irrigation (Summer)
		St Merryn, Padsto	DW W
2 272/5/6	SW86207490	Trevose Golf Cour Constantine	rse Spray Irrigation
_			

.



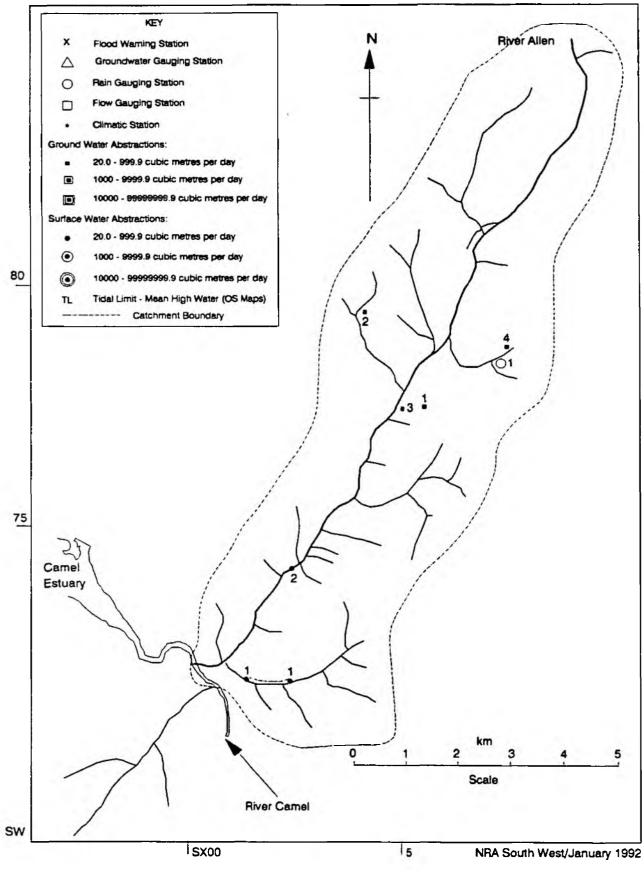
	CAME	EL ESTUARY	STREAMS 25A		
	NO	REFERENCE	NGR	LOCATION	ADDITIONAL DETAILS
	RAIN	N GAUGING S	STATIONS		
	1			St Minver Rockhav	en.
	2		SW99007200		
	۷	Rr 365205	SW99007200	wadebridge w.Lod	ge
	FLOV	W GAUGING S	STATIONS (SURF	ACE)	
	1	SW97T002	SW92107550	Padstow Tidegauge	Flood Warning Station
_	2	SW97T001			
	-	0	011707070700	adebildye lideyd	uge -
	GROU	JNDWATER A	STRACTION SIT	ES	
	(20)	0 - 999.9	cubic metres	per dav)	
	1				Pisciculture
	-	2.2/0/11	8492207290	Farm, St Issey	ribuluituit
				raim, St issey	
	SURE	FACE WATER	ABSTRACTION S	ITES	
	(20.	0 - 999.9	cubic metres	per dav)	
	1	272/5/17	SX02107530	Lands at Hendra	Spray Irrigation (Summer)
	-	,.,	0	Farm, St Kew	oprag rerigación (bananci)
	2	272/S/15	SW93107720		Spray Irrigation (Summer)
	*	212/3/13	3893107720		spray riligation (Summer)
	3	272 /5 /16	CH200007720	Rock, Wadebridge	Constanting (Constant)
	3	272/S/16	SW99007730		Spray Irrigation (Summer)
			SW99307690		
			SW99207660	Wadebridge	
	4	272/S/18	SW98307430	Trewornan Farm	Spray Irrigation (Summer)
				St Minver	



## Camel & De Lank Catchments 25B & 25C

CAMEL AND DE LANK CATCHMENTS 25B & 25C NO REFERENCE LOCATION ADDITIONAL DETAILS NGR RAIN GAUGING STATIONS 1 RF384101 SX12808310 Lowermoor WTW RF384158 SX12508050 2 Stannon Works RF384342 3 SX13207650 De Lank Filters RF384542 Bodmin, Love Lane SX07706710 FLOW GAUGING STATIONS (SURFACE) SX06F058 SX01706820 Denby Flood Warning Station 2 SX17F063 SX13267655 De Lank Flood Warning Station GROUNDWATER ABSTRACTION SITES (20.0 - 999.9 cubic metres per day) 281/G/131 Higher Tregolls SW98106720 Agriculture 1 SW98106710 St Wenn, Bodmin 2 SX03706480 Long Meadows Fish Pisciculture 281/G/135 Farm, Lanivet 3 281/G/123 ST01306830 CCC Burlorne Agriculture Tregoose Private: Domestic GROUNDWATER ABSTRACTION SITES (1000.0 - 9999.9 cubic metres per day) 281/G/134 SX03606460 Long Meadows Fish Pisciculture Farm, Lanivet SURFACE WATER ABSTRACTION SITES (20.0 - 999.9 cubic metres per day) 281/S/7 SX00906530 Tremore Valley Private : Miscellaneous SX00806530 Cottages, Bodmin Private : Holidays/Recreation/ Hotels 2 281/5/27 SX01406320 Lakeview Lodge Pisciculture SX01306310 Park, Lanivet 3 SX10207550 Dimensional Stone Industrial Processing 283/5/1 Prods, De Lank Quarrying Quarry SURFACE WATER ABSTRACTION SITES (1000.0 - 9999.9 cubic metres per day) 1 281/S/23 SX13908330 Crowdy Reservoir South West Water PLC Fish Farm & Fishery 2 281/S/25 SX04706780 Dunmere Bridge Pisciculture Lanivet 3 281/S/26 SX03706480 Long Meadows Fish Pisciculture Farm Lanivet SURFACE WATER ABSTRACTION SITES (10000.0 - 99999999.9 cubic metres per day) SX13507650 De Lank River 283/S/3 South West Water PLC

# **River Allen Catchment 25D**

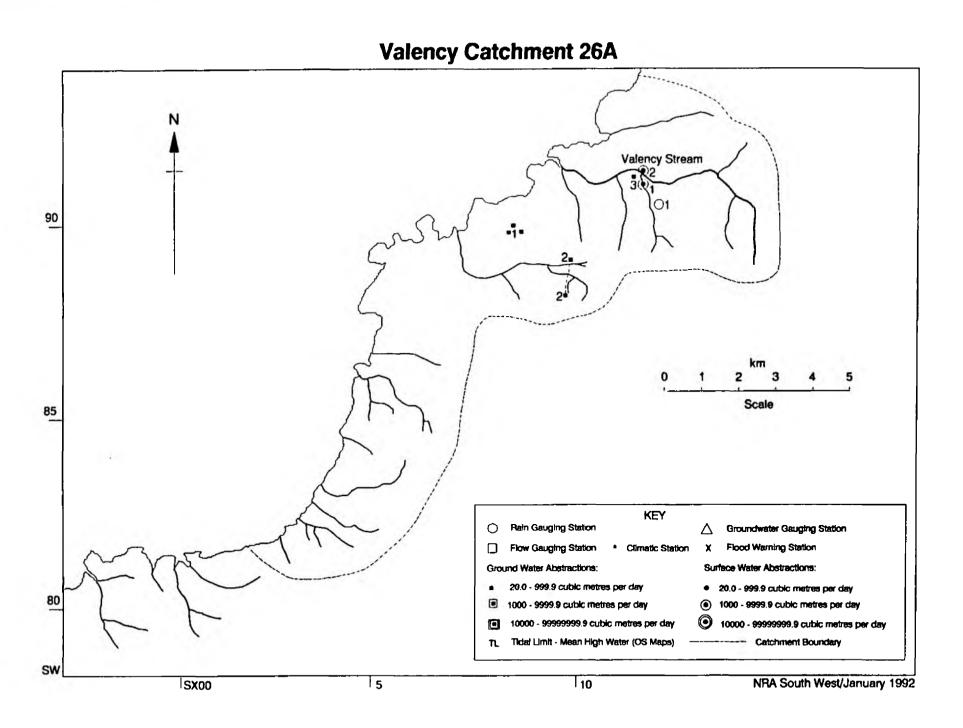


RIVER ALLEN CATCHMENT 25D

Į

-

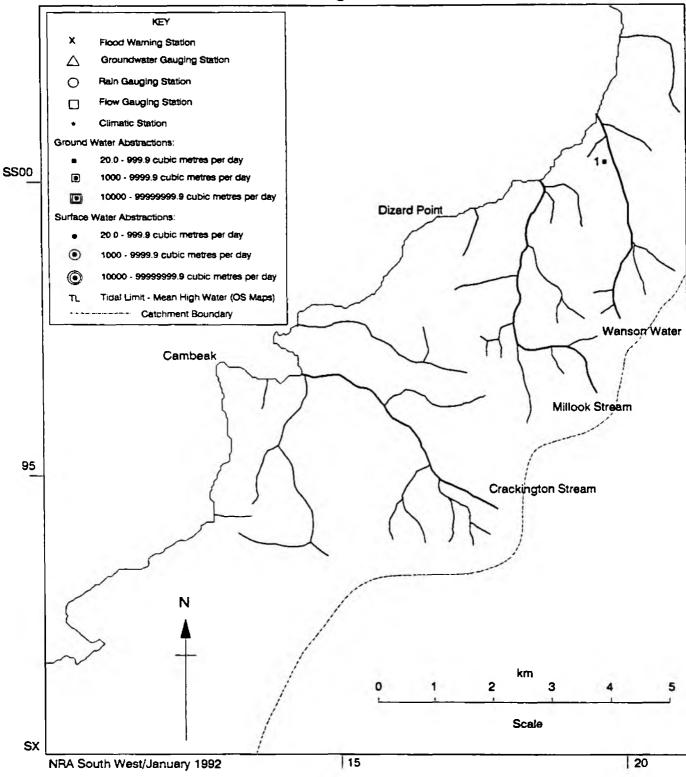
NO	REFERENCE	NGR	LOCATION	ADDITIONAL DETAILS
RAIN 1	N GAUGING ST RF384966		Michaelstow	
		STRACTION SIT cubic metres SX06407730		Agriculture
2		SX04807920	Trewethen Farm & Little Trewethen St Kew, Bodmin	Agriculture Private : Domestic
3	282/G/30	SX05307700	Trewen Farm & Lanterrick Farm	Agriculture
4	282/G/33	SX07707870	Michaelstow Nurse	ry Agriculture Spray Irrigation (Summer)
	0 - 999.9 0	ABSTRACTION S cubic metres	per day)	
1		SX01707130 SX02407120	Lower Croan Farm Egloshayle	Spray Irrigation (Summer)
2	282/5/7	SX03207400	Benbole Farm St Kew	Spray Irrigation (Summer)



VALENCY CATCHMENT 26A

ł

	NO	REFERENCE	NGR	LOCATION	ADDITIONAL DETAILS
	RAIN 1	N GAUGING ST RF385701	ATIONS SX13009020	Lesnewth	
			TRACTION SIT		
	(20)	.0 - 999.9 c	ubic metres	per day)	
_	1		SX08608980	Trevalga Estate	Agriculture
_			SX08708970	Trevalga	Private : Domestic
			SX09108970	Boscastle	
	2	29/G/110	SX09508820	Trevalga Estate	Agriculture
			SX10508900	Trevalga	Private : Domestic
				Boscastle	
	3	29/5/120	SX12009110	Trafalgar Farm Lesnewth	Pisciculture
	SURE	FACE WATER A	BSTRACTION S	ITES	
			ubic metres		
	1	29/5/25	SX12209110		Pisciculture
		- •		Lesnewth	
	2	29/5/26	SX12109120	Trafalgar Farm Lesnewth	Pisciculture



# **Crackington Streams 26A**

CRACKINGTON STREAMS 26A

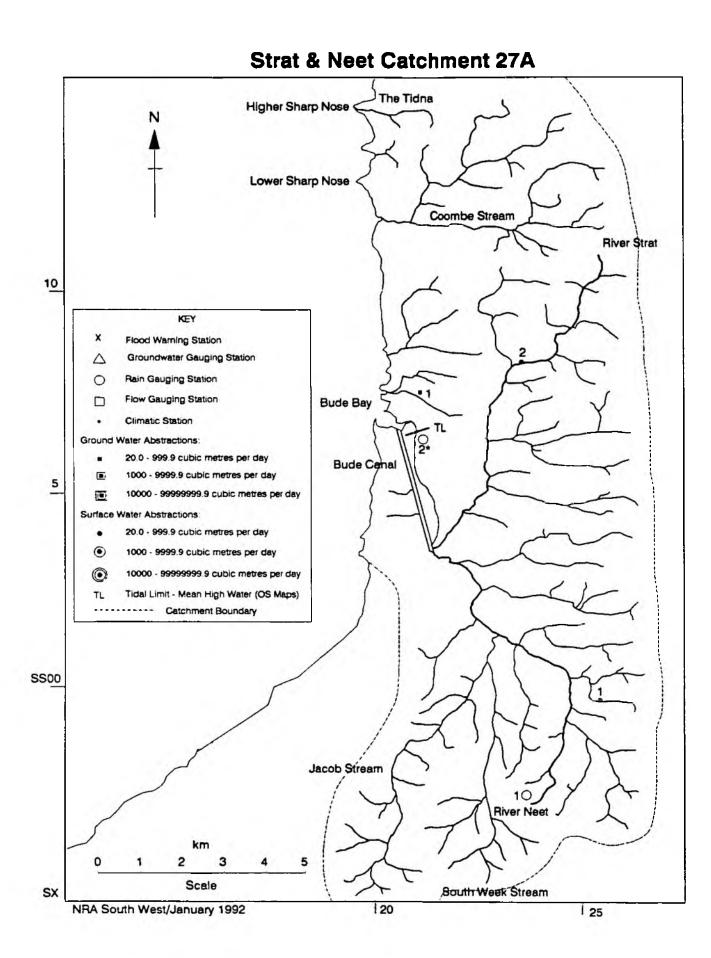
NO REFERENCE NGR LOCATION

GROUNDWATER ABSTRACTION SITES (20.0 - 999.9 cubic metres per day) 1 29/G/97 SS19800050 Widemouth Bay Caravan Park, Poundetach

Poundstock

ADDITIONAL DETAILS

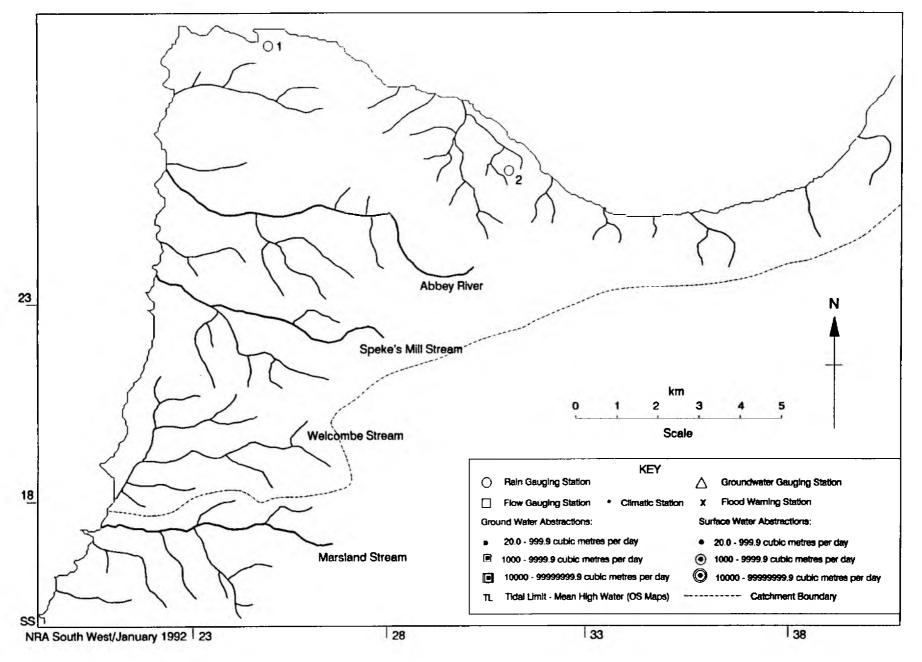
Private : Holiday/Recreation/ Hotels



STRAT AND NEET CATCHMENTS 27A

Ì

NO	REFERENCE	NGR	LOCATION	ADDITIONAL DETAILS
1		TATIONS SX23809710 SS20800630		Climate Station
		STRACTION SIT cubic metres		
1	30/G/115	SS21000690	Bude & North Cornwall Golf Clu Burn View, Bude	Spray Irrigation (Summer) b
		ABSTRACTION S Subic metres SX25409960 SS23800810	per day) Keywood Caravan Park, Whitstone	Private : Holiday/Recreation/ Hotels Private : Holiday/Recreation/ Hotels



HARTLAND STREAMS (NORTH DEVON) 28A

\_\_\_\_

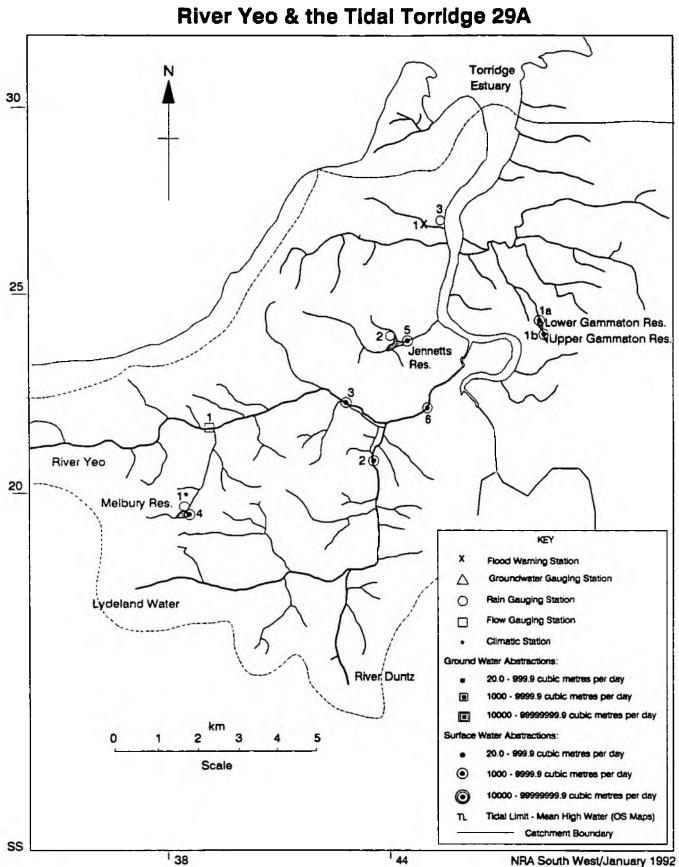
\_\_\_\_\_

NO REFERENCE NGR LOCATION ADDITIONAL DETAILS RAIN GAUGING STATIONS 1 RF387210 SS25302730 Gawlish

1 RF387210 SS25302730 Gawlish 2 RF387252 SS30902500 Clovelly Court 2

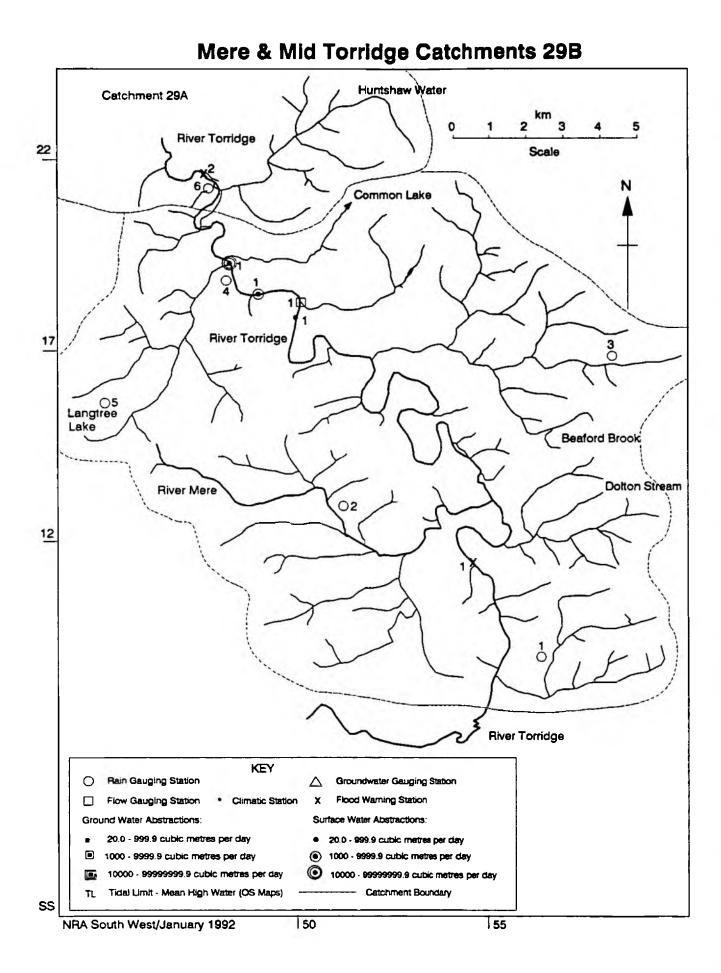
NRA South West/January 1992

.



YEO CATCHMENT 29A

NO REFERENCE LOCATION ADDITIONAL DETAILS NGR RAIN GAUGING STATIONS 1\* RF390167 SS38702020 Melbury Reservoir Climate Station 2 RF390388 SS44402470 Jennetts Reservoir 3 RF390480 SS45402710 K.G. Fields, Bideford FLOW GAUGING STATIONS (SURFACE) 1 SS32F024 SS39302210 Parkham Flood Warning Station FLOOD WARNING STATIONS 066 SS44802720 Kenwith Valley, Bideford 1 SURFACE WATER ABSTRACTION SITES (1000.0 - 9999.9 cubic metres per day) 07/0135 SS48202530 Gammaton Reservoir South West Water PLC 1a 1Ь 07/0135 SS48502500 Gammaton Reservoir South West Water PLC 2 07/0137 SS43402160 Industrial Processing: Water Orleigh Mills, Bideford Power Orleigh Mills, 3 07/0138 Industrial Processing: Water SS42902290 Bideford Power Δ 07/0141 SS38702020 Melbury Reservoir South West Water PLC 5 07/0186 SS44302470 Jennetts ReservoirSouth West Water PLC Bideford SS44702280 River Yeo 07/0187 South West Water PLC



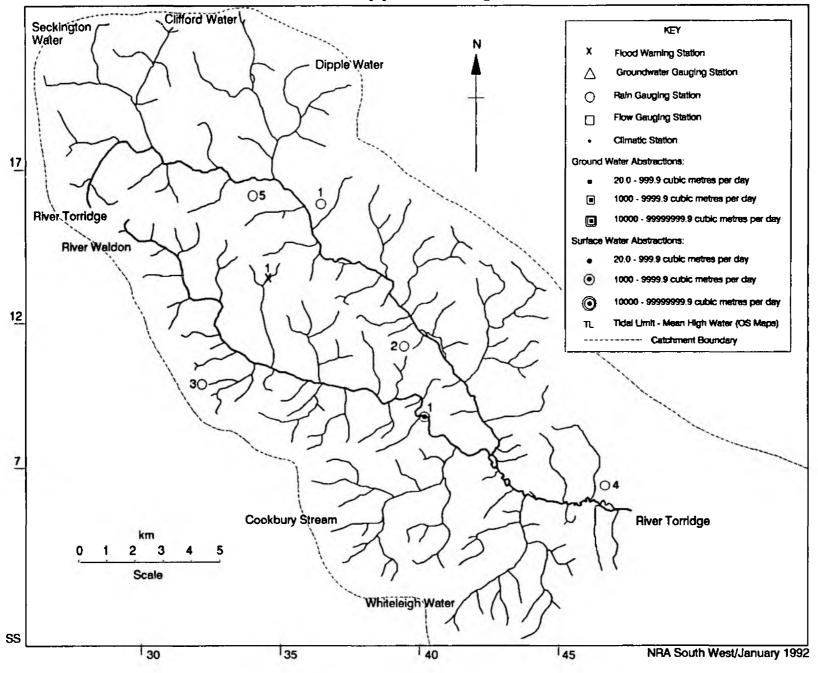
-

#### MERE AND MID TORRIDGE CATCHMENT 29B

1

NO	REFERENCE	NGR	LOCATION	ADDITIONAL DETAILS
1	N GAUGING ST. RF389394 RF389529 RF389716 RF389897 RF389897 RF389905 RF390110	5556300800	West Park, Iddesl Clay Works, Merto Roborough Torridge Vale STW Langtree Weare Giffard	
FLC 1	W GAUGING ST. SS51F004			Flood Warning Station
FLC 1 2	OD WARNING S 061 063	SS54801120	Dolton Weare Giffard	
(20	FACE WATER A .0 - 999.9 c 07/0194	ubic metres	per day)	Spray Irrigation (Summer)
	FACE WATER A 00.0 - 9999. 07/0004	9 cubic metro		Industrial Cooling/Processing: Food and Drink
		9999.9 cubic	ITES metres per day) River Torridge	South West Water PLC

# **River Waldon & Upper Torridge Catchments 29C**

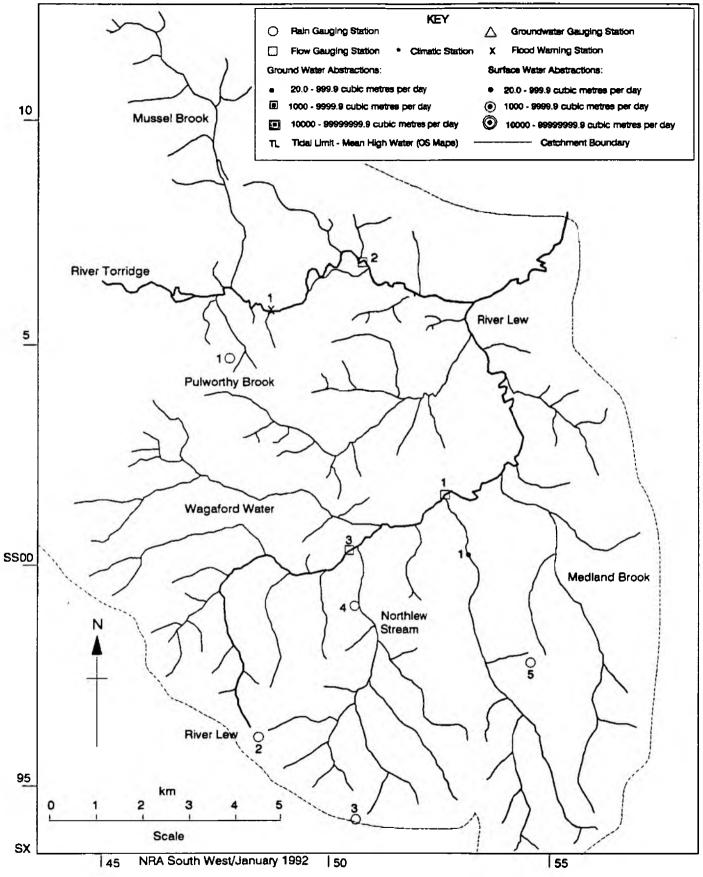


-

#### RIVER WALDON AND UPPER TORRIDGE CATCHMENT 29C

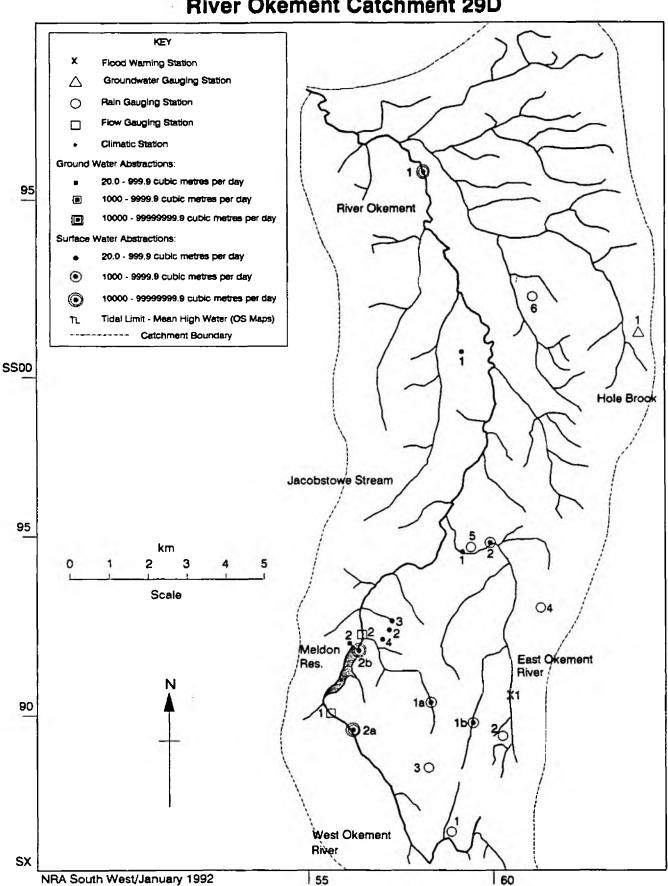
ADDITIONAL DETAILS NO REFERENCE LOCATION NGR RAIN GAUGING STATIONS RF387598 SS36701630 East Putford 1 2 RF387698 S539401180 Milton Damerel SS32681062 3 RF387884 Soldon, Bradworthy RF388220 SS46100640 Black Torrington 4 5 RF387585 SS33701630 Jasmine Cottage Bradworthy FLOOD WARNING STATIONS 1 068 SS31801410 Bradworthy SURFACE WATER ABSTRACTION SITES (1000.0 - 9999.9 cubic metres per day) 07/0180 SS40200930 Mill Leat, Pisciculture 1 Thornbury, Holsworthy

# Lew Catchment 29C



LEW CATCHMENT 29C

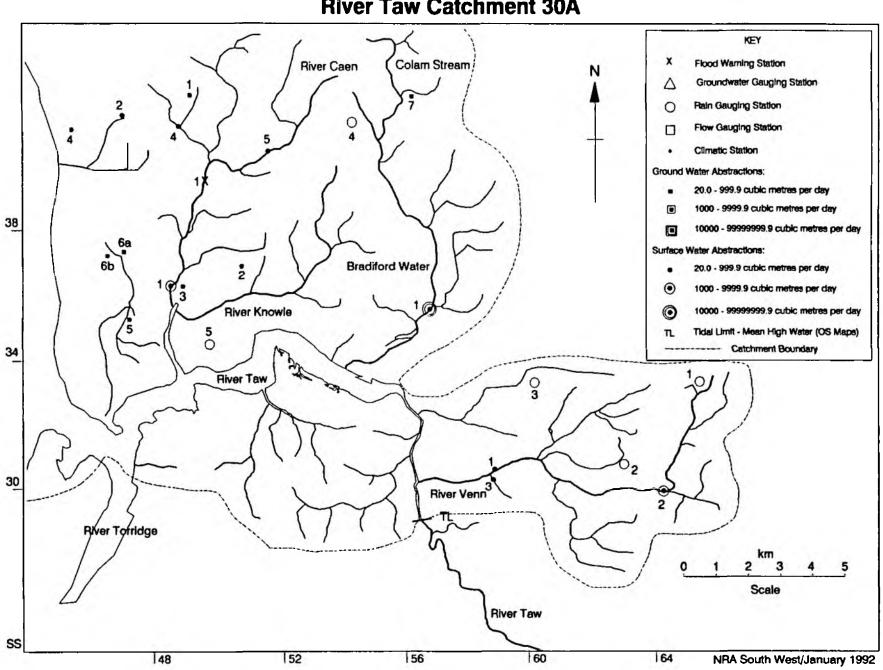
NO REFERENCE NGR LOCATION ADDITIONAL DETAILS RAIN GAUGING STATIONS SS47400420 N.Trew, Highampton RF388241 1 RF388371 Ashbury Station 2 SX48309620 SX50709400 RF388389 Venn Down 3 RF388426 SX50509920 Northlew 4 5 RF388667 SX54709780 Inwardleigh, Waytown FLOW GAUGING STATIONS (SURFACE) Gribbleford BridgeFlood Warning Station Rockhay Bridge Flood Warning Station SS50F007 SS52800140 1 2 SS50F060 SS50700700 3 SX59F053 SX50109990 Norley Bridge Flood Warning Station FLOOD WARNING STATIONS 1 060 SS48600570 Sheepwash SURFACE WATER ABSTRACTION SITES (20.0 - 999.9 cubic metres per day) 07/0197 SS53000070 WRC Fish Monitoring, Private: Miscellaneous 1 Narracott Bridge



## **River Okement Catchment 29D**

#### OKEMENT CATCHMENT 29D

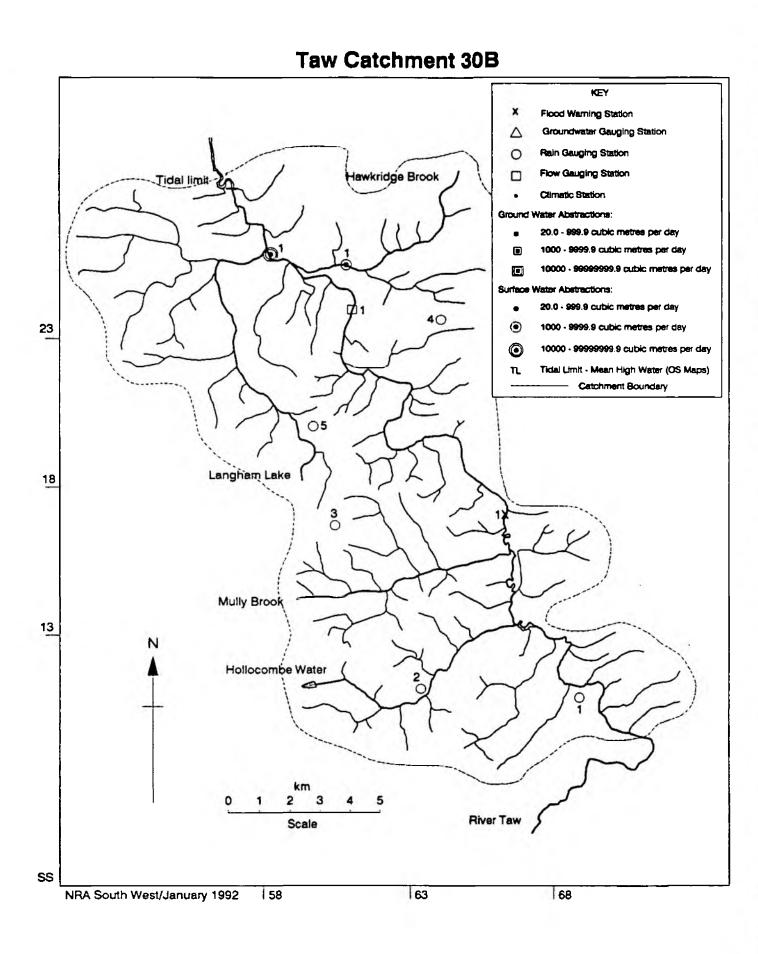
OKEM	IENT CATCHME	NT 29D		
NO	REFERENCE	NGR	LOCATION	ADDITIONAL DETAILS
1 2	GAUGING ST RF388838 RF388947 RF388964 RF389005 RF389018 RF389191	SX58708680 SX60708970	East Okement Valle High Willhays Belstone Reservoit Okehampton, P.Gare	r
flow 1		ATIONS (SURF) SX55709030 SX56309170	Vellake	Flood Warning Station Flood Warning Station
GROU 1	NDWATER GAU SS60G012	GING STATION SS63660034	S Lower Trecott	
FLOC 1	D WARNING S 074		East Okement Farm	
		BSTRACTION S ubic metres SX59009460	per day)	Private:Miscellaneous
2	07/0104	-	Okehampton Meldon Quarry	Spray Irrigation (Summer) Industrial Processing:Quarrying Private: Domestic
3 4	07/0176 07/0188	<b>sx56909290</b> <b>sx</b> 56809270	Meldon Quarry Meldon Quarry	Industrial Processing:Quarrying Industrial Processing:Quarrying
(100 1a			es per day) Red-A-Ven Brook Black-A-Ven Brook	South West Water PLC South West Water PLC Private: Amenity Leat
(100	000.0 - 9999 07/0130	BSTRACTION S 9999.9 cubic SS58100500 SX56008980	metres per day) The Mills, Monkokehampton	Industrial Processing: Water Power r, South West Water PLC
2a 2b	07/0167 07/0167	SX56309170	Meldon Reservoir	r, souch west water PLC
		STRACTION SI ubic metres SX57809970		Agriculture
2	07/0195	SX58009370	Okehampton Golf Club, Okehampton	Spray Irrigation (Summer)



#### **River Taw Catchment 30A**

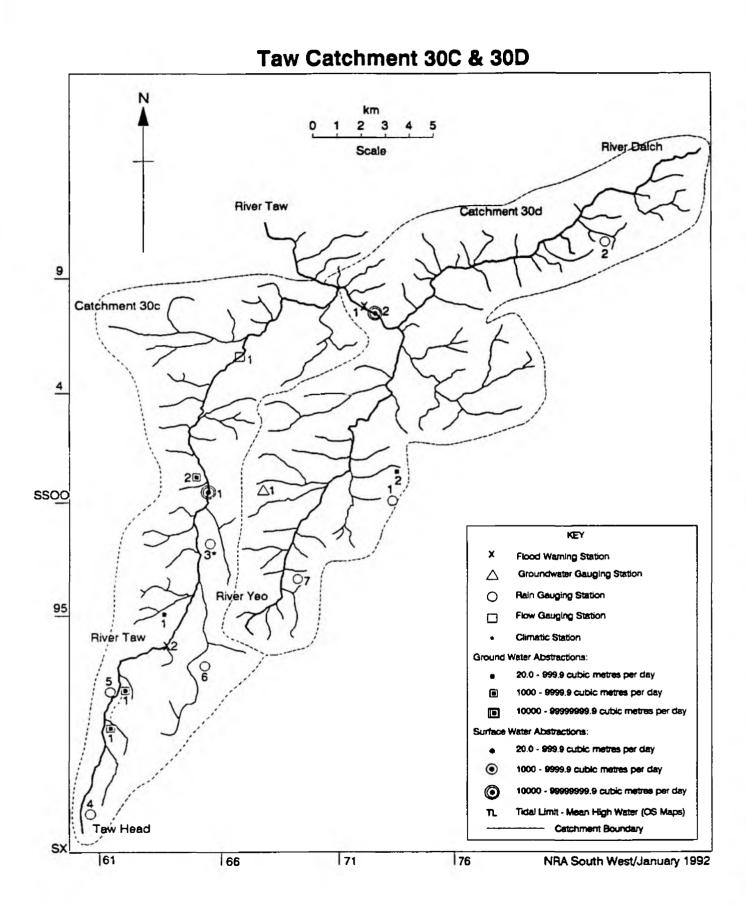
TAW	CATCHMENT 30	A			
NO	REFERENCE	NGR	LOCATION	ADDITIONAL DETAILS	
1 2 3	I GAUGING ST RF394318 RF394351 RF394514 RF395034 RF395162	SS64803320 SS62203050 SS60003330 SS54104220			
FLOC 1	DD WARNING ST 096	TATIONS 5549403930	Stoneybridge		
		STRACTION SI bic metres p SS58503070	per day) Venn Quarry, Landkey,	Industrial Processing:Quarr	ying
2	08/0507	SS45404050	Bishops Tawton Pickwell Manor Farm and 5 other properties, Georgeham,	Private: Holiday/Recreation Hotels Agriculture	/
3	08/0573	<b>SS58303050</b>	Braunton Venn Quarry, Landkey, Bishops Tawton	Industrial Processing:Quarr	ying
4	08/0626	SS48804090	Vyse Quarry, Mortehoe and Georgeham	Industrial Processing:Quarr	ying
5	08/0739	SS51304030	Little Comfort Farm, West Down, Braunton	Pisciculture	
SURI	ACE WATER AN	BSTRACTION SI	ITES		
		9 cubic metre	es per day)	Industrial Processing: Misc	;
2	08/0709	SS63702990	Riverton Farm, Swimbridge	Pisciculture	
			ITES metres per day) Blakewell Fisheric Muddiford, Marwood Barnstaple		
GROI	IND WATER AB	STRACTION SI	TES		
(20)	.0 – 999.9 cu	ubic metres p	per day)		
1	08/0464		Vyse Quarry at Mortehoe and Georgeham. And Winsham Farm	Agriculture Industrial Processing:Quarr Industrial Processing: Misc	
2	08/0499	SS50003670 SS49903660	Higher Park Road,	Agriculture Spray Irrigation (Summer &	
3	08/0516	SS48803620	Braunton Candar Nurseries, Exeter Road, Braunton	Winter) Agriculture	

TAW CATCHMEN	F 30A (cont)		
NO REFERENCI	E NGR	LOCATION	ADDITIONAL DETAILS
	ABSTRACTION SI cubic metres SS43503980	per day) Shops and Premise at Ruda Holiday	es Private: Holiday/Recreation/ Hotels
5 08/0660	<b>\$</b> 547103570	Park, Croyde Bay Cross Farm, 1 Saunton Road, Braunton	Spray Irrigation (Summer)
6a 08/0661 <b>6</b> b	SS46403740 SS45803740		,Spray Irrigation (Summer)
7 08/0746	SS56204240 SS56004270	Stowford Farm Meadows, Berrynarbor	Agriculture Private: Holiday/Hotels/ Recreation



TAW CATCHMENT 30B

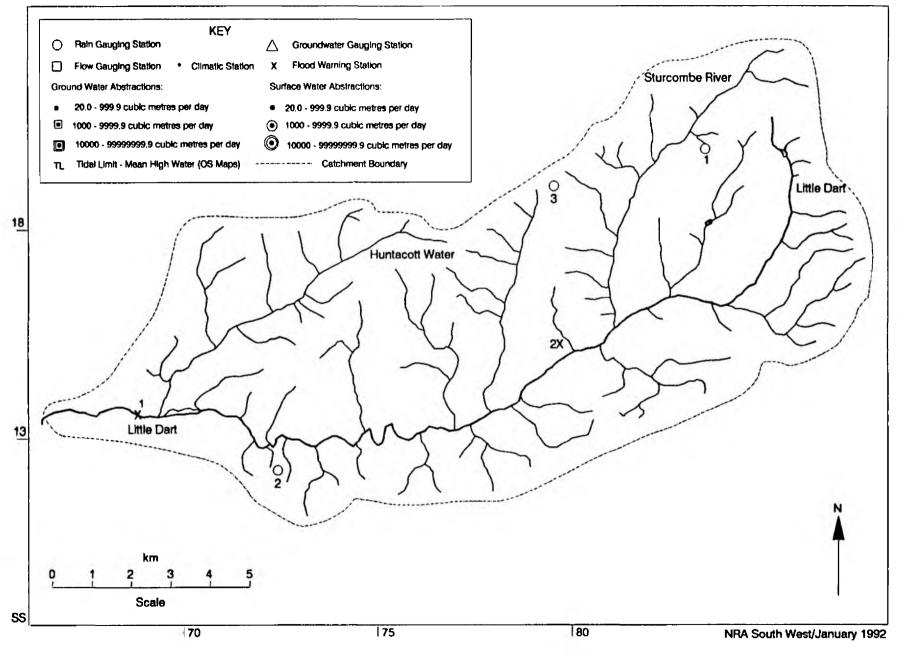
NO REFERENCE LOCATION ADDITIONAL DETAILS NGR RAIN GAUGING STATIONS SS68511102 Eggesford Gardens 1 RF391668 2 RF392291 SS63601100 Hollocombe 3 RF392373 SS60601680 Burrington C. Head RF393921 SS63902390 4 Warkleigh SS59802000 5 RF394082 High Bickington FLOW GAUGING STATIONS (SURFACE) SS60802370 Umberleigh Flood Warning Station 1 SS62F001 FLOOD WARNING STATIONS 1 082 SS66001730 Newnham Bridge SURFACE WATER ABSTRACTION SITES (1000.0 - 9999.9 cubic metres per day) Pisciculture 08/0745 SS61002460 Hoe Farm 1 Umberleigh SURFACE WATER ABSTRACTION SITES (10000.0 - 99999999.9 cubic metres per day) 08/0713 SS58202610 Newbridge, South West Water PLC 1 Tawstock



TAW CATCHMENT 30C & 30D NGR ADDITIONAL DETAILS REFERENCE LOCATION NO RAIN GAUGING STATIONS RF359575 5573690030 1 Thorne House, Bow RF391497 2 SS82201160 Washford Pyne, H RF390881 SX65809830 Climate Station 3\* North Wyke Δ RF390743 SX60908670 Taw Head 5 SX61909190 **RF390782** Belstone, Taw Marsh 6 RF390858 SX65409440 South Tawton 7 **RF391162** SX69709670 Barton Farm, Spreyton FLOW GAUGING STATIONS (SURFACE) SS60F015 SS67300680 Taw Bridge 1 GROUNDWATER GAUGING STATIONS SS68410090 Crooke Burnell SS60G014 1 FLOOD WARNING STATIONS SS72600800 1 084 Lapford 2 080 SS64309400 Sticklepath SURFACE WATER ABSTRACTION SITES (10000.0 - 99999999.9 cubic metres per day) 08/0554 SS65800070 Devon & Cornwall Industrial Processing: Water Wools, Power Wool Factory, North Tawton 08/0644 SS73000780 Private: Water Power 2 Lapford Mill, Lapford, Crediton GROUND WATER ABSTRACTION SITES (20.0 - 999.9 cubic metres per day)Willey Farm, Agriculture SX64309570 08/0009 Sticklepath, Okehampton Clannaborough AditSouth West Water PLC 2 08/0537 SX73400140 GROUND WATER ABSTRACTION SITES (1000.0 - 9999.9 cubic metres per day) 08/0563 SX61809050- 11 Boreholes, South West Water PLC 1 SX61909150 Taw Marsh 2 08/0634 SS65400120 Express Foods, Industrial Processing/Cooling: South Weeke, Food and Drink SS65500120 North Tawton

NRA South West/January 1992

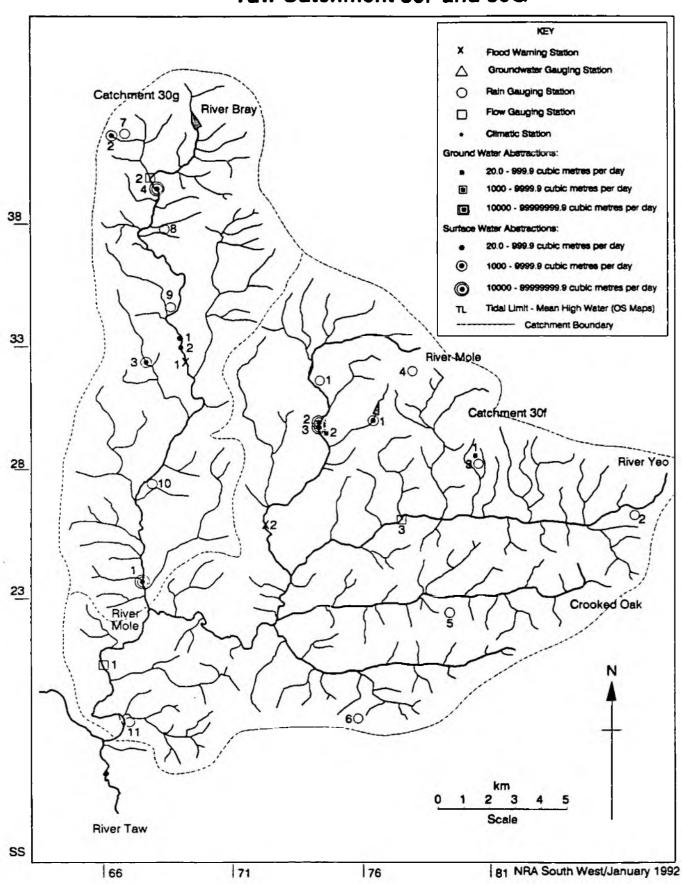
## **Little Dart Catchment 30E**



#### LITTLE DART CATCHMENT 30E

NO	REFERENCE	NGR	LOCATION ADDITIONAL DETAILS
RA: 1 2 3	IN GAUGING ST RF391867 RF392112 RF393147	ATIONS SS83502000 SS72701230 SS79591957	North Backstone Chawleigh Lower Ash, Rose Ash
FL( 1 2	OOD WARNING S 086 085	SS69001370	Chulmleigh Dart Raffe Farm Rain Gauge

NRA South West/January 1992



### Taw Catchment 30F and 30G

TAW CATCHMENT 30F & 30G

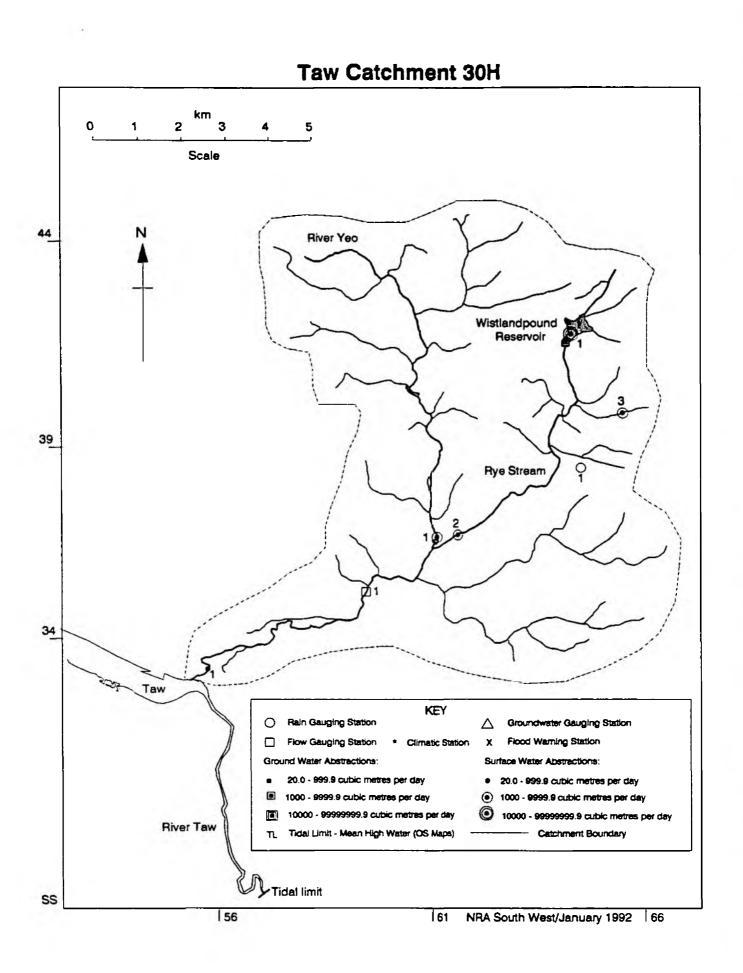
	NO	REFERENCE	NGR	LOCATION	ADDITIONAL DETAILS	
	RAIN 1	N GAUGING STA RF392580	ATIONS SS74332990	North Molton		
	2	RF392723	SS86502690	East Anstey, W		
	3	RF392810	SS80702840	The Bakery, Mollar		
	4	RF392825 RF393059	SS77943228 SS79202290	North Molton Ridge Ash Mill	e	
	6	RF393120	SS75511889			
	7	RF393351	SS66204170	Challacombe, F.I		
	8	RF393386	SS68203800	Fullaford		
	9 10	RF393577	SS68503470 SS67602783	Stags Head, Filles	igh	
	11	RF393351 RF393386 RF393432 RF393577 RF393824	SS66711817	Kings Nympton H.M.		
	FLO	GAUGING ST	ATIONS (SURF)	ACE)		
	1	SS62F002	5566002110		Flood Warning Station	
-	2 3	SS63F015 SS72F024		Leehamiord Bridge Veraby	Flood Warning Station Flood Warning Station	
	3	55721024	3377402000	veraby	ribba warning beacton	
	FLO	DD WARNING S				
	1	092		Newtown Bridge		
	2	090	SS72202570	Mole Mills		
			BSTRACTION S			
	-		ubic metres p		Industrial Brocoscips Quarrying	
	1	08/0029	2200/03330	Brayford Quarry, Brayford,	Industrial Processing:Quarrying	
				Barnstaple		
	2	081/0730	SS68803360		Industrial Processing:Quarrying	
				Brayford, Barnstaple		
	CIIDI	FACE WATER AL	BSTRACTION S	-		
-			9 cubic metre			
-	1	08/0535	SS76203080	Holywell	South West Water PLC	
	•	00 /000	0066004170	Reservoir, South I		
	2	08/0696	SS66204170	Brokenburrow Stream INT	South West Water PLC	
	3	08/0741	SS67503270	Hudleigh Mill	Private: Water Power	
				Farm, Charles,		
				Barnstaple		
			BSTRACTION S			
	_			metres per day)	Defecto a Materia David	
-	1	08/0555	SS67502400	Clapworthy Mill, South Molton	Private: Water Power	
	2	08/0622	SS74003020-	North Molton	Pisciculture	
	_		SS74302990	Hatchery Leat		
	3	08/0623		North Molton	Pisciculture	
	4	08/0694	SS74202980 SS67703990		South West Water PLC	
	-	,		Leehamford Bridge		
1						

NRA South West/January 1992

t

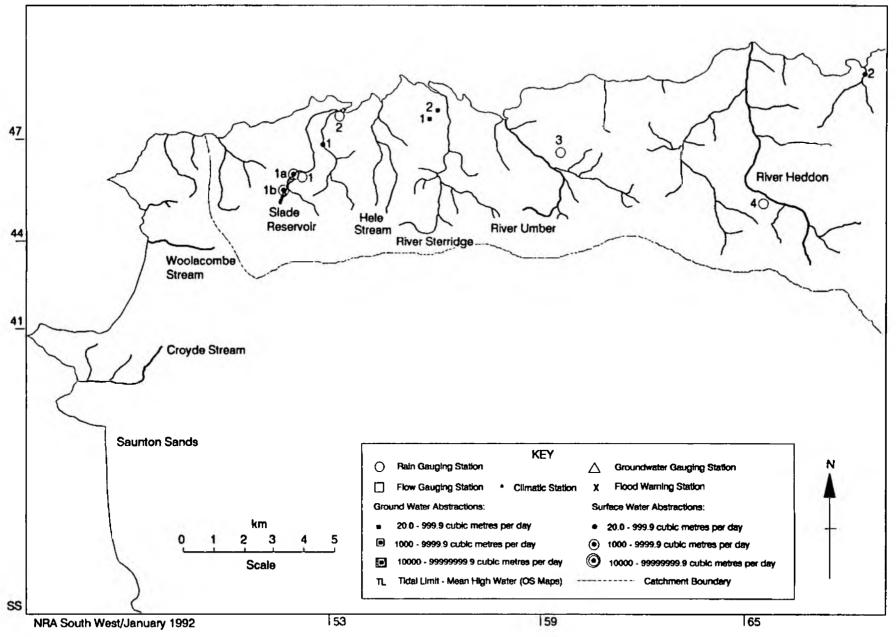
TAW CATCHMENT 30F & 30G (cont) GROUND WATER ABSTRACTION SITES (20.0 - 999.9 cubic metres per day) SS80602900 Bowchurch Farm, 08/0449 Agriculture 1 Industrial Processing: Food Molland, South Molton and 37 and Drink other properties Private: Domestic/Hotels/ Recreation/Holiday/Misc 2 08/0728 Exmoor Trout Farm, Pisciculture SS74302990 North Molton

-

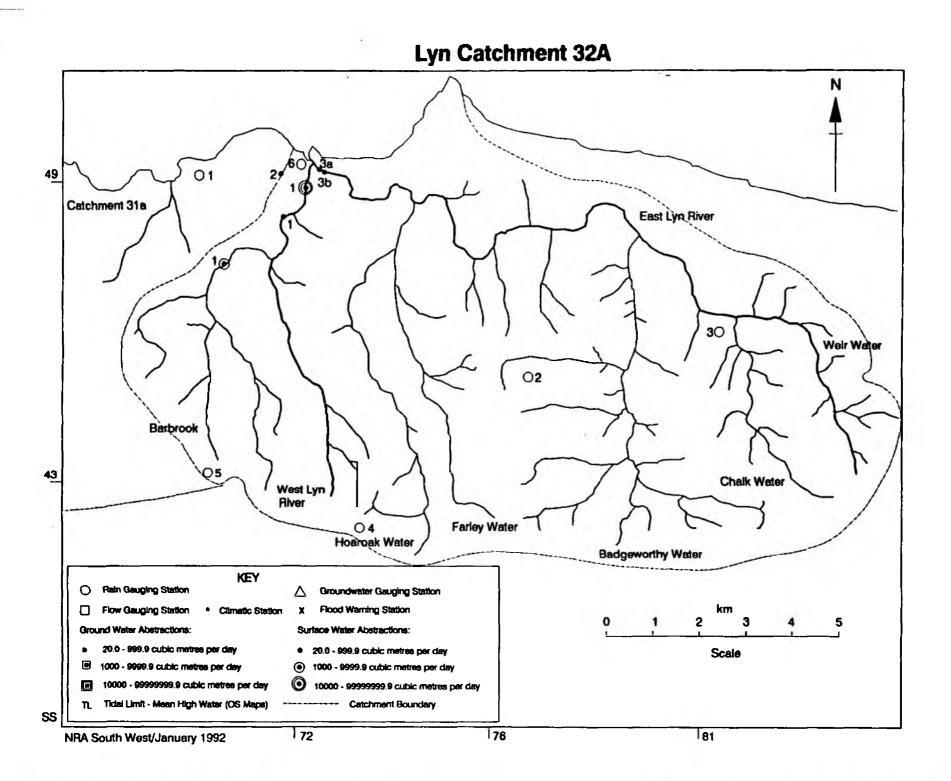


TAW CATCHMENT 30H		
NO REFERENCE NGR	LOCATION	ADDITIONAL DETAILS
RAIN GAUGING STATIO 1 RF394860 SS6	NS 4143797 Bratton Fleming	
FLOW GAUGING STATIO	NS (SURFACE)	
1 SS53F033 SS5	9303530 Yeotown	Flood Warning Station
SURFACE WATER ABSTR (20.0 - 999.9 cubic 1 08/0518 SS5	metres per day)	Industrial Processing: Misc ple
SURFACE WATER ABSTR		
(1000.0 - 9999.9 cu 1 08/0536 SS6	bic metres per day) 0903660 River Yeo,	South West Water PLC
	Loxhore	
2 08/0670 SS6 3 08/0725 SS6	1303660 Bratton Stream 5303970 Spreycott Stream	South West Water PLC
3 08/0725 SS6	5303970 Spreycott Stream	South west water PLC
SURFACE WATER ABSTR		
	.9 cubic metres per day) 4304140 Wistlandpound Reservoir	South West Water PLC





NORTH DEVON STREAMS 31A				
NO	REFERENCE	NGR	LOCATION	ADDITIONAL DETAILS
1 2	RF395607 RF395622	SS50954588 SS52004780	Lower Slade Water Ilfracombe Combe Martin Parracombe	Treatment Works
	0 - 999.9 (	cubic metres p	per day)	Private: Water Power Private: Amenity Leat Spray Irrigation (Summer)
(100	0.0 - 9999		es per day) Upper Slade Reservoir Lower Slade	South West Water PLC South West Water PLC
			ſES	Private : Holiday/Recreation Hotels Private : Schools/Charities/ Sports Establishments
	NO RAIN 1 2 3 4 SURF (20. 1 2 SURF (100 1a 1b GROU	NO REFERENCE RAIN GAUGING ST 1 RF395607 2 RF395622 3 RF395728 4 RF395829 SURFACE WATER A (20.0 - 999.9 c) 1 09/0072 2 09/0081 SURFACE WATER A (1000.0 - 9999) 1a 09/0057 1b 09/0057 1b 09/0057 1b 09/0055	NO REFERENCE NGR RAIN GAUGING STATIONS 1 RF395607 SS50954588 2 RF395622 SS52004780 3 RF395728 SS59044680 4 RF395829 SS66004480 SURFACE WATER ABSTRACTION SI (20.0 - 999.9 cubic metres F 1 09/0072 SS51904630 2 09/0081 SS69404860 SS69604870 SURFACE WATER ABSTRACTION SI (1000.0 - 9999.9 cubic metres 1 09/0057 SS50904590 1b 09/0057 SS50504530 GROUND WATER ABSTRACTION SI (20.0 - 999.9 cubic metres F 1 09/0055 S55004730 SS54904730	NO REFERENCE NGR LOCATION RAIN GAUGING STATIONS 1 RF395607 SS50954588 Lower Slade Water 2 RF395622 SS52004780 Ilfracombe 3 RF395728 SS59044680 Combe Martin 4 RF395829 SS66004480 Parracombe SURFACE WATER ABSTRACTION SITES (20.0 - 999.9 cubic metres per day) 1 09/0072 SS51904630 Bicclescombe Park Ilfracombe 2 09/0081 SS69404860 Lee Abbey SS69604870 Lynton SURFACE WATER ABSTRACTION SITES (1000.0 - 9999.9 cubic metres per day) 1a 09/0057 SS50904590 Upper Slade Reservoir 1b 09/0057 SS50504530 Lower Slade Reservoir GROUND WATER ABSTRACTION SITES (20.0 - 999.9 cubic metres per day) 1 09/0055 SS55004730 Watermouth Cove SS54904730 Holiday Park, Berrynarbour, Watermouth Castle and Watermouth Yacht Club 2 09/0079 SS55804800 Swimming Pool at Watermouth Cove Holiday Park,



LYN CATCHMENT 32A

ADDITIONAL DETAILS REFERENCE NGR LOCATION NO RAIN GAUGING STATIONS **RF395952** SS69804930 Lee Abbey, Lynton 1 Withycombe Ridge 2 RF396041 SS77104510 SS81104590 Oareford 3 RF396129 SS73504200 Chains Barrow 4 **RF396192** SS70804280 **RF396300** Longstone Barrow 5 6 **RF396371** SS72374933 Glen Lyn, Lynmouth SURFACE WATER ABSTRACTION SITES (20.0 - 999.9 cubic metres per day)Private: Miscellaneous Cliff railway 09/0001 **SS71604840** 1 intake works and premises Industrial Processing: Misc 2 SS71504920 Ladywell Stream, 09/0002 Lynton SS72404940 Council putting Spray Irrigation (Summer) 3a 09/0073 SS72504930 3Ь 09/0073 green, Lynmouth SURFACE WATER ABSTRACTION SITES (1000.0 - 9999.9 cubic metres per day) South West Water PLC 09/0056 SS70404750 West Ilkerton 1 River SURFACE WATER ABSTRACTION SITES (10000.0 - 99999999.9 cubic metres per day) 09/0086 SS72104890 Glen Lyn Cottage, Private:Water Power 1 Lynmouth