EA MIDWAYS BOX

Rivers Soar & Wreake Angling Guide 1996









Information Services Unit

Please return or renew this item by the due date

Due Date

© Environment Agency 1996 First published April 1996

All rights reserved. No parts of this publication may be reproduced, stored in a retrieval system or otherwise transmitted, in any form or by any means, electronic, mechanical, photocopying, recording or otherwise, without prior permission of the Environment Agency.

For further information, please contact: Environment Agency, Midlands Region, Sapphire East, 550 Streetsbrook Road, Solihull B91 1QT.

This document was designed by Wilson Associates Advertising and printed by Belvoir Offset

Contents

Page no.

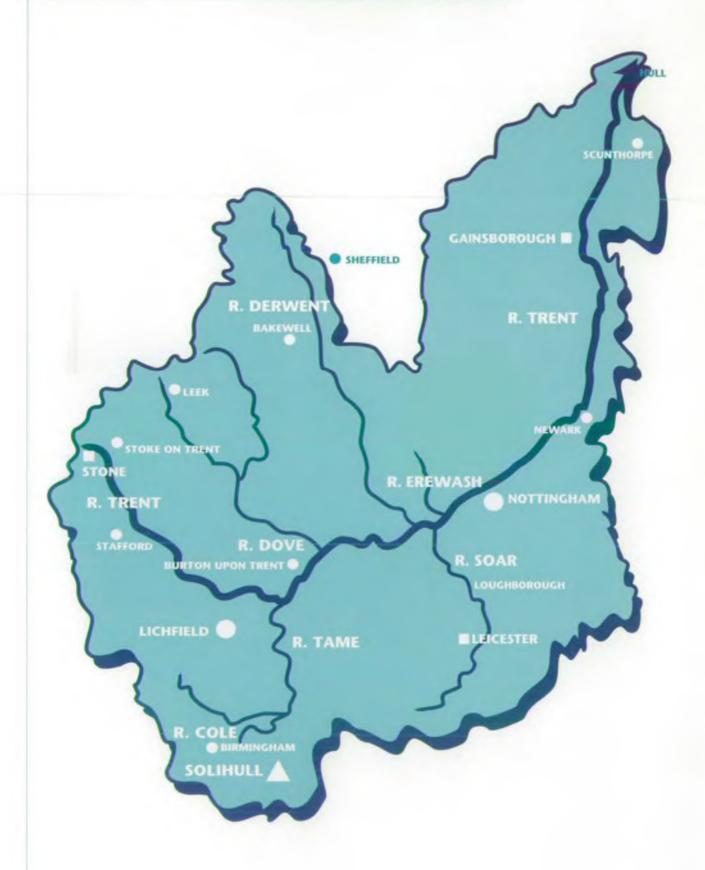
- 2. River Trent Catchment
- 3. Introduction
- 4. Angling Guide
- 7. Keep Net Code
- 8. Guide to Maps
- 9. Key to Maps
- 23. Rivers Soar and Wreake Angling Clubs Listings



Anglers on River Soar



River Trent Catchment



Introduction

This guide has been produced by the Lower Trent Area of the Environment Agency, Midlands Region. It is designed to assist anglers to fish the Soar and Wreake, giving an indication which clubs control which stretch of the river.

The guide has been produced with the assistance of many of the clubs mentioned and we would like to thank all the clubs who responded to our request for information. In all instances, we have attempted to provide you with correct details, but some details may be incorrect, due to change in ownership, incomplete records, or lack of response from clubs. Any information you may have which could update or improve the guide would be appreciated – please contact Anne-Marie Kiely at the Nottingham office, on 0115 945 5722 Ext 3665.

Environment Agency

The new Environment Agency for England and Wales is one of the most powerful environmental regulators in the world.

It provides a more comprehensive approach to the protection and management of the environment by combining the regulation of land, air and water. Its creation is a major and positive step, merging the expertise of the National Rivers Authority, Her Majesty's Inspectorate of Pollution, the Waste Regulation Authorities and several smaller units from the Department of the Environment.

The Agency exists to provide high quality environmental protection and improvement. This is achieved by an emphasis on prevention, education and vigorous enforcement wherever necessary.

THE FISHERIES FUNCTION

The Environment Agency has a duty to maintain, improve and develop fisheries, and it does so via its Fisheries Department, whose duties include enforcement work, monitoring of fish stocks, fish rearing and stocking, habitat improvement, rescue work, research and development. Approximately half of the funding for this work comes from your rod licence money, with government grant-in-aid paying for the other half. Fisheries staff include Fisheries Scientists, Fisheries Inspectors, Bailiffs, Technicians.

ROD LICENCES

All anglers aged 12 and over must have an Environment Agency rod licence – these can be obtained from any Post Office. There are two kinds of licence – one is for Salmon and Sea Trout and the other is for Coarse Fish and Non-migratory (inland) Trout. You will need the latter to fish the Soar and Wreake and at time of publishing (April 1996) the cost is £15 for a full annual licence, £7.50 for concessionary annual, £4.50 for 8–day and £1.50 for 1-day. Eligibility for concessionary licences includes those aged between 12 and 16, over 65s and those in receipt of invalidity benefit, severe disability allowance, or a war pension which includes unemployability supplement. Children under the age of 12 do not need a licence.

REMEMBER – It is a criminal offence to fish without a rod licence. YOU SHOULD ALWAYS MAKE A NOTE OF YOUR LICENCE NUMBER because if you lose your licence, and you can quote the original number, you can obtain a replacement for £5 (1996 prices). If you do not know the original number, you will have to buy a new licence. Replacements are available from the Environment Agency National Rod Licence Centre at Warrington (tel. 01925 653999). Tear off the slip on the edge of your licence and keep it safe.

MIDLANDS REGION BYELAWS

Listed below are some of the byelaws which must be observed when fishing in this region. Failure to do so could lead to prosecution. Byelaws are enforced by bailiffs, and all Environment Agency bailiffs carry warrant cards with their photograph and our logo on. Clubs also have their own bailiffs to issue fishing permits/day tickets, and to enforce club rules, which are additional to our byelaws, e.g. some clubs ban the use of keep nets.

LEGAL METHODS

The fishing equipment you may use is as follows:

- Rod and line the Environment Agency National licence covers 2 rods, which is the maximum number permitted in the Midlands Region.
- Landing Net when used with a rod and line.
- Tailer the use of a gaff is prohibited at all times.
- Keep net see below for description and use.

KEEP NETS

Most commercially available keep nets meet the byelaw specification, but it is as well to check. A keep net in the Midlands Region must:-

- be at least 2 metres long, have rings at least 35cms in diameter or 35 x 30cm if rectangular.
- be made of knotless material.
- have the holes forming at least 60% of the surface area.
- if made of knitted knotless variety, have mesh sizes between 2-8mm diameter.

Follow the National Federation of Anglers Code of Practice when using keep nets and remember that unnecessary stress can be caused to fish when water temperatures are high or when flow is inadequate.



Angler on River Soar at Barrow

HOOKS AND HOOKING

- Eels when fishing for eels on rivers and canals from 15 March 15 June inclusive, the hook gape must be 0.5 inches (12.7mm) or more.
- All species you may only trail or troll on reservoirs, ponds or lakes.

There are no other restrictions placed on hooks by the Environment Agency. However, we recommend that the handling of fish is kept to minimum and that wherever possible, anglers should use barbless or micro-barbed hooks.

USE OF LEAD

The use of lead weights is generally prohibited but may be used as follows:

- dust shot of size 8 or smaller (0.06 gramme)
- weights of 1 ounce or more (28.35 gramme)
- in lures or weighted flies
- in lead cored lines, swim feeders (providing it is integral)
- in self cocking floats

Lead and discarded line can have a devastating effect on wildlife. We recommend that even though the above weights are legal that lead substitute is used in every situation.

USE OF ROD AND LINE

Please remember the following points:-

- the line must always be attached to a rod i.e., it cannot be a handline
- · you may not use more than two rods at the same time
- you must be able to take immediate control of your rod(s)
- rod(s) must NOT be left unattended
- you may only trail or troll on reservoirs, ponds or lakes.

You are advised to check on the private rules of the fishing club for any regulations additional to the byelaws BEFORE fishing.

CLOSE SEASON ON RIVERS

It is an offence to fish for coarse fish on rivers and canals, between 15 March and 15 June inclusive. During this period, you may not use a float. When fishing for trout (rainbow or brown), salmon or eels during this period, the only baits you may use are artificial or natural fly, spinners, minnows, worms, prawns or shrimps. Note that the term "natural fly" does not allow the use of bloodworms, jokers and other midge larvae.

GENERAL POINTS

- Always ensure that you take your litter home with you, especially fishing line and weights as these can be particularly harmful to swans and other wildlife.
- Beware of overhead electricity cables. NEVER fish within 30 metres of any overhead power lines.
 Your rod does not need to make physical contact with the lines for you to be electrocuted.
- · Follow the NFA keep net code fish can suffer stress or even die if kept in a poorly immersed keep net.
- Always handle fish with wet hands and return them carefully.
- Wherever possible use barbless or micro-barbed hooks.
- The Soar is a navigation and as such is controlled by British Waterways. For their regulations
 call them on 0115 946 1017.

Keep Net Code

ALWAYS USE THE LARGEST KEEP NET POSSIBLE

Always submerge the maximum amount of keep net.





WHEN SAFE TO DO SO

on still or shallow waters always peg out the keep net to prevent collapse.



Beware of steep banks and potholes.

Always place the keep net as near to fishing position as possible - preferably immediately in front so fish can be placed quickly



WHEN RETURNING FISH TO THE WATER OR TO BE WEIGHED

Place the fish in the keep net gently and as quickly as possible.



DO collapse the keep net and place the fish gently in the weighing bag or back into the water.



- · Always wet hands before holding the fish.
- Once positioned avoid all unnecessary disturbance.
- Retain fish in keep net for minimum period of time.
- Do not overcrowd keep net when big catches are expected take two nets.



Rivers Soar and Wreake Catchments Guide to Maps



The descriptions and data in this booklet have been compiled following inspections by our staff and have been checked to ensure they are accurate wherever possible. However, changes may occur during and after the date of publication.

Descriptions and data correct at time of going to press.

Key to Maps

AC - Angling Club

AA - Anglers Association

AS - Angling Society

MO - Members Only

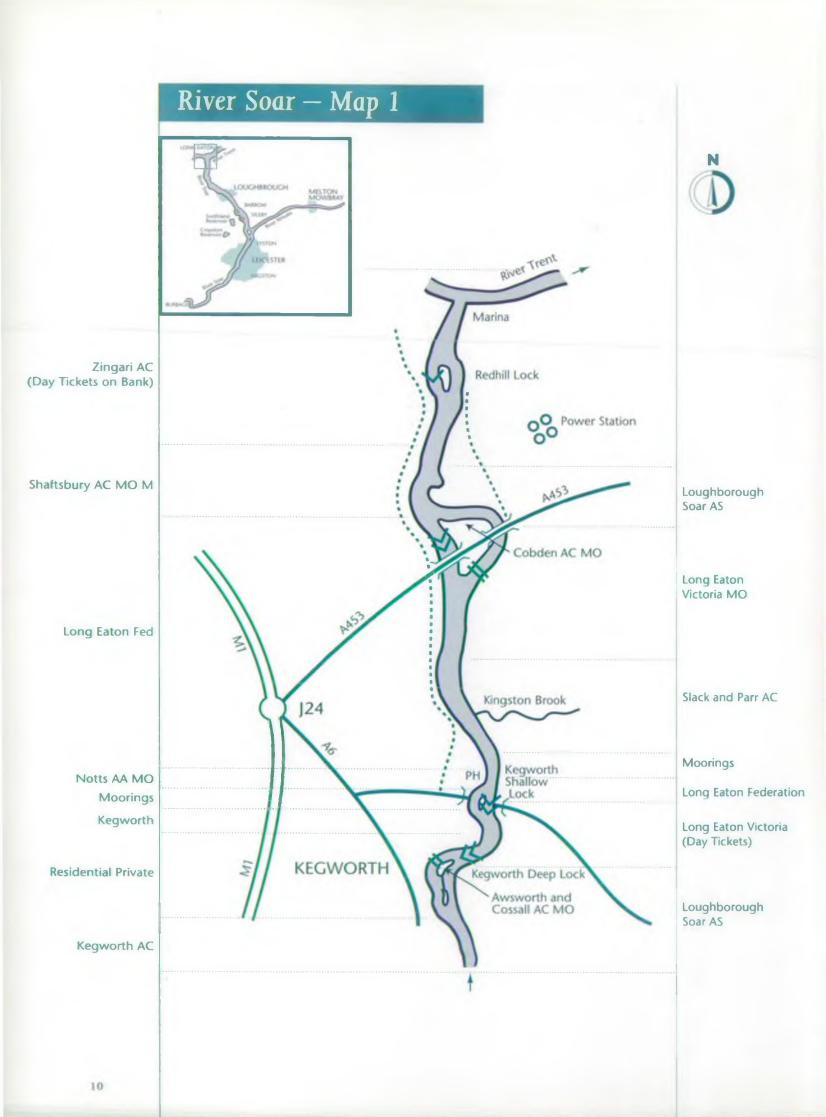
M - Matches

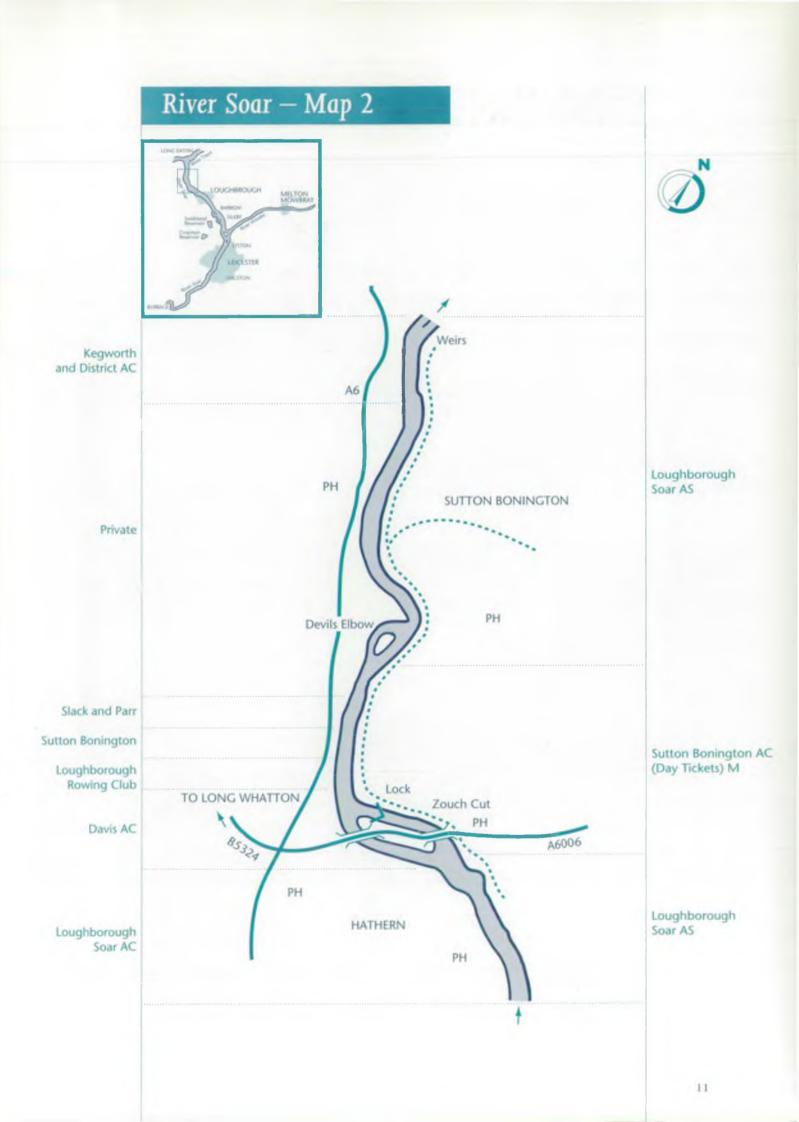
PH - Public House

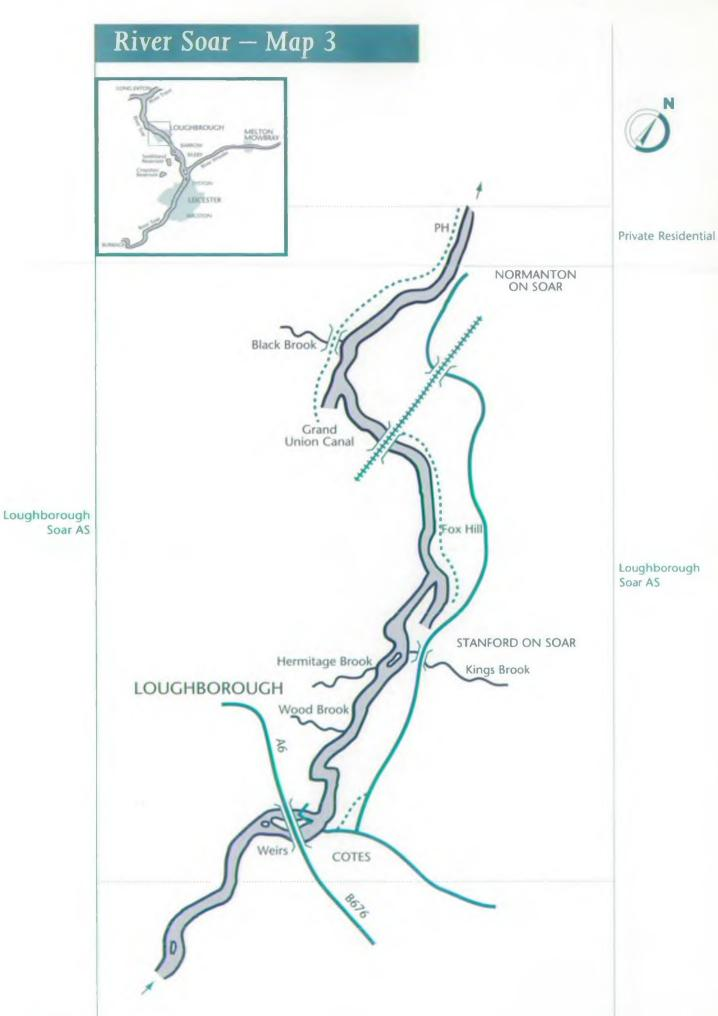
Leicester DASA - Leicester and district amalgamated society of anglers

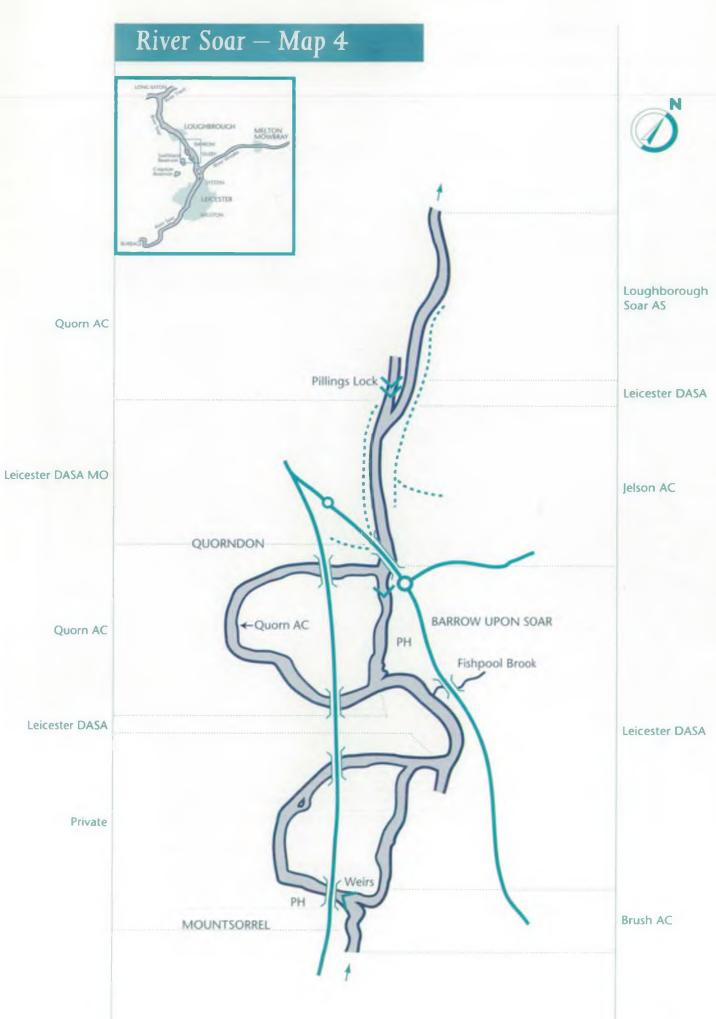
- Railway Line

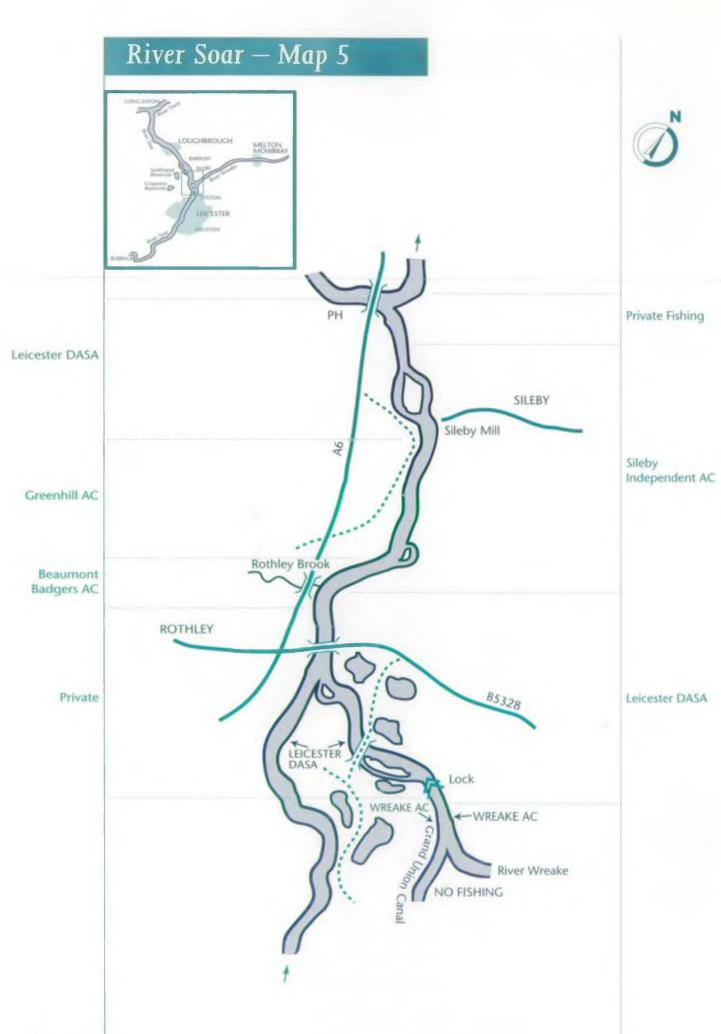
- Road
- Footpath
- River
- Weir
- Lock
- Bridge

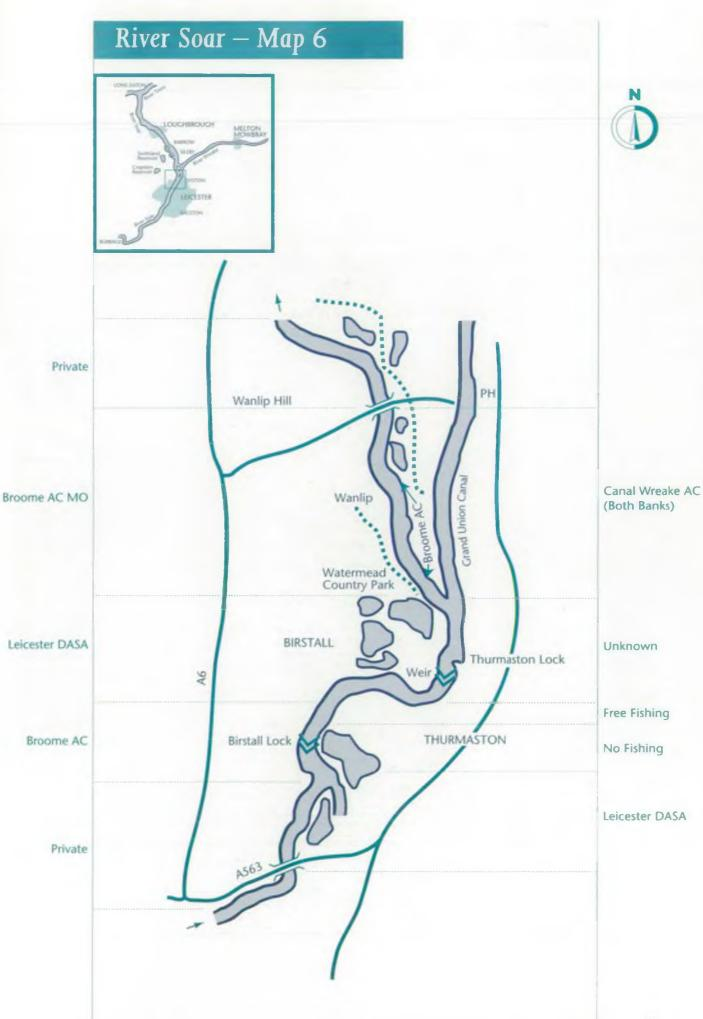


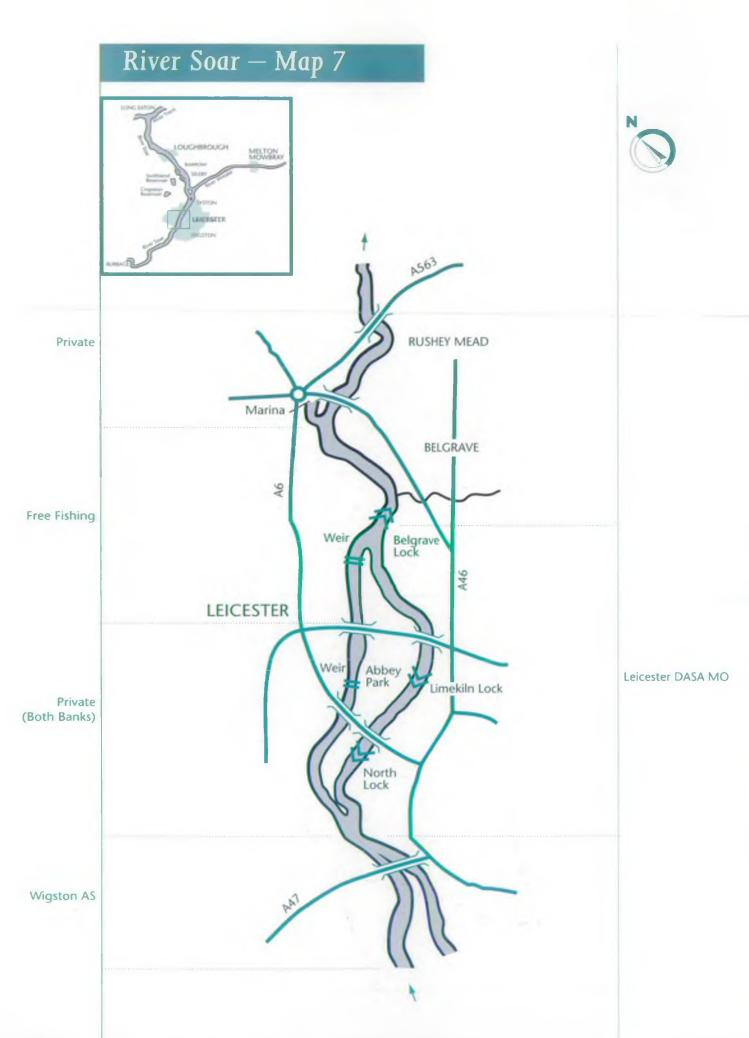


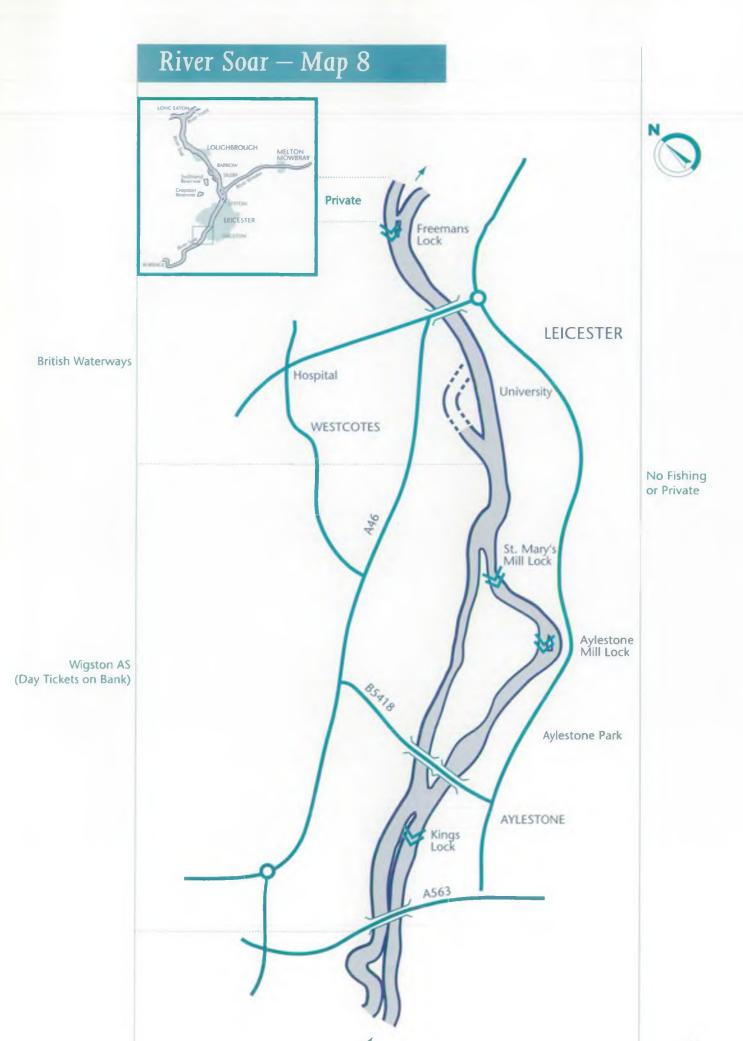


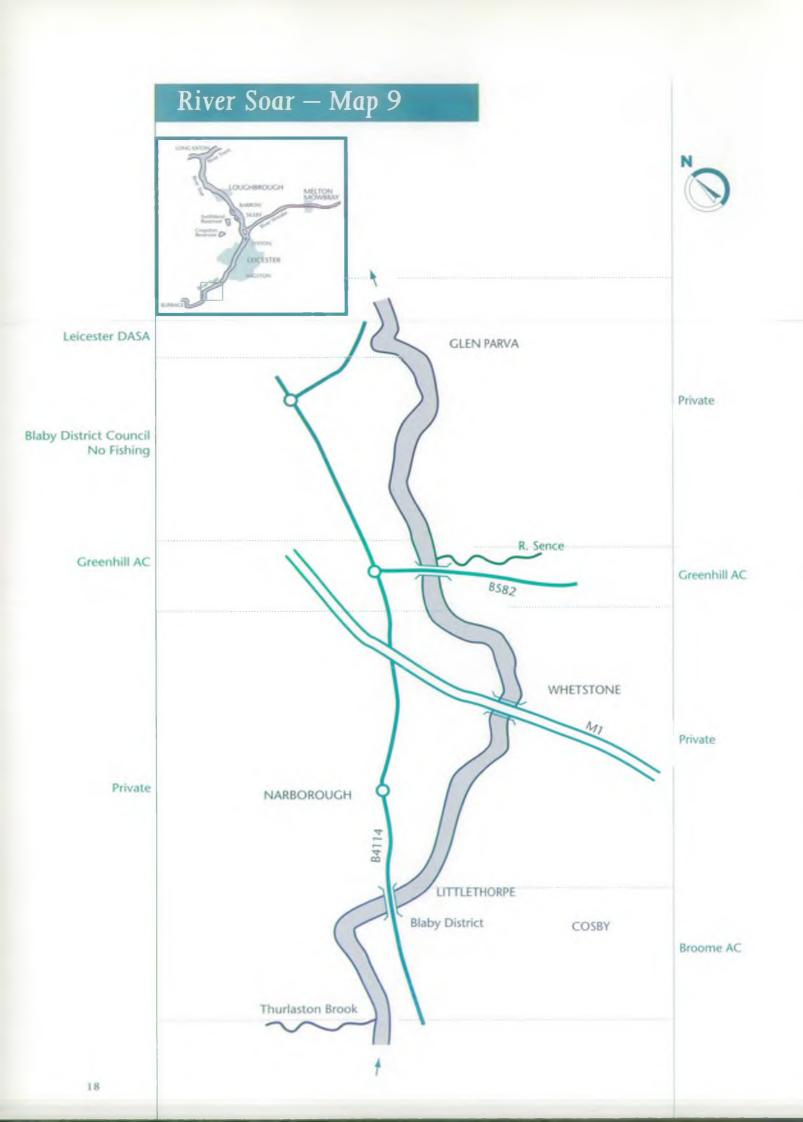


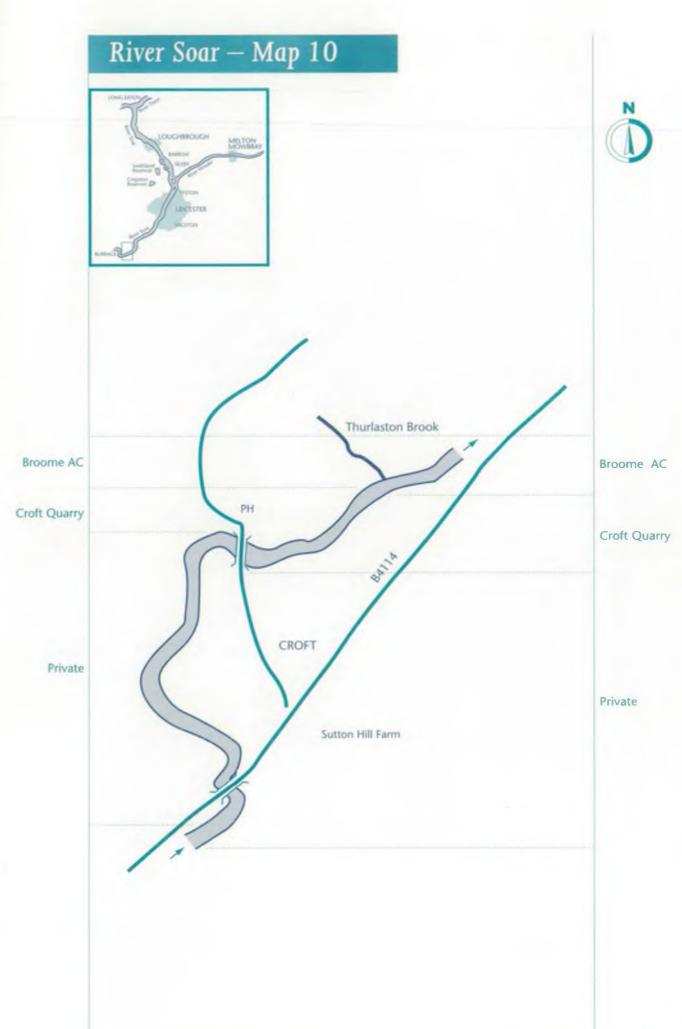


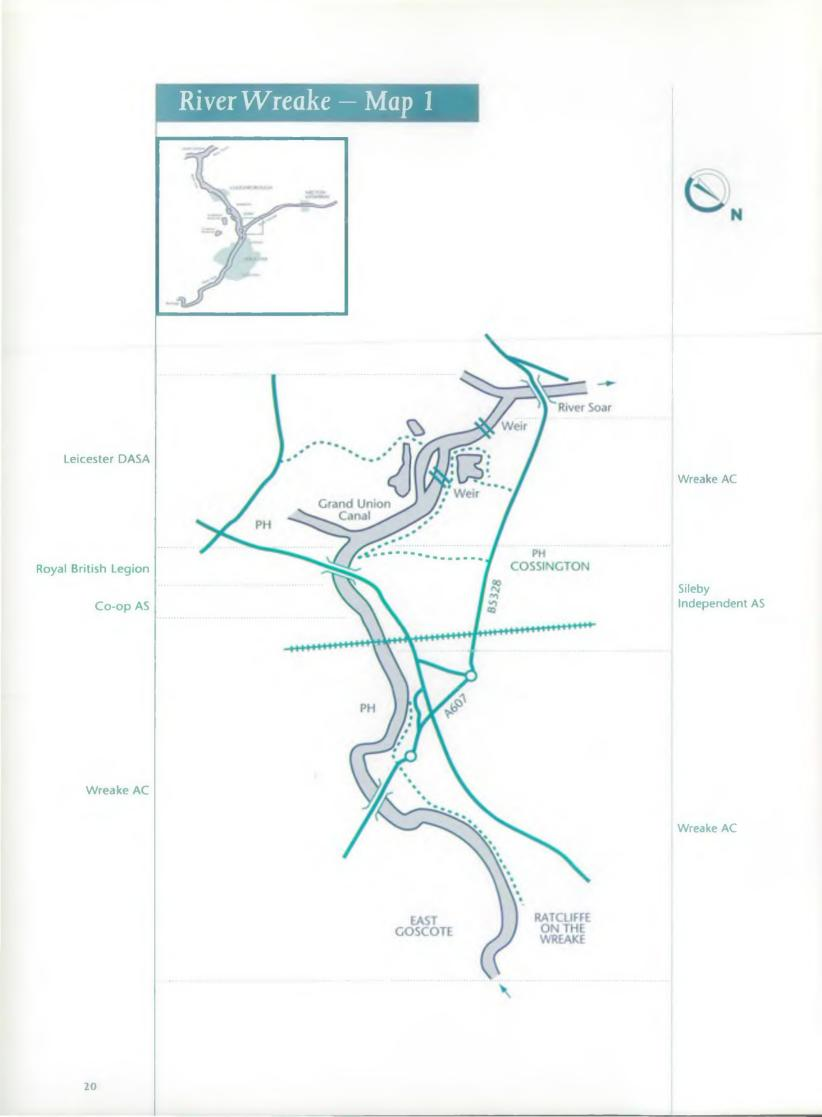


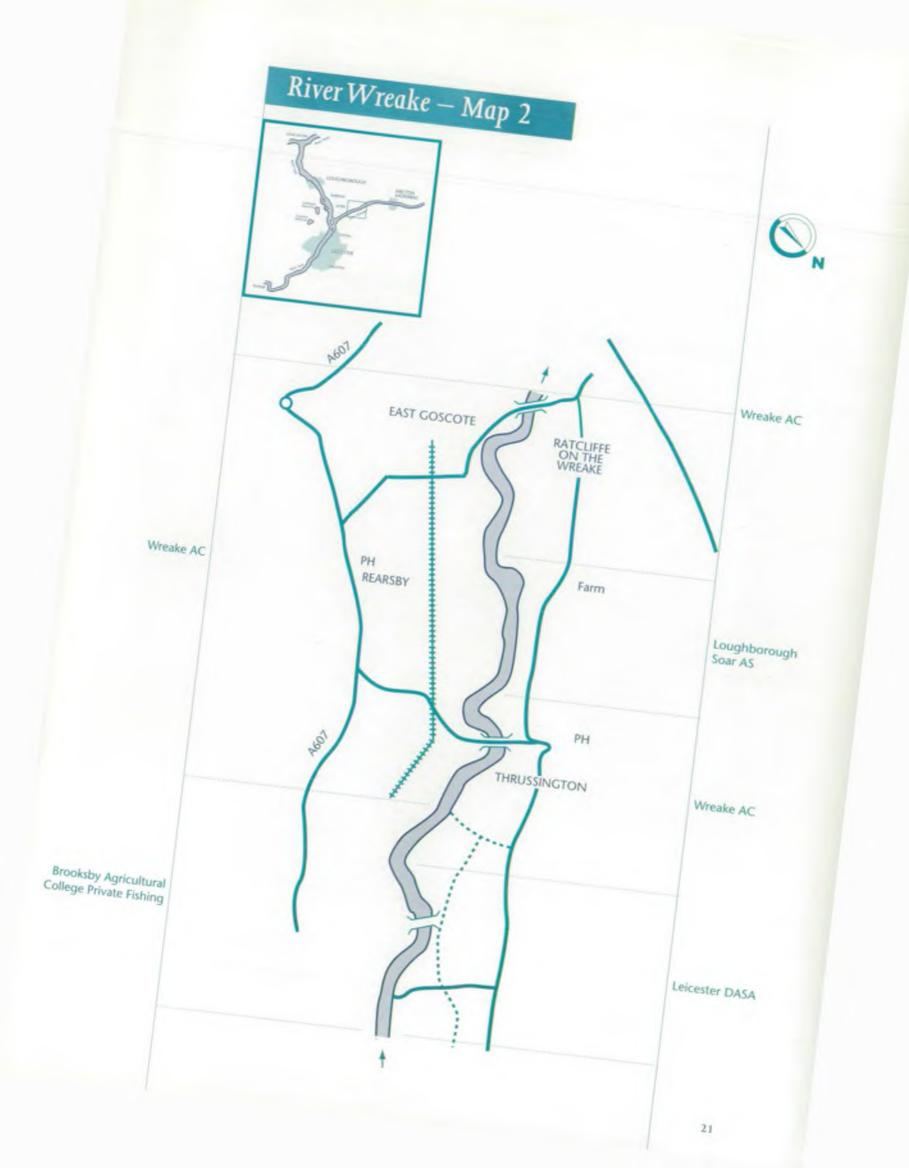


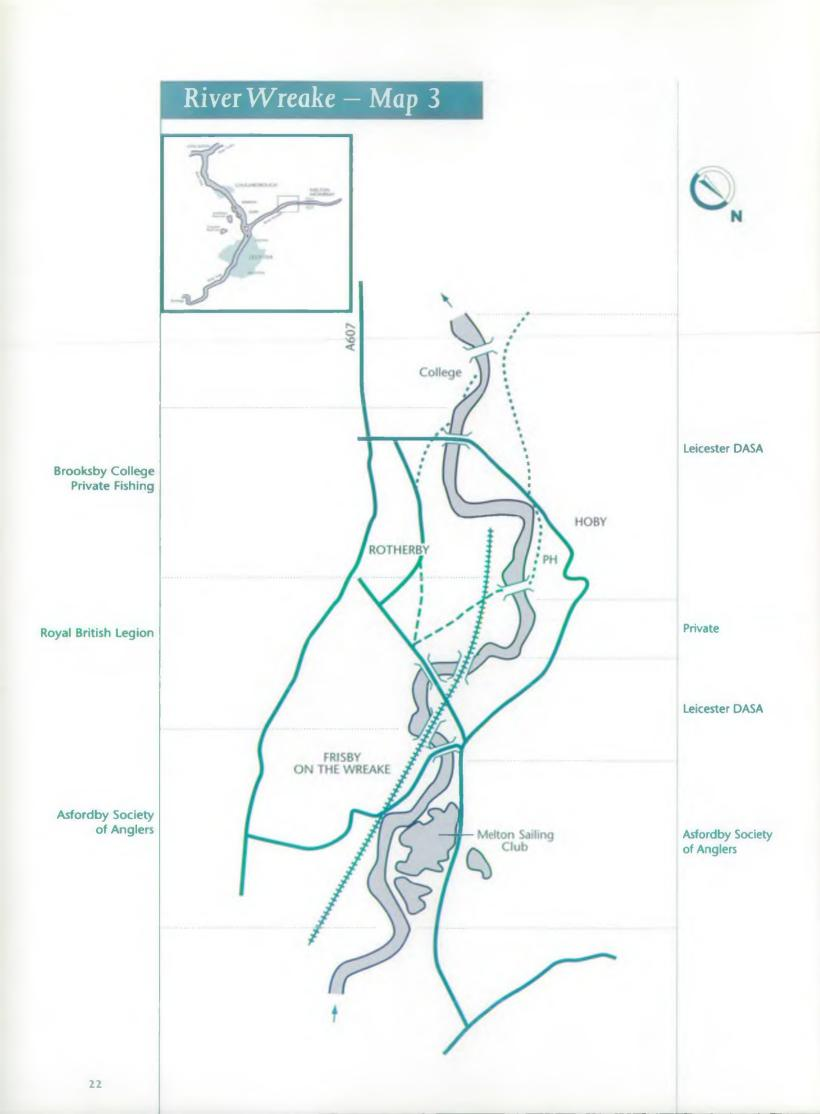


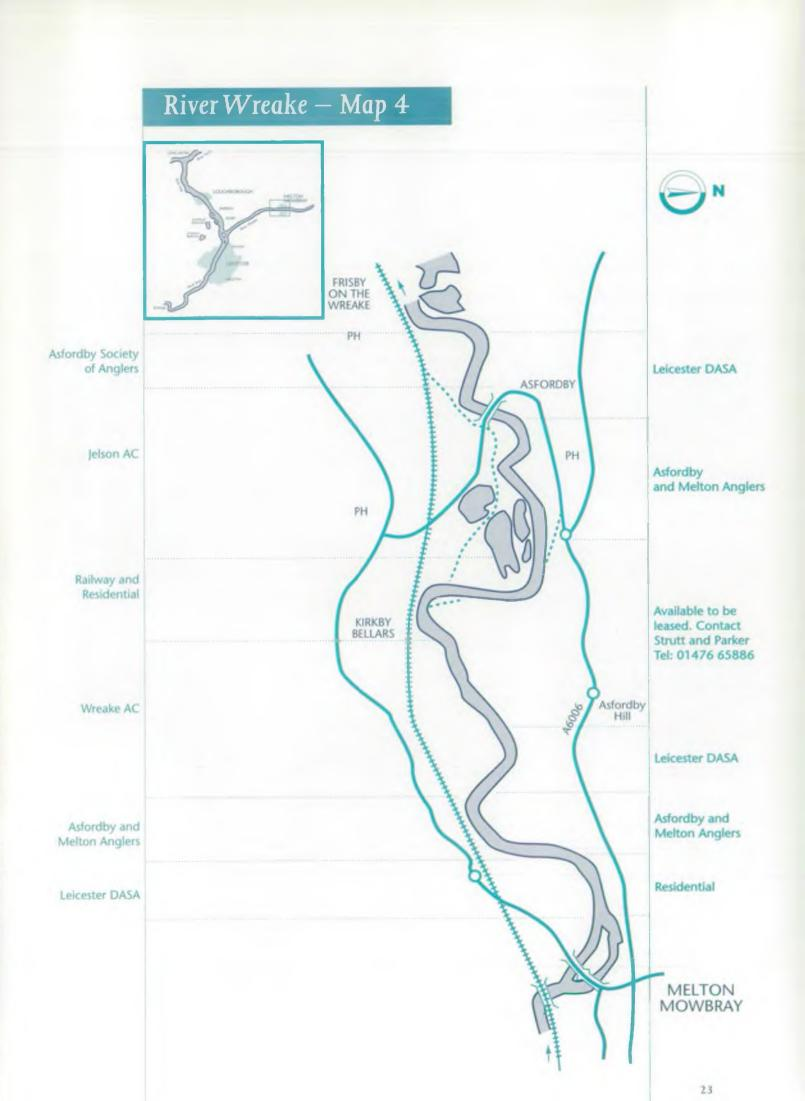












Rivers Soar and Wreake Angling Clubs and Associated Organisations

ASFORDBY SOCIETY OF ANGLERS

Under change of secretary at time of printing

AWSWORTH AND COSSALL ANGLING CLUB

Mr T Vicars, 12 Sycamore Road, Awsworth, Nottinghamshire, NG16 2SQ. Tel: 0115 932 4255

BROOME ANGLING CLUB

Mr A Smith, 73 Farrier Lane, Leicester, LE4 0WB. Tel: 0116 235 7210

COBDEN ANGLING CLUB

Mr K Jessop, 288 Curzon Street, Long Eaton, Nottingham. Tel: 0115 973 3253

IELSON ANGLING CLUB

Mr B Fossey, 431 Gleneagles Avenue, Rushey Mead, Leicester. Tel: 0116 266 6911

KEGWORTH ANGLING CLUB

Mr | Robinson, 40 Hollinwell Avenue, Wollaton, Nottingham, NG8 1JZ. Tel: 0115 928 5390

LEICESTER AND DISTRICT AMALGAMATED SOCIETY OF ANGLERS (DASA)

Mr B Fossey, 431 Gleneagles Avenue, Rushey Mead, Leicester. Tel: 0116 266 6911

LONG EATON AND DISTRICT FEDERATION OF ANGLERS

Mr W Parker, 75 College Street, Long Eaton, Nottingham. Tel: 0115 972 7164

LONG EATON VICTORIA ANGLING CLUB

Mr D L Kent, 2 Edge Hill Court, Fields Farm, Long Eaton, Nottingham, NG10 1PQ. Tel: 0115 972 4813

LOUGHBOROUGH SOAR ANGLING CLUB

Mr S Sharpe, 59 Chapman Street, Loughborough, Leicestershire, LE11 1DD. Tel: 01509 210927

NOTTINGHAM ANGLERS ASSOCIATION

Mr I Foulds, 95 Ilkeston Road, Nottingham. Tel: 0115 978 2630

OUORN ANGLING CLUB

Mr King, 27 Thirlmere Road, Barrow on Soar, Leicestershire, LE12 8QQ. Tel: 01509 413442

SHAFTSBURY ANGLING CLUB

Shaftsbury Social Club, 278 Tamworth Road, New Sawley, Long Eaton, Nottingham. Tel: 0115 973 2910

SILEBY INDEPENDENT ANGLING CLUB

Mr W Weston, 56 Millstone Crescent, Syston, Leicestershire.

SLACK AND PARR ANGLING CLUB

Mr P Gatcombe, 4 Mill Lane, Kegworth, Notts. Tel: 01509 673536

SUTTON BONINGTON ANGLERS

Mrs A Cage, 27 Willowpoole Lane, Sutton Bonington, Loughborough, Leicestershire, LE12 5NN, Tel: 01509 674873

WREAKE ANGLING CLUB

Mr G Peberdy, 61 Worcester Avenue, Birstall, Leicestershire, LE4 4GR.

ZINGARI ANGLING CLUB

Mr Shepherd, 75 Belmont Avenue, Breaston, Derby. Tel: 01332 872170

OTHER USEFUL ADDRESSES

BRITISH WATERWAYS

Trent Lock Office, Lock Lane, Long Eaton, Nottingham, NG10 2FF. Tel: 0115 946 1017

NATIONAL FEDERATION OF ANGLERS

Halliday House, Egginton Junction, Derby. Tel: 01283 734735

LEICESTER ANGLING FEDERATION

73 Farrier Lane, Leicester, LE4 0WB.

TRENT AND DISTRICT ANGLERS CONSULTATIVE ASSOCIATION

Mr N Walsh, 5 Derby Road, Homesford, Matlock, Derbyshire.

MANAGEMENT AND CONTACTS:

The Environment Agency delivers a service to its customers, with the emphasis on authority and accountability at the most local level possible. It aims to be cost-effective and efficient and to offer the best service and value for money.

Head Office is responsible for overall policy and relationships with national bodies including Government.

Rivers House, Waterside Drive, Aztec West, Almondsbury, Bristol BS12 4UD Tel: 01454 624 400 Fax: 01454 624 409

ENVIRONMENT AGENCY REGIONAL OFFICES

ANGLIAN Kingfisher House Goldhay Way Orton Goldhay Peterborough PE2 5ZR Tel: 01733 371 811 Fax: 01733 231 840

NORTH EAST **Rivers House** 21 Park Square South Leeds LS1 2QG Tel: 0113 244 0191 Fax: 0113 246 1889

NORTH WEST Richard Fairclough House **Knutsford Road** Warrington WA4 1HG Tel: 01925 653 999 Fax: 01925 415 961

MIDLANDS Sapphire East 550 Streetsbrook Road Solihull B91 1QT Tel: 0121 711 2324

Fax: 0121 711 5824

SOUTHERN Guildbourne House Chatsworth Road Worthing West Sussex BN11 1LD

Tel: 01903 820 692 Fax: 01903 821 832

SOUTH WEST Manley House **Kestrel Way** Exeter EX2 7LQ Tel: 01392 444 000 Fax: 01392 444 238

THAMES Kings Meadow House Kings Meadow Road Reading RG1 8DQ

Tel: 01734 535 000 Fax: 01734 500 388

WEISH Rivers House/Plas-yr-Afon St Mellons Business Park St Mellons

Cardiff CF3 OLT Tel: 01222 770 088 Fax: 01222 798 555



The 24-hour emergency hotline number for reporting all environmental incidents relating to air, land and water.

ENVIRONMENT AGENCY EMERGENCY HOTLINE 0800 80 70 60



Further copies may be obtained from: Environment Agency, Midlands Region, Fisheries Department, Trentside Offices, Scarrington Road, West Bridgford, Nottingham NG2 5FA

Information Centre
Head Office

Class No

Accession No