EA ANGLIAN BOXI



www.environment-agency.gov.uk

Manor Wall and Landguard Fort Sea Defences, Felixstowe

Part of the Southern Felixstowe Coastal Strategy Option Selection Scoping Consultation Document

February 2003



The Environment Agency is the leading public body protecting and improving the environment in England and Wales.

It's our job to make sure that air, land and water are looked after by everyone in today's society, so that tomorrow's generations inherit a cleaner, healthier world.

Our work includes tackling flooding and pollution incidents, reducing industry's impacts on the environment, cleaning up rivers, coastal waters and contaminated land, and improving wildlife habitats.

Published by:

Kingfisher House Goldhay Way Orton Goldhay Peterborough PE2 5ZR Tel: 01733 371 811 Fax: 01733 231 840

© Environment Agency February 2003

All rights reserved. This document may be reproduced with prior permission of the Environment Agency.

Context

The Environment Agency (The Agency) is responsible for managing the flood risk in many areas arising from rivers and the sea.

Prompted by growing concerns over several areas in Felixstowe that are susceptible to tidal flooding, Suffolk Coastal District Council and the Agency appointed the engineering consultants Halcrow to prepare the Southern Felixstowe Coastal Strategy Plan. This plan sets out the management of flood and coastal defences along the section of coast between the War Memorial and the end of Trinity Terminal of the Port (please refer to Suffolk Coastal District Council's consultation document for details). Suffolk Coastal District Council are responsible for most of the frontage, although the Environment Agency are responsible for flood defences.

The Strategy Plan recommends improvements for flood and erosion protection along this length of coast over the next 10 – 15 years. Developing a flood defence strategy for this area will take some time and some areas along the frontage have been identified which would benefit from prompt flood defence works.

Black & Veatch Consulting (BVC) was appointed by the Environment Agency to assess the need for any urgent works to the flood defences at the present time. Two key areas have been identified where the flood defences may need to be improved in the short term: **Manor Wall** area and **Landguard Fort**. This document identifies a range of possible options to manage these defences. We would like your comments on our proposals.

The study area

The town of Felixstowe is located on the Suffolk coast between the River Deben and River Orwell estuaries (see Figure 1). The northern part of the town is built on higher ground, sloping down to the south east and south west. For most of the town, flood defence is provided by a flood wall landward of the promenade. At Manor Wall the sea wall is also the flood defence. The flood defences protecting the town south of Manor Wall then cross Landguard Common to Landguard Fort, then run into the Port of Felixstowe (see Figure 1).

Manor Wall is situated within the main tourist area in Felixstowe. It directly protects two caravan parks and other tourist-related amenities, recreational and commercial areas and a small number of permanent dwellings from flooding. Landguard Fort defences protect the historic site, in a less

developed area. The wider flood risk area for the town includes much of the Port and town of Felixstowe.

The study area has some features of interest. To the south of the town lies Landguard Common, which is a Site of Special Scientific Interest (SSSI) and Local Nature Reserve (LNR). Landguard Fort, to the west of Landguard Common, is an important heritage site. The Common and Fort together are designated as a Scheduled Monument.

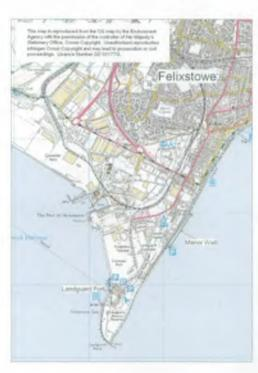


Figure 1 Location Map

Why is there a need for flood defence work?

This document is concerned with two key issues: the proposed works to **Manor Wall** flood defence and the works to **Landguard Fort** flood defence.

An initial assessment of the effectiveness of the flood defences identified that defences at Manor Wall and the area to the west of Landguard Fort are in a poor state of repair.

Manor Wall

The Manor Wall sea defences comprise a sloping concrete revetment wall topped by a concrete wave wall. In some areas, the concrete has become worn and damaged. Beach levels on the frontage have fallen, and the timber groynes, which act to retain the beach, are in poor condition.

If nothing is done to improve the condition of the defences, the area protected by the seawall will become increasingly vulnerable to storm attack, which will increase the risk of flooding to the town.



Groynes in poor condition



Erosion of wall, concrete worn and damaged. Fallen beach levels expose the toe of the wall

Landguard Fort

Flood defences at Landguard currently run around Landguard Fort from Landguard Common to the viewing platform at the port. Failure of sheet piling in the harbour (next to the viewing platform), has made the flood defence embankment directly behind it vulnerable to storms. In November 2002 a large amount of shingle was placed in front of the sheet piling as a temporary measure to prevent further problems, however this is not a long term solution.

If work is not carried out, the flood wall beside Landguard Fort is at increasing risk of failure and could be breached causing widespread flooding. In addition, continued erosion of the area will affect adjacent historical structures.



Sheet piling failure has allowed the land behind to erode

How are flood defence options selected?

Options are being investigated for the management of the flood defences in the short term, whilst the overall Southern Felixstowe Coastal Strategy for the sea defences for the whole frontage between the War Memorial and the end of the Trinity Terminal of the Port is finalised. It is important that the short term options do not affect the long term strategic flood defence proposals, so only compatible options will be considered.

The range of engineering options will be assessed on technical, economic and environmental grounds. Part of the work is to undertake an Environmental Impact Assessment, a process by which the effects of a development on the environment are evaluated and issues of concern are investigated in more detail.

This consultation document aims to provide interested parties with an opportunity to provide feedback on the suggested options for Manor Wall and Landguard Fort flood defences and to identify the main impacts associated with the proposed options (see next section). It is also a valuable opportunity for us to gather any relevant local information that you may have, or could supply, which could contribute to the appraisal process.

We will consider your responses as part of our assessment of the potential impacts of the proposed options and select a preferred option for Manor Wall and Landquard Fort sea defences, based on the appraisal findings.

Please find enclosed a consultation reply slip intended to aid you in making a response. We would appreciate the return of all comments by March 15 2003.

In addition to this consultation document there will be an **exhibition held at Felixstowe Leisure Centre on 13 and 14 February 2003**. The display will contain details of the proposed options, and there will be staff from the Agency, BVC and Suffolk Coastal District Council on hand all afternoon to answer your questions.

Consultation with organisations and individuals who have an interest in the scheme will be undertaken at key stages throughout the programme as shown in Table 1.

Table 1 Outline of the Consultation Process

Stage in Programme	Consultation Opportunity	Time Frame
1. Initial appraisal (current stage)	Initial consultation with the local community, landowners, statutory authorities and other parties.	Spring 2003
2. Detailed option assessments3. Selection of option	Discussion of key issues with interested parties Consultation with organisations and	Spring 2003 Spring/ Summer
	individuals who expressed an interest in response to this consultation document	2003
4. Submission of planning application with an Environmental Report	Environmental report available for public comment	Summer 2003
5. Detailed design	Consultation with organisations and individuals who expressed an interest in response to the consultation	Autumn 2003
6. Commencement of	documents Continued consultation	Spring
construction	with interested organisations during the construction phase	2004

What are the key issues?

During the process of assessing the various options we will consider all aspects of the natural and human environment. Manor Wall is a tourist area, with caravan sites and other tourist accommodation, this sustains many businesses in Felixstowe. In addition to the tourist issues the beach is used for fishing and amenity.

The cultural heritage of Landguard Fort is an issue as the fort is a nationally important scheduled monument. It is internationally significant and is valued highly by English Heritage. The fort has been renovated over the last five years.

With regard to both the Manor Wall and Landguard Fort options consideration will be given to any potential impacts on the sites designated for nature conservation and archaeology which are close to the works.

There could be short term construction impacts in both areas in terms of traffic disruption and amenities.



What are the possible flood defence options?

A number of possible construction options have been identified as outlined below. The list is not definitive and suggestions for additional options will be considered.

Manor Wall

Option 1: Do Nothing

Wait until the Strategy Plan is implemented. This would result in further deterioration of the flood defences and hence an increased risk of flooding to Felixstowe town and port.

Option 2: Repair or replace concrete blocks only

Any worn concrete blocks would be repaired or replaced in order to prolong the life of the existing sea wall.

Option 3: Improve the beach by repairing groynes and recharge

Groynes retain the sand/shingle on the beach and recharge will replace sand and shingle lost from the exposed beach sections, protecting the sea wall and maintaining a beach environment, see Figure 3.

Option 4: Protect the wall with a rock toe

Rocks would be placed at the base of the sea wall to protect the sea wall by reducing the damaging effect of waves, see Figure 4.

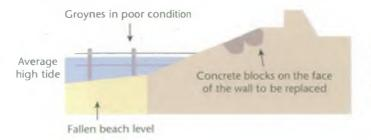


Figure 2 Current condition of the flood defences, option 2

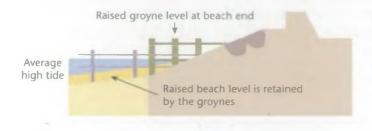


Figure 3 Groyne improvement and beach recharge, option 3



Figure 4 Use a rock toe to protect the wall, option 4

Landguard Fort

The proposed options are outlined below and shown in Figure 5.

Option 1: Do Nothing

Allow the sheet piling in front of Landguard Fort to continue to deteriorate. A possible breach could occur, increasing the risk of flooding to Felixstowe town and port, and the fort. There may be erosion of the fort structures.

Option 2: Replace the existing flood defence

The existing flood defence is an earth bank and steel sheet piling in front of Landguard Fort. This option would replace the piling and maintain the existing flood defence bank around the fort.

Option 3: Retired flood defence line

Allow the piling in the harbour to continue to fail. Change the line of defence from the flood defence seaward of Landguard Fort, with either an earth embankment or brick wall alongside the port. The exact location of this line is not fixed. There would be no flood protection provided to the fort, and erosion behind the failed piling would continue.

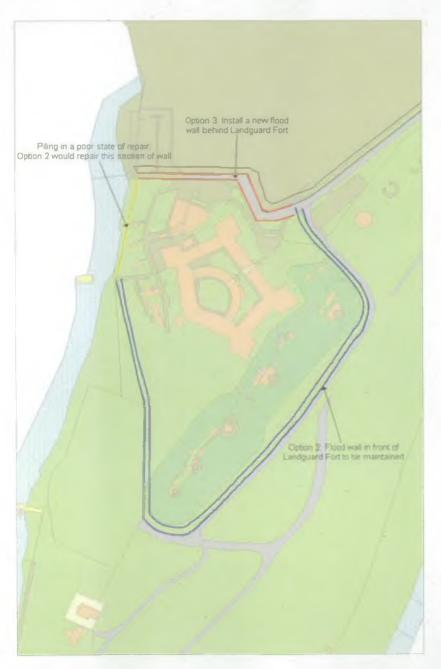


Figure 5 Proposed options for Landguard Fort

Who will be consulted about the study?

The following organisations and individuals are being contacted as part of the study.

Statutory Consultees

Environment Agency Anglian Region

DEFRA

English Nature

Suffolk Coastal District Council

Department of Transport Office of the Deputy Prime Minister

Countryside Agency

English Heritage

Suffolk County Council

Ministry of Defence

Harwich Haven Authority

Non-Statutory consultees

Crown Estate Commissioners

Eastern Sea Fisheries Joint Committee

National Trust

Royal Yachting Association

Suffolk Wildlife Trust

Trinity House Lighthouse service

East of England Development Agency

Inland Waterways Association

Wildfowl And Wetlands Trust

British Trust for Ornithology

BASC Eastern England Centre

Essex and Suffolk Water

Norfolk & Suffolk Anglers
Consultative Association

East Anglia Fishermens Association

Suffolk County Anglers Association

RSPB

Ramblers Association

Suffolk Biological Records Centre

Landguard Caravan site

Felixstowe Beach Caravan Park

The Landguard Ranger

Felixstowe Sea Angling Society

Felixstowe Chamber of Trade and Commerce

Port of Felixstowe

Felixstowe Regeneration Forum

Consultation Contact

If you have any queries or issues you wish to discuss, please contact:

Ben Lutyens, Environmental Scientist

Black & Veatch Consulting Grosvenor House 69 London Road Redhill Surrey RH1 1LO

Telephone (01737) 856 325 E-mail: lutyensb@bv.com

or

Loreta Adams, Project Manager

Environment Agency (Anglian Region) Kingfisher House Goldhay Way Orton Goldhay Peterborough PE2 5ZR

Telephone (01733) 371 811

E-mail: loreta.adams@environment-agency.gov.uk

ENVIRONMENT AGENCY HEAD OFFICE

Rio House, Waterside Drive, Aztec West, Almondsbury, Bristol BS32 4UD Tel: 01454 624 400 Fax: 01454 624 409

www.environment-agency.gov.uk www.environment-agency.wales.gov.uk

ENVIRONMENT AGENCY REGIONAL OFFICES

ANGLIAN Kingfisher House Goldhay Way Orton Goldhay Peterborough PE2 5ZR Tel: 01733 371 811 Fax: 01733 231 840

MIDLANDS Sapphire East 550 Streetsbrook Road Solihull B91 1QT Tel: 0121 711 2324

Fax: 0121 711 5824

NORTH EAST **Rivers House** 21 Park Square South Leeds LS1 2QG Tel: 0113 244 0191

Fax: 0113 246 1889 NORTH WEST PO Box 12

Richard Fairclough House **Knutsford Road** Warrington WA4 1HG Tel: 01925 653 999 Fax: 01925 415 961

SOUTHERN Guildbourne House

Chatsworth Road Worthing

West Sussex BN11 1LD Tel: 01903 832 000 Fax: 01903 821 832

SOUTH WEST Manley House Kestrel Way Exeter EX2 7LQ Tel: 01392 444 000 Fax: 01392 444 238

THAMES

Kings Meadow House Kings Meadow Road Reading RG1 8DQ Tel: 0118 953 5000 Fax: 0118 950 0388

WALES 29 Newport Road

Cardiff CF24 OTP

Tel: 029 2077 0088 Fax: 029 2079 8555



ENVIRONMENT AGENCY GENERAL ENQUIRY LINE

0845 9 333 111

ENVIRONMENT AGENCY FLOODLINE

845 988 1188

ENVIRONMENT AGENCY EMERGENCY HOTLINE

0800 80 70 60



EA-ANGLIAN



www.environment-agency.gov.uk

We welcome feedback including comments about the content and presentation of this report.

If you are happy with our service please tell us. It helps us to identify good practice and rewards our staff. If you are unhappy with our service, please let us know how we can improve it.

For further copies of this report or other reports published by the Environment Agency, contact general enquiries on 0845 9333111 or email us on enquiries@environment-agency.gov.uk

