

### NATIONAL LIBRARY & INFORMATION SERVICE

#### SOUTHERN REGION

Guildbourne House, Chatsworth Road, Worthing, West Susser BN11 1LD INRA



National Rivers Authority

Southern Region Regional Office

ENVIRONMENT AGENCY

054668



Awarded for excellence





### Landgate Bistro

#### 5/6 Landgate, Rye East Sussex TN31 7LH Telephone: (01797) 222829

Fresh local fish, game, meat and vegetables in season Scallops, Squid, Eel, Monkfish, Mussels, Sole, Brill Wild Duck, Hare, Pigeon, Rabbit, Local Lamb

Open Theselay to Saturday from 7.00pm



## The Union Inn

DINNERS

FINE WINES

East Street, Rye, East Sussex TN31 7JY Rye (01797) 222334

15th Century Free House

# The Ppres Inn

GUN GARDENS, RYE, EAST SUSSEX TN31 7HH Tel: RYE (01797) 223248

\* \* \*

Under the Personal Management of the Owners Dick and Babs Pearce since 1984

\* \* \*

For the very best in Ales, Lagers and Wines \* \* \*

Acknowledged in most of the <u>Good</u> Pub and Food Guides for Fresh Fish, Lamb and Game Dishes



1995 WHICH GOOD COUNTRY PUB GUIDE ONE OF THE TOP 1,000 PUBS IN ENGLAND, SCOTLAND AND WALES







### Cinque Ports Pottery

THE MONASTER

Follow the entire process of pottery being made through our public gallery

Viewing times 10am - 12pm and 1.30pm - 4.30pm weekdays Showroom open 7 days a week. Telephone: Rye (01797) 222033 CINQUE PORTS POTTERY, RYE, SUSSEX, ENGLAND



DAVID SHARP CERAMICS 55 The Mint, Rye, East Sussex TN317EN England Tel: Rye (01797) 222620

Traditional Studio Pottery (Est. 1965) specialising in Bird/Animal Figurines

Large Selection of House Names/Numbers signs made to individual requirements

SHOWROOM OPEN 7 DAYS A WEEK

Mail Order Catalogue available from above address

### SEA CRUISERS of RYE

## Well-Stocked Yacht Chandlers


A wide range of hardware including Rope, Hose, Cleaners, Paints, Stainless Fastenings, etc. Clothing, Calor and Camping Gaz. Boat and Outboard Sales & Service all at:

### **SEACRUISERS** WINCHELSEA ROAD

(01797) 222070



OPEN 7 DAYS A WEEK



WHATHER LNIORMATION

Marine call for area Shoreham to North Foreland can be obtained by dialling 0891 500 456. Fax forecast for the same area dial 01336 400 456.

3-5 day planning dial 013:


01336 400471 Fax 0891 500992 Tel

Satellite pictures can be obtained by dialling 01336 400 499

Weather forecasts can also be obtained from Dover Coastguard (VHF ch 69) or Rye Harbour office Tel: 01797 225225 (VHF Ch 14).

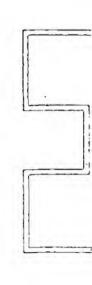






side of the channel (international regulations) keeping clear of any sailing dinghies that may be encountered. When berthing at the harbour office, vessels should turn and "stem the tide" berthing at the nearest available ladder to the office. Fenders/slipper boards are not normally practical with fast rising tide and could become a hazard (See tide tables leaflet at back).

Distances from Rye Boologne: 32 Nautical miles Folkestone: 22 Nautical miles Dover: 26 Nautical miles Ramsgate: 41 Nautical miles Newbayen:/ 32 Nautical miles Brighton: 39 Nautical miles Dunkirk: / 63 Nautical miles 55 Nautical miles St. Valary: Eastbourne: 21 Nautical miles



makes a second second second

and the set of the state of the

IDAL INFORMATION

Chart Datum at Rye is 3.95 metres (13 ft) below Ordnance Datum (Newlyn). Depth of water over the sand bar at the entrance:

Predicted height from tables plus 1.2 metres Duration of mean rise at Rye Harbour.

Springs: 3 hours 15 minutes Neaps: 5 hours 00 minutes

Latest observations suggest the position of the channel has stabilised approximately 50 metres eastward of the Western tripod beacon.



Average water depths in the channel at entrance as follows:


At M.H.W.S 5.5 metres (19.2 ft)/ M.H.W.S 4.5 metres (15 ft)/

Corrections for levels and times of high water should be added/subtracted to convert Rye tide tables for us at the following coastal areas.

Hastings:	Minus .24 m	Minus 2 minutes
Dungeness:	Plus .30 m	Minus 6 minutes
Folkestane:	Minus .50 m	Minus 15 minutes

Largest vessels permitted 71.6 metres (253 ft) with maximum draft 4.12 metres (13.5 ft). These maximum lengths presently under review to permit vessels of maximum length 83 metres during daylight hours only.

It is advisable for vessels entering Rye for the first time to time their arrival during daylight hours. Although vessels can enter Rye from three hours before high water it is suggested that those unfamiliar with the port should not enter the harbour until High water minus one hour or nearer the "top of the tide". Vessels should proceed into Rye keeping close to the Starboard





#### Fresh Water/Power

Fresh water is available at both sites, shower and toilet facilities are available at both sites, with access codes available from Harbour staff. Electricity is not yet provided at visitors moorings. Power leads and portable generators can be obtained from the Harbour Master for vessels moored at the Harbour office moorings.

#### Slipways/Repairs

A public users slipway is provided at Rye, harbour on the West side of the River Rother. Slipway can be used for launching a recovering craft. Car and trailer parking is available within?



easy reach. Details of charges available from Harbour Master. Arrangements for repairs can be made through boatyards or Harbour Master.

#### Gas Oil/Petroleom

Gas oil is available from Sandrock Marine situated in the Rock Channel, generally open normal office hours only Further supplies from Floating barge in the middle channel. Tides permitting, the barge is self operated 24 hours per day with "Smart" card operation (obtained by arrangement with operator) and tokens available from local chandlers and/or Harbour Master. Petroleum and diesel can be purchased from local garages at both Rye Harbour village and the town of Rye.

Chandlery-and-Provisions Details from Harbour Master

#### Communications

4

British rail station within easy walk of town moorings. Journey time to London (Changing at Ashford) approximately 1 hour 45 minutes. Times of trains available from British Rail passenger enquiries (01732 770111) or Harbour Master. International airports at Gatwick (65 miles) and Heathrow (102 miles). Both approximately 1 hour 30 minutes by road. and runs straight (329 degrees) for half a mile to Rye Harbour village on the west and the Harbour office on the east. Attention must be paid to west training wall which submerges at high water but well marked by beacons and withes every 100 metres. The east training wall is sloping and never submerges being marked by starboard hand beacons and lights. The river Rother has a maximum flood stream of five knots during spring tides and reaches maximum velocity between H.W. -2 hours and H.W. -1 hour. Attention should be paid to commercial traffic indication lights above the Harbour office on the starboard side. Visitors staging of timber construction will be visible just above the Harbour office. All new arrivals must stop here and report to the Harbour Master for berthing instructions and further navigational information.

WELCOME TO RYE

The Port of Rye'is tidal with all vessels progressively taking the ground at low water. Vessels should not approach the port more than two hours before or 3 hours after high water. Vessels generally dry into soft mud but hard standing can be provided on request. All arriving vessels are requested to stop temporarily at the holding berths adjacent the Harbour office and report to the Harbour Master.

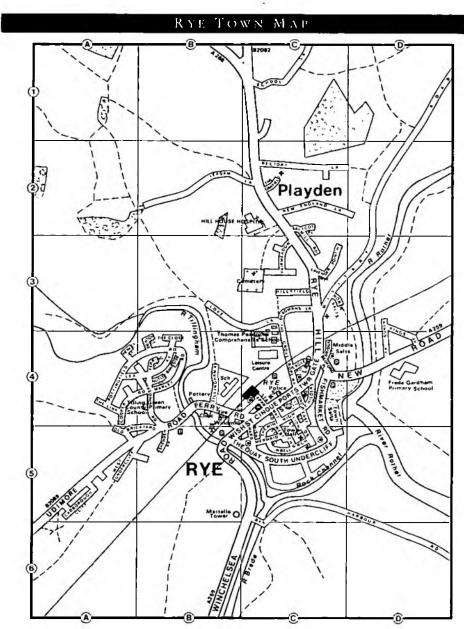
#### Moorings

Visiting craft up to a length of 15 metres can generally be accommodated at the Strand Quay moorings, Rye Town. Larger vessels are advised to make prior arrangements with the harbour master before arrival. Moorings in Rye (some 3



miles from the sea) comprise steel piled wall with good timber fendering and access ladders placed every 15 metres. Moorings for vessels up to a maximum of 25 metres provided at the harbour office (1 mile from the sea) against timber piles.

3



Reproduced by permission of Estate Publications. © Estate Publications. Crown Copyright reserved. \*Based upon Ordnance Survey mapping with the permission of the controller of HMSO © Crown Copyright.\*

© National Rivers Authority (1995) First published (March 1995)

All rights reserved. No parts of this publication may be reproduced,stored in a retieval system or otherwise transmitted, in any form or by any means, lectronic, mechanical, photocopying, seconding or otherwise without the prior permission of the National Rivers Authority.

The document was designed by GSB Associates and printed by Geerings on Sequel Satin TCF.


The NRA is committed to the principles of stewardship and sustainability. In addition to pursuing its statutory responsibilities as Guardians of the Water Environment, the NRA will aim to establish and demonstrate wise environmental practice throughout all its functions.

NRA Southern Box 5

#### APPROACHES TO PORT OF RYE

#### Rye Boy

Vessels entering Rye Bay from the east (Admiralty Charts Nos 2451, 536, 1991) should follow the coast from Dungeness or Fairlight if approaching from the west, keeping at least two miles off shore (greater than 6 metres) until Rye Fairway Buoy is sighted. (Spherical R.W. Fl ev. 10 secs), position 149 degrees true x 1.8 miles from the harbour entrance. Care should be taken as numerous anchored gill nets are present in the bay usually marked at either end by dan buoys. Minimum depth of water over these nets not usually less than 2 metres. The Ministry of



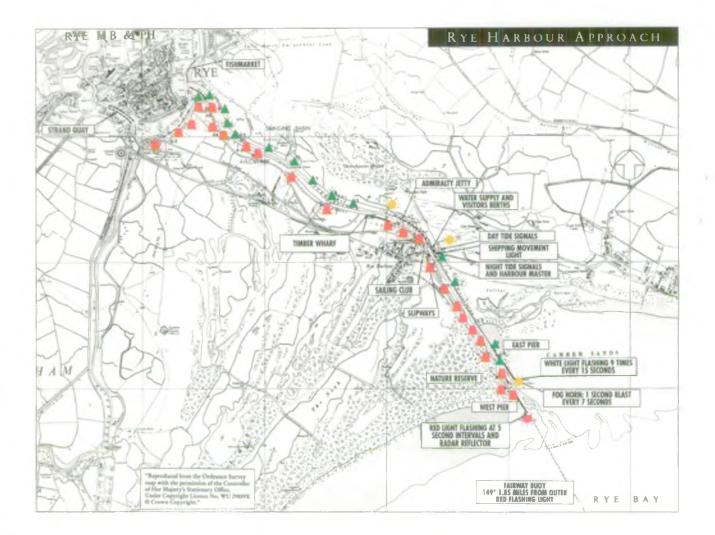
Defence operate a firing range to the east of the harbour extending three miles along the coast with prohibited areas to seaward varying int distance from 1.5<sup>x</sup> miles to 2.5 miles. Firing times are available from the Harbour Masterwith civilian range safety patrol boats on station available to give mariners advice. (VHF ch. 73) Rye Harbour Radio keeps listening watch on VHF channel 14 during the high water period. It is advisable to contact the port control before entering the harbour to obtain information on port commercial movements.


#### Harboar Entraace

The Harbour entrance is 42 metres wide and is recognised by a conspicuous red painted tripod beacon. (FI red ev. 5 secs). 30 metres seaward of the West Groyne: The East Pier (submerges at High water springs) is a further 240 metres inland and is conspicuous by a square, steel tower with green boards to top. (Quick FI: 9 ev. 15 secs). The east pier tower is fitted with high visibility noticeboard floodlit during hours of darkness: East pier marked by four (unlit) starboard hand beacons. There are a strong eddies inside the east pier during flood streams and mariners should be prepared to apply correcting helm (usually to starboard) when passing the east pier.

#### Opter Channel

Inside the piers the channel narrows to 30 metres







National Rivers Authority Southern Region